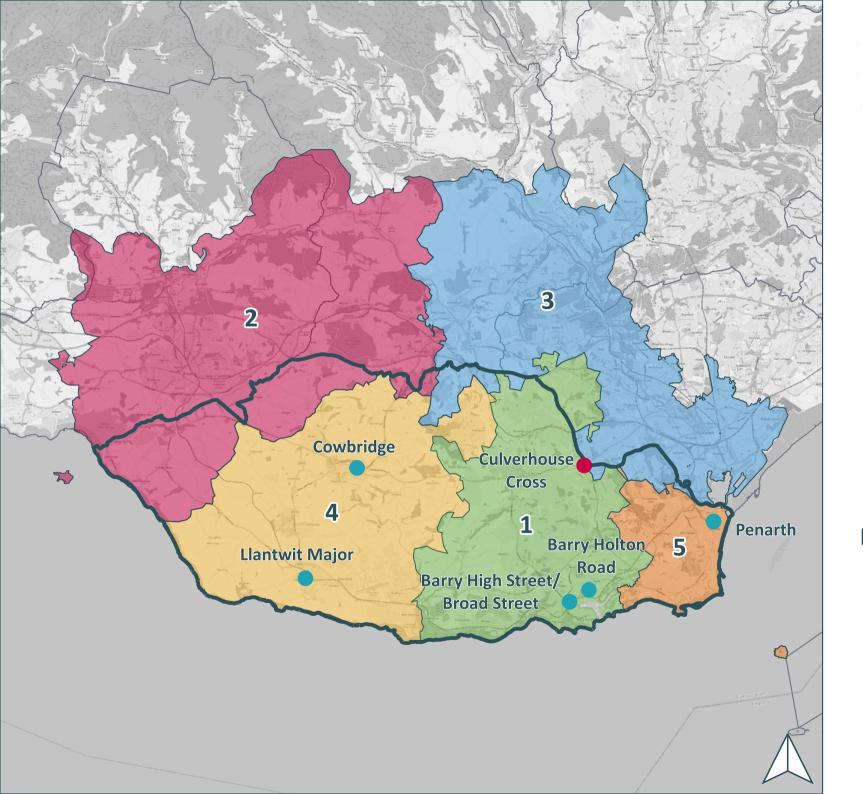
APPENDIX A – STUDY AREA PLAN

WWW.NEXUSPLANNING.CO.UK 91





Study Area

- Centres
- Out of centre
- ☐ Vale of Glamorgan

Zones

- Zone 1 Barry
- Zone 2 Bridgend Fringe
- Zone 3 Cardiff Fringe
- Zone 4 Llantwit Major
 - and Cowbridge
- Zone 5 Penarth

APPENDIX B – HOUSEHOLD SURVEY RESULTS

WWW.NEXUSPLANNING.CO.UK



NEMS market research
22 Manor Way
Belasis Hall Technology Park
Billingham
TS23 4HN
Tel 01642 37 33 55
www.nemsmr.co.uk

Vale of Glamorgan Household Survey for Nexus Planning

February 2022

Job Ref: 020A23

This market research and the design of material used to obtain this survey information have been originated by and belong to NEMS market research and may not be used or reproduced in whole or part without the company's written consent, or that of the Client.

Table of Contents

Introduction:	
Research Background & Objectives	

Research Methodology 3
Sampling 3

3

Weightings 6

Statistical Accuracy 7
Data Tables 8

Appendices:

Data Tabulations -

By Zone Filtered Nulls & SFT (Weighted) 10 - 142

By Q23 (Weighted) 144 - 147

Sample Questionnaire

Food Expenditure Tables

Introduction

1.1 Research Background & Objectives

To conduct a survey amongst residents in and around the Vale of Glamorgan Council area to assess shopping habits for main food and grocery, top-up food, non-food shopping and leisure activities.

1.2 Research Methodology

A total of 502 interviews were conducted between Wednesday 8th and Thursday 23rd February 2023. Interviews were conducted using NEMS in-house CATI (Computer Assisted Telephone Interviewing) Unit. Respondents were contacted during the day and in the evening. All respondents were the main shopper in the household, determined using a preliminary filter question.

1.3 Sampling

1.3.1 Survey Area

The survey area was segmented into five zones defined by postcode sector. The zone details were:

Zone	Postcode Sectors	Number of Interviews
1	CF5 6, CF62 3, CF62 5, CF62 6, CF62 7, CF62 8, CF62 9, CF63 1, CF63 2, CF63 3, CF63 4	97
2	CF31 1, CF31 2, CF31 3, CF31 4, CF31 5, CF32 0, CF32 9, CF35 5, CF35 6, CF39 8, CF72 9	103
3	CF5 1, CF5 2, CF5 3, CF5 4, CF10 1, CF10 2, CF10 3, CF10 4, CF10 5, CF11 0, CF11 6, CF11 7, CF11 9, CF14 1, CF14 2, CF14 7, CF15 7, CF15 8, CF15 9, CF23 5, CF24 0, CF24 1, CF24 2, CF24 3, CF24 4, CF24 5, CF37 1, CF37 5, CF38 1, CF38 2, CF72 8, CF83 2, CF5 5, CF11 8	100
4	CF61 1, CF61 2, CF62 4, CF71 7	101
5	CF64 1, CF64 2, CF64 3, CF64 4, CF64 5	101
Total		502

1.3.2 Telephone Numbers

The landline numbers are generated through a process known as Random Digit Dialling (RDD), whereby we start with known 'seed' numbers and then generate all possible number combinations around these. Known business numbers are removed and the remaining numbers are randomly sorted to give each number the same and equal chance of being selected.

The benefit of using RDD numbers (as opposed to those generated from pre-existing lists such as telephone directories and Electoral Register entries) is that ex-directory numbers are also included in the survey sample. In practice, this means that the sample provided is in no way preselected, and that consumers who had opted-out of providing their telephone contact details to directory operators had the opportunity to take part in the research, thereby removing potential bias in the sample.

Mobile numbers were also included in the survey sample to further increase the inclusivity of the survey, given the increase in the number of mobile-only households amongst certain demographic groups (especially younger people and lower income households). These numbers are generated from a variety of commercial sources, where permission has been given to use such contact information for research and marketing purposes.

We don't screen against the TPS (Telephone Preference Service) database, again because the demographic profile of TPS registered numbers is slightly different to the rest of the population. In addition, there is no legal requirement to screen against TPS registered numbers; market research is not classified as unsolicited sales and marketing.

1.3.3 Time of Interviewing

Approximately two-thirds of all calls are made outside normal working hours.

1.3.4 Sample Profile

It should be noted that as per the survey's requirements, the profile of respondents is that of the main shopper / person responsible for most of the food shopping in the household. As such it will always differ from the demographic profile of all adults within the survey area. With any survey among the main shopper / person responsible for most of the food shopping in the household the profile is typically biased more towards females and older people. The age of the main shopper / person responsible for most of the food shopping in the household is becoming older due to the financial constraints on young people setting up home.

A number of measures are put in place to ensure the sample is representative of the profile of the person responsible for most of the food / shopping in the household.

First of all, interviewing is normally spread over a relatively long period of time, certainly longer than the theoretical minimum time it would take. This allows us time to call back people who weren't in when we made the first phone call. If we only interview people who are at home the first time we call, we over-represent people who stay at home the most; these people tend to be older / less economically active.

We also control the age profile of respondents; this is a two-stage process. First of all, we look at the age profile of the survey area according to the latest Census figures. Using a by-product from additional data we collect from a weekly telephone survey of a representative sample of all adults across the country we know the age profile of the main shopper in any given area. This information is from data based on in excess of 100,000 interviews and is regularly updated and is therefore probably the most accurate and up to date information of its kind.

Stratified random sampling helps ensure that the sample is as representative as possible. While the system dials the next randomly selected number for interviewers, all calls are made by interviewers; no automated call handling systems are used.

1.3.5 Monitoring of Calls

At least 5% of telephone interviews are randomly and remotely monitored by Team Leaders to ensure the interviewing is conducted to the requisite standard. Both the dialogue and on-screen entries are monitored and evaluated. Interviewers are offered re-training should these standards not be met.

1.4 Weightings

To correct the small differences between the sample profile and population profile, the data was weighted. The population is of the main shopper in the household. Weightings have been applied to age bands based on an estimated age profile of main shoppers (see section 1.3.3 for details). The weighted totals differ occasionally from the adjusted population due to rounding error. Details of the age weightings are given in the table below:

Age	Main Shopper Profile (%)	Interviews Achieved	Age Weightings
18-34	25.6%	55	2.3333
35-44	18.9%	39	2.4306
45-54	17.4%	56	1.5522
55-64	16.7%	110	0.7693
65+	21.4%	242	0.4425
Total		502	

Further weightings were then applied to the zone date, to adjust zone samples to be representative by population. Details of those weightings are given in the table below:

Zone	Population *	Interviews Achieved	Interviews Achieved (Weighted by Age)	Zone Weightings
1	63,150	97	61	0.6512
2	106,873	103	104	1.0659
3	286,844	100	278	2.8962
4	24,165	101	23	0.1983
5	36,574	101	35	0.3678
Total	517,606	502	502	

^{*} Source: 2011 Census

1.5 Statistical Accuracy

As with any data collection where a sample is being drawn to represent a population, there is potentially a difference between the response from the sample and the true situation in the population as a whole. Many steps have been taken to help minimise this difference (e.g. random sample selection, questionnaire construction etc) but there is always potentially a difference between the sample and population – this is known as the standard error.

The standard error can be estimated using statistical calculations based on the sample size, the population size and the level of response measured (as you would expect you can potentially get a larger error in a 50% response than say a 10% response simply because of the magnitude of the numbers).

To help understand the significance of this error, it is normally expressed as a confidence interval for the results. Clearly to have 100% accuracy of the results would require you to sample the entire population. The usual confidence interval used is 95% - this means that you can be confident that in 19 out of 20 instances the actual population behaviour will be within the confidence interval range.

For example, if 50% of a sample of 500 answers "Yes" to a question, we can be 95% sure that between 45.6% and 54.4% of the population holds the same opinion (i.e. +/- 4.4%). The following is a guide showing confidence intervals attached to various sample sizes from the study:

%ge Response	95% confidence interval
10%	±2.6%
20%	±3.5%
30%	±4.0%
40%	±4.3%
50%	±4.4%

1.6 Data Tables

Tables are presented in question order with the question number analysed shown at the top of the table. Those questions where the respondent is prompted with a list of possible answers are indicated in the question text with a suffix of [PR].

The sample size for each question and corresponding column criteria is shown at the base of each table. A description of the criteria determining to whom the question applies is shown in italics directly below the question text; if there is no such text evident then the question base is the full study sample. If the tabulated data is weighted (indicated in the header of the tabulations), in addition to the sample base, the weighted base is also shown at the bottom of each table.

Unless indicated otherwise in the footer of the tabulations, all percentages are calculated down the column. Arithmetic rounding to whole numbers may mean that columns of percentages do not sum to exactly 100%. Zero per cent denotes a percentage of less than 0.05%.

Percentages are calculated on the number of respondents and not the number of responses. This means that where more than one answer can be given to a question the sum of percentages may exceed 100%. All such multi-response questions are indicated in the tabulated by a suffix of [MR] on the question text.

Where appropriate to the question, means are shown at the bottom of response tables. These are calculated in one of two ways: if the data is captured to a coded response a weighted mean is calculated and the code weightings are shown as a prefix above the question text; if actual specific values were captured from respondents these individual numbers are used to calculate the mean.

Appendix 1:

Data Tabulations
By Zone Filtered Nulls & SFT
(Weighted)

Vale of Glamorgan Household Survey for Nexus Planning

Page 10 February 2023

Zone 3 Total Zone 1 Zone 2 Zone 4 Zone 5

We now have a few questions about where you go Food shopping. In answering these questions the location may be a store, a town, a specific road or area, or it could be the internet.

Q01 Where did you last undertake your main food and grocery shopping?

Excl. Nulls & SFT

Exci. Natis & SI I												
Zone 1 Aldi, Brooklands Retail	1.3%	6	5.5%	3	0.0%	0	0.9%	2	4.4%	1	0.0%	0
Park, Culverhouse Cross, Cardiff, CF5 6XW	2.50/	16	25 10/	1.4	0.00/	0	0.00/	0	6 70/	1	1 00/	1
Asda, Ffordd Y Mileniwm, Barry, CF62 5AT	3.5%	16	25.1%	14	0.0%	0	0.0%	0	6.7%	1	1.9%	1
B&M, Port Road, Culverhouse Cross, Cardiff, CF5 6XW	0.0%	0	0.0%	0	0.0%	0	0.0%	0	0.0%	0	0.0%	0
B&M, Waterfront Retail Park, Barry, CF63 4BA	0.1%	0	0.5%	0	0.0%	0	0.0%	0	0.0%	0	0.0%	0
Co-Op Food, Colcot Road, Barry, CF62 8HJ	0.0%	0	0.0%	0	0.0%	0	0.0%	0	0.0%	0	0.0%	0
Co-Op Food, Pontypridd Road, Barry, CF62 7LT	0.0%	0	0.0%	0	0.0%	0	0.0%	0	0.0%	0	0.0%	0
Home Bargains, Palmerston Road, Barry, CF63 2PE	0.3%	2	2.7%	2	0.0%	0	0.0%	0	0.0%	0	0.0%	0
Home Bargains, Thompson Street, Barry, CF63 4JN	0.0%	0	0.0%	0	0.0%	0	0.0%	0	0.0%	0	0.0%	0
Iceland, Holton Road, Barry, CF63 4HP	0.1%	1	0.9%	1	0.0%	0	0.0%	0	0.0%	0	0.0%	0
Iceland, Palmerston Road, Barry, CF63 2PE	0.1%	0	0.5%	0	0.0%	0	0.0%	0	0.0%	0	0.0%	0
Jacquie's Fruit & Vegetables, High Street, Barry, CF62 7EA	0.0%	0	0.0%	0	0.0%	0	0.0%	0	0.0%	0	0.0%	0
Lidl, Cennin Pedr, Barry, CF63 1BP	2.1%	10	13.7%	8	0.0%	0	0.0%	0	2.4%	0	4.2%	1
Local shops, Barry Road, Barry, CF62 9BG	0.0%	0	0.0%	0	0.0%	0	0.0%	0	0.0%	0	0.0%	0
Local shops, Barry Town Centre, CF62 7DX	0.0%	0	0.0%	0	0.0%	0	0.0%	0	0.0%	0	0.0%	0
Local shops, Daniel Street, Barry, CF63 1QW	0.0%	0	0.0%	0	0.0%	0	0.0%	0	0.0%	0	0.0%	0
Marks and Spencer (M&S), Copthorne Way,	1.1%	5	0.9%	1	0.0%	0	0.0%	0	1.2%	0	13.4%	4
Culverhouse Cross, Cardiff, CF5 6YZ												
Morrisons Superstore, Penny Way, Barry, CF63 4BA	3.6%	16	23.1%	13	0.0%	0	0.0%	0	5.2%	1	7.2%	2
One Stop, Broad Street, Barry, CF62 7AJ	0.0%	0	0.0%	0	0.0%	0	0.0%	0	0.0%	0	0.0%	0
One Stop, Winston Road, Barry, CF62 9SU	0.0%	0	0.0%	0	0.0%	0	0.0%	0	0.0%	0	0.0%	0
Premier Stores, Fontygary Road, Rhoose, Barry, CF62 3DR	0.0%	0	0.0%	0	0.0%	0	0.0%	0	0.0%	0	0.0%	0
Sainsbury's Local, Park Crescent, Barry, CF62	0.0%	0	0.0%	0	0.0%	0	0.0%	0	0.0%	0	0.0%	0
6HE Spar, Fontygary Road,	0.0%	0	0.0%	0	0.0%	0	0.0%	0	0.0%	0	0.0%	0
Rhoose, Barry, CF62 3DS Tesco Express, Barry Road, Cadoxton, Barry, CF63	0.1%	0	0.0%	0	0.0%	0	0.0%	0	1.2%	0	0.0%	0
1BA Tesco Express, Fontygary Road, Rhoose, Barry,	0.0%	0	0.0%	0	0.0%	0	0.0%	0	0.0%	0	0.0%	0
CF62 3DT Tesco Express, Holton Road, Barry, CF63 4SU	0.0%	0	0.0%	0	0.0%	0	0.0%	0	0.0%	0	0.0%	0
Tesco Extra, Culverhouse Cross, Cardiff, CF5 6XQ	4.7%	22	7.2%	4	0.0%	0	5.6%	14	2.5%	0	7.7%	3
Tesco Superstore, Stirling Road, Colcot, Barry, CF62 8NX	2.4%	11	16.3%	9	0.0%	0	0.0%	0	2.5%	0	4.3%	1
Vic Hopkins & Son Family Butchers, High Street, Barry, CF62 7DY	0.0%	0	0.0%	0	0.0%	0	0.0%	0	0.0%	0	0.0%	0
Zone 2												

Weighted:	for Nexus Planning												Februar
	Total		Zone 1		Zone 2		Zone 3		Zone 4		Zone 5		
Aldi, Brackla Street,	0.5%	2	0.0%	0	2.3%	2	0.0%	0	0.0%	0	0.0%	0	
Bridgend, CF31 1BZ Asda, Coychurch Road,	3.5%	16	0.0%	0	15.7%	15	0.0%	0	8.0%	2	0.0%	0	
Bridgend, CF31 3AG B&M, York Place, Retail Development, Bridgend,	0.0%	0	0.0%	0	0.0%	0	0.0%	0	0.0%	0	0.0%	0	
CF31 3XX Co-Op Food, Bridgend Road, Bryncae, Llanharan, Pontyclun, CF72 9RP	0.0%	0	0.0%	0	0.0%	0	0.0%	0	0.0%	0	0.0%	0	
Co-Op Food, Canolfan, Brackla, Bridgend, CF31 2LL	0.1%	0	0.0%	0	0.5%	0	0.0%	0	0.0%	0	0.0%	0	
Co-Op Food, Cowbridge Road, Pontyclun, CF72 9EA	0.0%	0	0.0%	0	0.0%	0	0.0%	0	0.0%	0	0.0%	0	
Co-Op Food, Penrhiwfer Road, Tonyrefail, Porth, CF39 8EY	0.0%	0	0.0%	0	0.0%	0	0.0%	0	0.0%	0	0.0%	0	
Co-Op Food, Penybont Road, Pencoed, Bridgend, CF35 5NP	0.1%	0	0.0%	0	0.5%	0	0.0%	0	0.0%	0	0.0%	0	
Farmfoods, Pentre Felin Retail Park, Tondu, CF32 9GP	0.0%	0	0.0%	0	0.0%	0	0.0%	0	0.0%	0	0.0%	0	
Greggs, The Triangle Shopping Centre, Bridgend, CF31 2LL	0.0%	0	0.0%	0	0.0%	0	0.0%	0	0.0%	0	0.0%	0	
Home Bargains, Bridgend Retail Park, Retail Park, Bypass Road, Picton Close, Bridgend, CF31 3XX	0.1%	1	0.0%	0	0.5%	0	0.0%	0	0.4%	0	0.0%	0	
Home Bargains, Market Street, Bridgend, CF31 1LL	0.0%	0	0.0%	0	0.0%	0	0.0%	0	0.0%	0	0.0%	0	
Home Bargains, Pentre Felin Retail Park, Maesteg Road, Bridgend, CF32 9GP	0.0%	0	0.0%	0	0.0%	0	0.0%	0	0.0%	0	0.0%	0	
Iceland, Brackla Street Centre, Bridgend, CF31 1DD	0.0%	0	0.0%	0	0.0%	0	0.0%	0	0.0%	0	0.0%	0	
Lidl, Bridgend Retail Park, Llys Tre Dwr, Bridgend, CF31 3LG	1.0%	5	0.0%	0	3.1%	3	0.0%	0	8.2%	2	0.0%	0	
Lidl, Maesteg Road, Tondu, CF32 9DF	1.4%	6	0.0%	0	6.7%	6	0.0%	0	0.0%	0	0.0%	0	
Local shops, Bridgend Retail Park, Cowbridge Road, Bridgend, CF31 3XX	0.0%	0	0.0%	0	0.0%	0	0.0%	0	0.0%	0	0.0%	0	
Local shops, Bridgend Town Centre, CF31 1BX	0.0%	0	0.0%	0	0.0%	0	0.0%	0	0.0%	0	0.0%	0	
Local shops, Pontyclun Village Centre, CF72 9EB	0.0%	0	0.0%	0	0.0%	0	0.0%	0	0.0%	0	0.0%	0	
Local shops, St Brides Major Village Centre, CF32 0SD	0.0%	0	0.0%	0	0.0%	0	0.0%	0	0.0%	0	0.0%	0	
Morrisons Daily, Canolfan, Brackla, Bridgend, CF31 2LL	0.0%	0	0.0%	0	0.0%	0	0.0%	0	0.0%	0	0.0%	0	
Morrisons Daily, Southall Street, Brynna, Pontyclun, CF72 9QH	0.0%	0	0.0%	0	0.0%	0	0.0%	0	0.0%	0	0.0%	0	
Premier Stores, Heol Ty Llwyd, Tonyrefail, Porth, CF39 8YU	0.0%	0	0.0%	0	0.0%	0	0.0%	0	0.0%	0	0.0%	0	
Sainsbury's Superstore, The Derwen, Bridgend, CF32 9ST	2.0%	9	0.0%	0	8.3%	8	0.0%	0	2.5%	0	2.6%	1	
Spar, Brackla Way, Brackla, Bridgend, CF31 2JS	0.0%	0	0.0%	0	0.0%	0	0.0%	0	0.0%	0	0.0%	0	
Spar, Ewenny Road, Bridgend, CF31 3HP	0.0%	0	0.0%	0	0.0%	0	0.0%	0	0.0%	0	0.0%	0	
Spar, High Street,	0.0%	0	0.0%	0	0.0%	0	0.0%	0	0.0%	0	0.0%	0	

Weighted:	for Nexus Planning											
	Total	Total Zone 1 Zone				2	Zone	3	Zone 4	Zone 5		
Tonyrefail, Porth, CF39 8PL												
Spar, Llangewydd Road, Bridgend, CF31 4JR	0.0%	0	0.0%	0	0.0%	0	0.0%	0	0.0%	0	0.0%	0
Spar, Quarella Road, Bridgend, CF31 1JS	0.0%	0	0.0%	0	0.0%	0	0.0%	0	0.0%	0	0.0%	0
T & H Butchers, Dunraven Place, Bridgend, CF31 1JB	0.0%	0	0.0%	0	0.0%	0	0.0%	0	0.0%	0	0.0%	0
Fesco Express, Cowbridge Road, Pontyclun, CF72 9EE	0.4%	2	0.0%	0	1.9%	2	0.0%	0	0.0%	0	0.0%	0
Tesco Express, District Centre Broadlands, Gentle Way, Bridgend, CF31 5EJ	0.0%	0	0.0%	0	0.0%	0	0.0%	0	0.0%	0	0.0%	0
Tesco Express, Coychurch Road, Pencoed, Bridgend, CF35 5NG	0.6%	3	0.0%	0	2.7%	2	0.0%	0	0.4%	0	0.0%	0
Tesco Extra, Cowbridge Road, Bridgend, CF31 3SQ	3.3%	15	0.0%	0	14.8%	14	0.0%	0	5.8%	1	0.0%	0
Tesco Superstore, Brewery Lane, Bridgend, CF31 4AP	1.4%	7	0.0%	0	6.4%	6	0.0%	0	2.9%	1	0.0%	0
The Corner Shop, The Square, Llanharan, Pontyclun, CF72 9NR	0.0%	0	0.0%	0	0.0%	0	0.0%	0	0.0%	0	0.0%	0
The Farm Pantry, Bridgend Road, Aberkenfig, CF32 9BA	0.0%	0	0.0%	0	0.0%	0	0.0%	0	0.0%	0	0.0%	0
Zone 3 Aldi, City Link Retail Park,	0.0%	0	0.0%	0	0.0%	0	0.0%	0	0.0%	0	0.0%	0
Cardiff, CF24 1PQ Aldi, Ferry Road, Cardiff,	2.0%	9	0.0%	0	0.0%	0	2.6%	7	0.0%	0	7.4%	2
CF11 0JR Aldi, Glamorgan Vale Retail Park, Talbot Green,	1.3%	6	0.0%	0	2.3%	2	1.5%	4	0.0%	0	0.0%	0
Pontyclun, CF72 8RP Aldi, Midway Retail Park,	3.3%	15	0.0%	0	0.0%	0	5.9%	15	0.0%	0	0.0%	0
Pontypridd, CF37 5BL Asda, Capital Retail Park, Leckwith Road, Cardiff,	0.6%	3	0.0%	0	0.0%	0	1.0%	3	0.0%	0	0.0%	0
CF11 8AZ Asda, Cardiff Bay Retail Park, Ferry Road, Cardiff,	2.1%	10	0.0%	0	0.0%	0	3.1%	8	0.0%	0	5.3%	2
CF11 0JR Asda, Glamorgan Vale Retail Park, Llantrisant, CF72	0.4%	2	0.0%	0	0.5%	0	0.5%	1	0.0%	0	0.0%	0
8RP Asda, Longwood Drive, Coryton Roundabout, Cardiff, CF14 7EW	6.0%	28	0.0%	0	0.0%	0	10.7%	28	0.0%	0	0.0%	0
B&M, Capital Retail Park, Cardiff, CF11 8AZ	0.0%	0	0.0%	0	0.0%	0	0.0%	0	0.0%	0	0.0%	0
B&M, Cardiff Bay Retail Park, Ferry Road, Cardiff, CF11 0JR	0.0%	0	0.0%	0	0.0%	0	0.0%	0	0.0%	0	0.0%	0
Co-Op Food, Cardiff Road, Taff's Well, CF15 7RF	0.0%	0	0.0%	0	0.0%	0	0.0%	0	0.0%	0	0.0%	0
Co-Op Food, Southgate Avenue, Llantrisant, CF72 8DQ	0.0%	0	0.0%	0	0.0%	0	0.0%	0	0.0%	0	0.0%	0
Co-Op Food, Station Road, Llandaff North, Cardiff, CF14 2FF	0.0%	0	0.0%	0	0.0%	0	0.0%	0	0.0%	0	0.0%	0
Co-Op Food, Station Road, Radyr, Cardiff, CF15 8AA	0.0%	0	0.0%	0	0.0%	0	0.0%	0	0.0%	0	0.0%	0
Co-Op Food, The Precinct, Church Village, CF38 1SB	0.0%	0	0.0%	0	0.0%	0	0.0%	0	0.0%	0	0.0%	0
Co-Op Food, Tyndall Street, Cardiff, CF10 4BQ	0.3%	1	0.0%	0	0.0%	0	0.5%	1	0.0%	0	0.0%	0
Costco, Capital Retail Park, Leckwith Road, Cardiff, CF11 8EG	1.9%	9	0.0%	0	0.0%	0	3.2%	8	0.0%	0	1.7%	1

Weighted:	for Nexus Planning												
	Total		Zone 1		Zone 2		Zone 3	3	Zone 4		Zone 5		
Farmfoods, Midway Retail Park, Pontypridd, CF37 5BL	0.0%	0	0.0%	0	0.0%	0	0.0%	0	0.0%	0	0.0%	0	
Home Bargains, Cardiff Bay Retail Park, Ferry Road,	0.0%	0	0.0%	0	0.0%	0	0.0%	0	0.0%	0	0.0%	0	
Cardiff, CF11 0JR Home Bargains, Cowbridge Road East, Canton, Cardiff, CF11 9AH (Near Boots and Greggs)	0.0%	0	0.0%	0	0.0%	0	0.0%	0	0.0%	0	0.0%	0	
Iceland, Cardiff Bay Retail Park, Ferry Road, Cardiff, CF11 0JR	0.0%	0	0.0%	0	0.0%	0	0.0%	0	0.0%	0	0.0%	0	
Iceland, Midway Retail Park, Pontypridd, CF37 5BL	0.0%	0	0.0%	0	0.0%	0	0.0%	0	0.0%	0	0.0%	0	
Cowbridge Road East, Pontcanna, Cardiff, CF11 9ND	0.0%	0	0.0%	0	0.0%	0	0.0%	0	0.0%	0	0.0%	0	
Lidl, Cardiff Bay Retail Park, Ferry Road, Cardiff, CF11 0JR	0.2%	1	0.0%	0	0.0%	0	0.0%	0	0.0%	0	2.7%	1	
Lidl, East Tyndall Street, Cardiff, CF24 5EH	0.5%	2	0.0%	0	0.0%	0	0.9%	2	0.0%	0	0.0%	0	
Lidl, Leckwith Road, Cardiff, CF11 8AZ	1.9%	9	0.0%	0	0.0%	0	3.2%	8	0.0%	0	1.4%	0	
Lidl, Maindy Road, Cardiff,	0.5%	2	0.0%	0	0.0%	0	0.9%	2	0.0%	0	0.0%	0	
CF24 4HQ Lidl, Station Road, Cardiff,	0.0%	0	0.0%	0	0.0%	0	0.0%	0	0.0%	0	0.0%	0	
CF14 2FB Local shops, Cardiff City	0.0%	0	0.0%	0	0.0%	0	0.0%	0	0.0%	0	0.0%	0	
Centre, CF10 1AF Local shops, Midway Retail Park, Pontypridd, CF37	0.0%	0	0.0%	0	0.0%	0	0.0%	0	0.0%	0	0.0%	0	
5BL Londis, Llantrisant Road, Llantwit Fardre, CF38 2HA	0.0%	0	0.0%	0	0.0%	0	0.0%	0	0.0%	0	0.0%	0	
Marks and Spencer (M&S), Queen Street, St Davids Centre, Cardiff, CF10 2XG	0.0%	0	0.0%	0	0.0%	0	0.0%	0	0.0%	0	0.0%	0	
Marks and Spencer (M&S), Talbot Green Shopping Park, Talbot Green, CF72 8RB	0.2%	1	0.0%	0	0.9%	1	0.0%	0	0.0%	0	0.0%	0	
Morrisons Superstore, Cardiff Bay, Cardiff, CF11 0JP	4.7%	22	0.0%	0	0.0%	0	8.1%	21	0.0%	0	2.2%	1	
Sainsbury's Local, Bute Place, Cardiff, CF10 5AB	0.0%	0	0.0%	0	0.0%	0	0.0%	0	0.0%	0	0.0%	0	
Sainsbury's Local, St Mary	0.0%	0	0.0%	0	0.0%	0	0.0%	0	0.0%	0	0.0%	0	
Street, Cardiff, CF10 1DY Sainsbury's Local, Woodville	0.0%	0	0.0%	0	0.0%	0	0.0%	0	0.0%	0	0.0%	0	
Road, Cardiff, CF24 4DZ Sainsbury's Superstore, Queen Street, Cardiff,	0.0%	0	0.0%	0	0.0%	0	0.0%	0	0.0%	0	0.0%	0	
CF10 2BJ Spar, Common Approach, Beddau, Pontypridd, CF38	0.0%	0	0.0%	0	0.0%	0	0.0%	0	0.0%	0	0.0%	0	
2BL Spar, Gabalfa Avenue,	0.0%	0	0.0%	0	0.0%	0	0.0%	0	0.0%	0	0.0%	0	
Cardiff, CF14 2PA Spar, Queen Street, Cardiff,	0.0%	0	0.0%	0	0.0%	0	0.0%	0	0.0%	0	0.0%	0	
CF10 2BU Spar, St Mary Street, Cardiff,	0.0%	0	0.0%	0	0.0%	0	0.0%	0	0.0%	0	0.0%	0	
CF10 1AB Spar, Station Terrace,	0.0%	0	0.0%	0	0.0%	0	0.0%	0	0.0%	0	0.0%	0	
Cardiff, CF10 2FY Fesco Express, Albany	0.0%	0	0.0%	0	0.0%	0	0.0%	0	0.0%	0	0.0%	0	
Road, Cardiff, CF24 3LH Tesco Express, Capitol Shopping Centre, Cardiff, CF10 2HQ	0.0%	0	0.0%	0	0.0%	0	0.0%	0	0.0%	0	0.0%	0	

Weighted:					for	r Ne	xus l	Plar	nning			
	Total		Zone 1		Zone	2	Zone	3	Zone 4		Zone 5	5
Tesco Express, Cardiff Road, Creigiau, Cardiff, CF15 9NL	0.1%	0	0.0%	0	0.5%	0	0.0%	0	0.0%	0	0.0%	0
Tesco Express, Clifton	0.0%	0	0.0%	0	0.0%	0	0.0%	0	0.0%	0	0.0%	0
Street, Cardiff, CF24 1LR Tesco Express, Cowbridge Road East, Cardiff, CF11	0.3%	1	0.0%	0	0.0%	0	0.5%	1	0.0%	0	0.0%	0
9AN Tesco Express, Main Road, Tonteg, Church Village, CF38 1PW	0.0%	0	0.0%	0	0.0%	0	0.0%	0	0.0%	0	0.0%	0
Tesco Express, Mermaid	0.0%	0	0.0%	0	0.0%	0	0.0%	0	0.0%	0	0.0%	0
Quay, Cardiff, CF10 5BZ Tesco Express, Wellfield	0.0%	0	0.0%	0	0.0%	0	0.0%	0	0.0%	0	0.0%	0
Road, Cardiff, CF24 3NZ Tesco Extra, Ffordd Pengam,	0.0%	0	0.0%	0	0.0%	0	0.0%	0	0.0%	0	0.0%	0
Cardiff, CF24 2HP Tesco Extra, Gelli-Hirion Industrial Estate,	4.7%	21	0.0%	0	0.0%	0	8.4%	21	0.0%	0	0.0%	0
Pontypridd, CF37 5SN Tesco Extra, Green Park, Talbot Green, Pontyclun, CF72 8RB	8.0%	37	0.0%	0	14.6%	14	9.0%	23	1.2%	0	0.0%	0
Zone 4 Co-Op Food, Gileston Road, St. Athan, Barry, CF62	0.0%	0	0.0%	0	0.0%	0	0.0%	0	0.0%	0	0.0%	0
4PZ Co-Op Food, The Precinct, Boverton Road, Llantwit Major, CF61 1XA	0.3%	2	0.0%	0	0.0%	0	0.0%	0	8.0%	2	0.0%	0
Farmers Pantry, East Street, Llantwit Major, CF61 1XY	0.0%	0	0.0%	0	0.0%	0	0.0%	0	0.0%	0	0.0%	0
Filco Supermarket, Boverton Road, Llantwit Major, CF61 1XZ	0.2%	1	0.0%	0	0.0%	0	0.0%	0	4.9%	1	0.0%	0
Filco Supermarket, High Street, Cowbridge, CF71 7AG	0.0%	0	0.0%	0	0.0%	0	0.0%	0	0.0%	0	0.0%	0
Lifestyle Express, Rock Road, St Athan, CF62 4PG	0.0%	0	0.0%	0	0.0%	0	0.0%	0	0.0%	0	0.0%	0
Local shops, Cowbridge Town Centre, CF71 7DD	0.1%	0	0.0%	0	0.0%	0	0.0%	0	2.4%	0	0.0%	0
Local shops, Llantwit Major Town Centre, CF61 1XA	0.1%	0	0.0%	0	0.0%	0	0.0%	0	1.2%	0	0.0%	0
Londis, Rectory Road, St	0.0%	0	0.0%	0	0.0%	0	0.0%	0	0.0%	0	0.0%	0
Athan, CF62 4PF Spar, Boverton Road,	0.0%	0	0.0%	0	0.0%	0	0.0%	0	0.0%	0	0.0%	0
Llantwit Major, CF61 1XZ Strawberry Fields, The Old Institute, Cowbridge,	0.0%	0	0.0%	0	0.0%	0	0.0%	0	0.0%	0	0.0%	0
CF71 7DD Tesco Express, High Street,	0.0%	0	0.0%	0	0.0%	0	0.0%	0	0.0%	0	0.0%	0
Cowbridge, CF71 7AG Waitrose, Birds Lane, Cowbridge, CF71 7AG	2.3%	11	2.3%	1	3.3%	3	0.0%	0	28.1%	6	2.6%	1
Zone 5 Brutons The Bakers, Glebe	0.0%	0	0.0%	0	0.0%	0	0.0%	0	0.0%	0	0.0%	0
Street, Penarth, CF64 1ED Co-Op Food, Windsor Road, Penarth, CF64 1JH	0.0%	0	0.0%	0	0.0%	0	0.0%	0	0.0%	0	0.0%	0
Farmers Pantry, Glebe Street, Penarth, CF64 1EB	0.0%	0	0.0%	0	0.0%	0	0.0%	0	0.0%	0	0.0%	0
Lifestyle Express, Glyndwr Road, Penarth, CF64 3ND	0.0%	0	0.0%	0	0.0%	0	0.0%	0	0.0%	0	0.0%	0
Local shops, Cornerswell Road Local Centre,	0.0%	0	0.0%	0	0.0%	0	0.0%	0	0.0%	0	0.0%	0
Penarth, CF64 2UZ Local shops, Dinas Powys	0.0%	0	0.0%	0	0.0%	0	0.0%	0	0.0%	0	0.0%	0
Town Centre, CF64 4AA Local shops, Penarth Town Centre, CF64 1JA	0.0%	0	0.0%	0	0.0%	0	0.0%	0	0.0%	0	0.0%	0
Local shops, Sully Village Centre, CF64 5TG	0.0%	0	0.0%	0	0.0%	0	0.0%	0	0.0%	0	0.0%	0

Weighted:	for Nexus Planning											
	Total		Zone 1		Zone 2		Zone 3		Zone 4		Zone 5	
Nisa Local, Cardiff Road,	0.0%	0	0.0%	0	0.0%	0	0.0%	0	0.0%	0	0.0%	0
Dinas Powys, CF64 4JS One Stop, Cornerswell Road,	0.0%	0	0.0%	0	0.0%	0	0.0%	0	0.0%	0	0.0%	0
Penarth, CF64 2UW One Stop, South Road, Sully, CF64 5SL	0.0%	0	0.0%	0	0.0%	0	0.0%	0	0.0%	0	0.0%	0
Premier Stores, Purcell Road, Penarth, CF64 3QN	0.0%	0	0.0%	0	0.0%	0	0.0%	0	0.0%	0	0.5%	0
Sainsbury's Local, Windsor Road, Penarth, CF64 1JH	0.0%	0	0.0%	0	0.0%	0	0.0%	0	0.0%	0	0.0%	0
Spar, Brockhill Way, Brockhill Rise, Penarth, CF64 5QD	0.0%	0	0.0%	0	0.0%	0	0.0%	0	0.0%	0	0.0%	0
Spar, Petrol Station, Cardiff Road, Dinas Powys, CF64 4JX	0.0%	0	0.0%	0	0.0%	0	0.0%	0	0.0%	0	0.0%	0
Spar, Stanwell Road, Penarth, CF64 3LR	0.0%	0	0.0%	0	0.0%	0	0.0%	0	0.0%	0	0.0%	0
Tesco Express, Castle Drive, Dinas Powys, CF64 4NR	0.2%	1	0.0%	0	0.0%	0	0.0%	0	0.0%	0	3.5%	1
Tesco Express, Herbert Terrace, Penarth, CF64 2AH	0.2%	1	0.0%	0	0.0%	0	0.0%	0	0.0%	0	3.1%	1
Tesco Superstore, Terra Nova Way, Penarth, CF64 1SA	2.3%	11	0.0%	0	0.0%	0	0.5%	1	0.0%	0	28.3%	9
Thompsons, Glebe Street, Penarth, CF64 1ED	0.0%	0	0.0%	0	0.0%	0	0.0%	0	0.0%	0	0.0%	0
Windsor Fruit Stores, Windsor Road, Penarth, CF64 1JA	0.0%	0	0.0%	0	0.0%	0	0.0%	0	0.0%	0	0.0%	0
Outside Survey Area Aldi, Batchelor Road, Gabalfa, Cardiff, CF14 3AX	0.0%	0	0.0%	0	0.0%	0	0.0%	0	0.0%	0	0.0%	0
Aldi, Caerphilly Road, Cardiff, CF14 4QF	1.7%	8	0.0%	0	0.0%	0	3.1%	8	0.0%	0	0.0%	0
Aldi, Cymmer Road, Porth, CF39 9BQ	0.7%	3	0.0%	0	3.5%	3	0.0%	0	0.0%	0	0.0%	0
Aldi, Dartington Drive, Pontprennau, Cardiff,	0.0%	0	0.0%	0	0.0%	0	0.0%	0	0.0%	0	0.0%	0
CF23 8SQ Aldi, Gallagher Retail Park, Caerphilly, CF83 3GX	0.3%	1	0.0%	0	0.0%	0	0.5%	1	0.0%	0	0.0%	0
Aldi, Treseder Way, Cardiff, CF5 5NU	0.0%	0	0.0%	0	0.0%	0	0.0%	0	0.0%	0	0.0%	0
Asda, Castle Street, Maesteg, CF34 9UN	0.0%	0	0.0%	0	0.0%	0	0.0%	0	0.0%	0	0.0%	0
Asda, Dering Road, Pontprennau, Cardiff, CF23 8NL	0.5%	2	0.0%	0	0.0%	0	0.9%	2	0.0%	0	0.0%	0
Asda, Pontygwindy Road, Caerphilly, CF83 3SX	1.7%	8	0.0%	0	0.9%	1	2.7%	7	0.0%	0	0.0%	0
Asda, Pyle Industrial Estate, Pyle, Bridgend, CF33 6BU	0.8%	4	0.0%	0	4.1%	4	0.0%	0	0.0%	0	0.0%	0
Asda, Riverside Retail Park, Aberdare, CF44 0AH	0.0%	0	0.0%	0	0.0%	0	0.0%	0	0.0%	0	0.0%	0
B&M, John Street, Porthcawl, CF36 3BA	0.0%	0	0.0%	0	0.0%	0	0.0%	0	0.0%	0	0.0%	0
B&M, Western Avenue Retail Park, Cardiff, CF14 3AT	0.0%	0	0.0%	0	0.0%	0	0.0%	0	0.0%	0	0.0%	0
Co-Op Food, Danescourt Way, Llandaff, Cardiff, CF5 2SF	0.0%	0	0.0%	0	0.0%	0	0.0%	0	0.0%	0	0.0%	0
Co-Op Food, Fairwater Green, Cardiff, CF5 3BA	0.3%	1	0.0%	0	0.0%	0	0.5%	1	0.0%	0	0.0%	0
Farmfoods, Cymmer Road, Porth, CF39 9BL	0.0%	0	0.0%	0	0.0%	0	0.0%	0	0.0%	0	0.0%	0
Farmfoods, Pentwyn Road, Cardiff, CF23 7XH	0.0%	0	0.0%	0	0.0%	0	0.0%	0	0.0%	0	0.0%	0
Farmfoods, Treseder Way, Ely, Cardiff, CF5 5NU	1.6%	7	0.9%	1	0.0%	0	2.6%	7	0.0%	0	0.0%	0
Home Bargains, Cowbridge	0.0%	0	0.0%	0	0.0%	0	0.0%	0	0.0%	0	0.0%	0

Weighted:	for Nexus Planning											
	Total		Zone 1		Zone 2		Zone 3	3	Zone 4	1	Zone 5	
Road West, Cardiff, CF5												
5TD (Near Fitspace Gym abnd Domino's Pizza)												
celand, Cowbridge Road East, Canon, Cardiff, CF5 1GW	0.3%	1	0.0%	0	0.0%	0	0.5%	1	0.0%	0	0.0%	0
celand, Dunraven Street, Tonypandy, CF40 1AR	0.5%	2	0.0%	0	2.7%	2	0.0%	0	0.0%	0	0.0%	0
celand, Llynfi Road, Maesteg, CF34 9DS	0.4%	2	0.0%	0	1.8%	2	0.0%	0	0.0%	0	0.0%	0
Lidl, Colchester Avenue, Cardiff, CF23 9AN	0.5%	2	0.0%	0	0.0%	0	0.9%	2	0.0%	0	0.0%	0
Lidl, Cowbridge Road West, Cardiff, CF5 5TD Lidl, Cymmer Road, Porth,	0.0%	0	0.0%	0	0.0%	0	0.0%	0	0.0%	0	0.0%	0
CF39 9BL Local shops, Beechley Drive,	0.4%	0	0.0%	0	0.0%	0	0.0%	0	0.0%	0	0.0%	0
Cardiff, CF5 3SP Local shops, Birchgrove	0.0%	0	0.0%	0	0.0%	0	0.0%	0	0.0%	0	0.0%	0
Local Centre, Cardiff, CF14 4QD												
Local shops, Caerphilly Road, Cardiff, CF14 4QF Local shops, Caerphilly	0.0%	0	0.0%	0	0.0%	0	0.0%	0	0.0%	0	0.0%	0
Town Centre, CF83 1FQ Local shops, Cowbridge	0.3%	1	0.0%	0	0.0%	0	0.5%	1	0.0%	0	0.0%	0
Road, Cardiff, CF5 1XB Local shops, Fairwater Local	0.5%	0	0.0%	0	0.0%	0	0.0%	0	0.0%	0	0.0%	0
Centre, Cardiff, CF5 3JT Local shops, Pontypridd	0.0%	0	0.0%	0	0.0%	0	0.0%	0	0.0%	0	0.0%	0
Town Centre, CF37 2ST Local shops, Swansea City	0.0%	0	0.0%	0	0.0%	0	0.0%	0	0.0%	0	0.0%	0
Centre, SA1 3LP M&S, Ty-Glas Avenue, Llanishen, Cardiff, CF14	2.9%	14	0.0%	0	0.0%	0	5.3%	14	0.0%	0	0.0%	0
5YP Marks and Spencer (M&S), Avenue Retail Park,	0.0%	0	0.0%	0	0.0%	0	0.0%	0	0.0%	0	0.0%	0
Rhymney River Bridge Road, Cardiff, CF23 9AF Morrisons Superstore, Castle Court, Caerphilly, CF83	0.0%	0	0.0%	0	0.0%	0	0.0%	0	0.0%	0	0.0%	0
1XP Morrisons Superstore, Newport Road, Pen-y-lan,	0.0%	0	0.0%	0	0.0%	0	0.0%	0	0.0%	0	0.0%	0
Cardiff, CF23 9UF Morrisons Superstore,	0.6%	3	0.0%	0	0.0%	0	1.0%	3	0.0%	0	0.0%	0
Ty-Glas Road, Llanishen, Cardiff, CF14 5EP Premier Stores, Beechley	0.00/	0	0.0%	0	0.0%	0	0.0%	0	0.0%	0	0.0%	0
Drive, Cardiff, CF5 3SJ Sainsbury's Local, Heol	0.0%	0	0.0%	0	0.0%	0	0.0%	0	0.0%	0	0.0%	0
Llanishen Fach, Cardiff, CF14 6RG	0.070	Ü	0.070	Ü	0.070	Ü	0.070	Ü	0.070	Ü	0.070	O
Sainsbury's Local, Whitchurch Road, Cardiff, CF14 3LZ	0.0%	0	0.0%	0	0.0%	0	0.0%	0	0.0%	0	0.0%	0
Sainsbury's Superstore, Brown Lennox Retail Park, Pontypridd, CF37	2.1%	10	0.0%	0	0.0%	0	3.7%	10	0.0%	0	0.0%	0
4DA Sainsbury's Superstore, Colchester Avenue, Penylan, Cardiff, CF23	0.6%	3	0.0%	0	0.0%	0	1.0%	3	0.0%	0	0.0%	0
9XN Sainsbury's Superstore, District Shopping Centre, Excalibur Drive, Thornhill, Llanishen,	1.5%	7	0.0%	0	0.0%	0	2.6%	7	0.0%	0	0.0%	0
Cardiff, CF14 9BB Spar, Cowbridge Road East,	0.0%	0	0.0%	0	0.0%	0	0.0%	0	0.0%	0	0.0%	0
Cardiff, CF5 1BL Spar, Fairwater Green, Cardiff, CF5 3BA	0.0%	0	0.0%	0	0.0%	0	0.0%	0	0.0%	0	0.0%	0

Vale of Glamorgan Household Survey for Nexus Planning

Page 17 February 2023

Weighted:					10	I IN	exus	Piai		g			Febru	ary 20
	Tot	al	Zone	e 1	Zone	2	Zone	3	Zone	e 4	Zon	e 5		
Spar, High Street Llandaff,	0.0%	0	0.0%	0	0.0%	0	0.0%	0	0.0%	0	0.0%	0		
Cardiff, CF5 2DZ Tesco Express, Cowbridge Road East, Cardiff, CF5	0.0%	0	0.0%	0	0.0%	0	0.0%	0	0.0%	0	0.0%	0		
1JG Tesco Extra, Excelsior Road,	4.1%	19	0.0%	0	0.0%	0	7.3%	19	0.0%	0	0.0%	0		
Cardiff, CF14 3AT Tesco Superstore, Crickhowell Road, St.	0.1%	0	0.5%	0	0.0%	0	0.0%	0	0.0%	0	0.0%	0		
Mellons, Cardiff, CF3 0EF Tesco Superstore, Depot Road, Aberdare, CF44	0.0%	0	0.0%	0	0.0%	0	0.0%	0	0.0%	0	0.0%	0		
8DL Waitrose, Croescadarn Close, Pontprennau,	0.0%	0	0.0%	0	0.0%	0	0.0%	0	0.0%	0	0.0%	0		
Cardiff, CF23 8AN Waitrose, M4 Motorway, Junction 30, Cardiff, CF23 8RA	0.0%	0	0.0%	0	0.0%	0	0.0%	0	0.0%	0	0.0%	0		
Others														
Other	0.0%		0.0%	0	0.0%	0		0	0.0%	0	0.0%	0		
Internet / delivery	0.0%		0.0%	0	0.0%	0		0	0.0%	0	0.0%	0		
(Don't know / can't remember) (Don't do this type of	0.0%		0.0%	0	0.0%	0		0	0.0%	0	0.0%	0		
shopping)														
Weighted base: Sample:		460 453		57 93		94 93		257 90		20 86		33 91		
Private Vehicle (car / van / Motorcycle, scooter or moped; as passenger or driver; or taxi)	88.1%	406	97.6%	55	93.6%	88	83.6%	215	82.3%	16	95.4%	31		
moped; as passenger or driver; or taxi) Bus (including the busway or guided bus), minibus or	5.1%	23	1.4%	1	4.1%	4	6.9%	18	4.9%	1	0.0%	0		
coach		20	1.00/		2.20/	2	0.60/	25	0.10/	2	1.60/			
Walk Train	6.6% 0.0%		1.0% 0.0%	1 0	2.3% 0.0%	2		25 0	8.1% 0.0%	2 0	4.6% 0.0%	2		
Bicycle	0.0%		0.0%	0	0.0%	0		0	2.4%	0	0.0%	0		
Mobility scooter / disability vehicle	0.0%	0	0.0%	0	0.0%	0	0.0%	0	0.0%	0	0.0%	0		
Other (Don't know / varies)	0.0% 0.1%		0.0% 0.0%	0	0.0% 0.0%	0	0.0% 0.0%	0	0.0% 2.4%	0	0.0% 0.0%	$0 \\ 0$		
Weighted base:		460		57		94		257		20		33		
Sample:		453		93		93		90		86		91		
Q03 How long did your l Not asked to those that						N MEI	NTIONE	D AT	Q01) ta	ke?				
1 - 10 minutes	72.5%	334	58.5%	33	72.1%	68	77.2%	199	47.5%	9	75.4%	25		
11 - 20 minutes	25.1%		37.6%	21	25.7%	24		57	26.9%	5	22.0%	7		
21 - 30 minutes	1.6%		2.8%	2	1.4%	1		0	19.6%	4	2.6%			
31 - 40 minutes 41 - 50 minutes	0.1% 0.0%		0.5% 0.0%	0	0.0% 0.0%	0	0.0% 0.0%	0	0.0% 0.0%	0	0.0% 0.0%	0		
51 - 60 minutes	0.0%		0.0%	0	0.0%	0	0.0%	0	0.0%	0	0.0%	0		
61 - 70 minutes	0.0%		0.0%	0	0.0%	0	0.0%	0	0.0%	0	0.0%	0		
71 - 80 minutes	0.0%		0.0%	0	0.0%	0	0.0%	0	0.0%	0	0.0%	0		
81 - 90 minutes	0.0%		0.0%	0	0.0%	0	0.0%	0	0.0%	0	0.0%	0		
Over 90 minutes	0.1%		0.0%	0	0.0%	0	0.0%	0	2.5%	0	0.0%	0		
(Don't know / varies) (Refused)	0.7% 0.0%		0.5% 0.0%	0	0.9% 0.0%	1 0	0.5% 0.0%	1 0	3.6% 0.0%	1 0	0.0% 0.0%	0		
	0.0%		0.0%		0.0%		0.0%		0.0%		0.0%			
Mean:		10.04		10.65		9.26		9.45		19.07		10.61		
Weighted base: Sample:		460 453		57 93		94 93		257 90		20 86		33 91		

Total

Zone 1

Vale of Glamorgan Household Survey for Nexus Planning

Zone 3

Zone 4

Zone 5

Zone 2

	1012	11	Zone	: 1	Zone	2	Zone	: 3	Zone	: 4	Zone	: 5	
													00400
Q04 How much did you	u spend o	n you	r last m	iain to	od and	groce	ry sho	oping a	at (STO	RE MI	ENTION	IED AT	Q01)?
£1 - £5	0.5%	2	1.7%	1	0.0%	0	0.5%	1	0.0%	0	0.0%	0	
£6 - £10	0.3%	2	0.0%	0	0.0%	0	0.5%	1	0.7%	0	0.5%	0	
£11 - £15	0.8%	4	0.5%	0	0.0%	0	1.3%	4	0.7%	0	0.0%	0	
£16 - £20	1.8%	9	0.9%	1	3.6%	4	1.3%	4	3.7%	1	0.5%	0	
£21 - £25	3.5%	17	1.4%	1	2.2%	2	4.6%	13	2.3%	1	2.5%	1	
£26 - £30	2.1%	10	0.9%	1	0.5%	0	3.4%	9	0.4%	0	0.0%	0	
£31 - £35	1.6%	8	2.1%	1	2.0%	2	1.4%	4	0.4%	0	2.4%	1	
£36 - £40	5.0%	25	5.4%	3	6.6%	7	4.4%	12	8.3%	2	2.3%	1	
£41 - £45	1.0%	5	3.0%	2	2.0%	2	0.0%	0	5.4%	1	0.0%	0	
£46 - £50	7.0%	35	8.9%	5	10.9%	11	5.2%	14	5.2%	1	7.0%	2	
£51 - £55	2.4%	12	3.9%	2	1.8%	2	2.5%	7	0.4%	0	1.4%	0	
£56 - £60	8.0%	40	4.3%	3	4.1%	4	11.2%	31	5.2%	1	2.5%	1	
£61 - £65	2.2%	11	3.1%	2	0.0%	0	3.0%	8	2.0%	0	1.3%	0	
£66 - £70	3.6%	18	6.0%	4	5.7%	6	2.1%	6	8.7%	2	1.4%	0	
£71 - £75	4.4%	22	4.2%	3	4.2%	4	4.7%	13	1.0%	0	4.8%	2	
£76 - £80	9.2%	46	17.9%	11	6.1%	6	8.0%	22	10.1%	2	12.0%	4	
£81 - £85	0.7%	4	0.0%	0	1.7%	2	0.0%	0	3.7%	1	2.5%	1	
£86 - £90	3.6%	18	1.6%	1	5.2%	5	3.3%	9	2.4%	1	5.6%	2	
£91 - £95	2.3%	12	1.6%	1	1.6%	2	2.9%	8	0.7%	0	2.5%	1	
£96 - £100	16.0%	80	7.0%	4	10.4%	11	20.8%	58	12.6%	3	12.2%	4	
£101 - £120	4.1%	20	7.3%	4	4.4%	5	2.5%	7	5.4%	1	8.7%	3	
£121 - £140	5.3%	27	3.0%	2	5.3%	6	5.6%	16	3.9%	1	7.9%	3	
£141 - £160	3.8%	19	4.2%	3	4.5%	5	2.9%	8	6.0%	1	6.2%	2	
£161 - £180	0.3%	1	0.8%	1	0.5%	0	0.0%	0	1.3%	0	0.0%	0	
£181 - £200	1.5%	8	5.0%	3	2.4%	2	0.0%	0	1.3%	0	5.4%	2	
£201 - £250	0.5%	2	0.0%	0	0.0%	0	0.5%	1	0.0%	0	3.2%	1	
£250+	0.2%	1	0.0%	0	0.8%	1	0.0%	0	0.0%	0	0.0%	0	
(Don't know)	4.9%	25	4.2%	3	11.8%	12	2.3%	6	4.3%	1	6.7%	2	
(Refused)	3.6%	18	0.9%	1	1.6%	2	5.3%	15	3.7%	1	0.5%	0	
Mean:		80.62		81.74		83.12		77.01		79.76		100.58	
Weighted base:		502		61		104		278		23		35	
Sample:		502		97		103		100		101		101	
Meanscore: [Numl	ber of tim	es pe	r week]										
Q05 How often do you	do your r	nain f	ood she	opping	g at (ST	ORE N	MENTIO	NED A	AT Q01)	?			
7 times a week	0.6%	3	0.0%	0	0.0%	0	0.9%	3	2.0%	0	0.5%	0	
4-6 times a week	0.6%	3	0.0%	0	1.2%	1	0.5%	1	2.7%	1	0.0%	0	
2-3 times a week	8.8%	44	8.1%	5	7.7%	8	9.0%	25	17.0%	4	5.8%	2	
Once a week	64.0%	321	66.2%	41	61.5%	64	64.6%	180	57.4%	13	67.2%	24	
Once a fortnight	16.9%	85	12.8%	8	20.2%	21	16.5%	46	11.7%	3	21.3%	8	
Once a month	5.5%	28	6.8%	4	2.8%	3	6.4%	18	5.1%	1	4.5%	2	
Less than once a month	0.8%	4	2.6%	2	1.6%	2	0.0%	0	2.8%	1	0.0%	0	
Have only used once	0.6%	3	0.5%	0	2.5%	3	0.0%	0	0.7%	0	0.0%	0	
(Don't know / varies)	2.1%	10	2.9%	2	2.4%	2	2.1%	6	0.7%	0	0.8%	0	
Mean:		1.06		0.98		1.01		1.08		1.36		0.98	
Weighted base: Sample:		502 502		61 97		104 103		278 100		23 101		35 101	
•													unto a tarabodo a de la compansión de la
													pping includes 'basket shops' in acks bought from shops.
		-	-						_	_			,
Yes	82.7%		87.2%		81.5%		82.7%		81.9%		78.9%	28	
No	17.3%		12.8%	8	18.5%		17.3%	48	18.1%	4	21.1%	7	
Weighted base:		502		61		104		278		23		35	
Sample:		502		97		103		100		101		101	

							Zone 3				Zone 5	,
Q07 Where did you last		-										
Not asked to those that Zone 1	saia ivo i	u Qoc	AND Exc	і. тин	is & SF I							
Aldi, Brooklands Retail Park, Culverhouse Cross, Cardiff, CF5 6XW	3.6%	14	0.0%	0	0.0%	0	6.3%	14	1.6%	0	0.0%	0
Asda, Ffordd Y Mileniwm, Barry, CF62 5AT	1.7%	7	11.3%	6	0.0%	0	0.0%	0	5.1%	1	0.0%	0
B&M, Port Road, Culverhouse Cross, Cardiff, CF5 6XW	0.0%	0	0.0%	0	0.0%	0	0.0%	0	0.0%	0	0.0%	0
B&M, Waterfront Retail	0.6%	2	2.9%	2	0.0%	0	0.0%	0	0.0%	0	3.1%	1
Park, Barry, CF63 4BA Co-Op Food, Colcot Road,	0.0%	0	0.0%	0	0.0%	0	0.0%	0	0.0%	0	0.0%	0
Barry, CF62 8HJ Co-Op Food, Pontypridd	0.1%	1	1.0%	1	0.0%	0	0.0%	0	0.0%	0	0.0%	0
Road, Barry, CF62 7LT Home Bargains, Palmerston	0.2%	1	1.5%	1	0.0%	0	0.0%	0	0.0%	0	0.0%	0
Road, Barry, CF63 2PE Home Bargains, Thompson	0.2%	1	1.5%	1	0.0%	0	0.0%	0	0.5%	0	0.0%	0
Street, Barry, CF63 4JN Iceland, Holton Road, Barry,	1.5%	6	11.9%	6	0.0%	0	0.0%	0	0.0%	0	0.0%	0
CF63 4HP (celand, Palmerston Road,	0.2%	1	1.1%	1	0.0%	0	0.0%	0	0.0%	0	0.6%	0
Barry, CF63 2PE Jacquie's Fruit & Vegetables, High Street,	0.1%	0	0.6%	0	0.0%	0	0.0%	0	0.0%	0	0.0%	0
Barry, CF62 7EA Lidl, Cennin Pedr, Barry,	1.5%	6	9.2%	5	0.0%	0	0.0%	0	0.0%	0	4.1%	1
CF63 1BP Local shops, Barry Road,	0.1%	0	0.6%	0	0.0%	0	0.0%	0	0.0%	0	0.0%	0
Barry, CF62 9BG Local shops, Barry Town	0.2%	1	1.7%	1	0.0%	0	0.0%	0	0.0%	0	0.0%	0
Centre, CF62 7DX Local shops, Daniel Street,	0.1%	0	0.6%	0	0.0%	0	0.0%	0	0.0%	0	0.0%	0
Barry, CF63 1QW Marks and Spencer (M&S), Copthorne Way, Culverhouse Cross,	1.3%	5	0.6%	0	0.0%	0	1.0%	2	0.5%	0	9.6%	3
Cardiff, CF5 6YZ Morrisons Superstore, Penny Way, Barry, CF63 4BA	1.4%	6	7.8%	4	0.0%	0	0.0%	0	2.4%	0	4.4%	1
One Stop, Broad Street, Barry, CF62 7AJ	0.1%	0	0.6%	0	0.0%	0	0.0%	0	0.0%	0	0.0%	0
One Stop, Winston Road, Barry, CF62 9SU	0.1%	0	0.6%	0	0.0%	0	0.0%	0	0.0%	0	0.0%	0
Premier Stores, Fontygary Road, Rhoose, Barry, CF62 3DR	0.1%	1	1.0%	1	0.0%	0	0.0%	0	0.0%	0	0.0%	0
Sainsbury's Local, Park Crescent, Barry, CF62 6HE	0.8%	3	5.9%	3	0.0%	0	0.0%	0	0.0%	0	0.0%	0
Spar, Fontygary Road, Rhoose, Barry, CF62 3DS	0.1%	1	1.1%	1	0.0%	0	0.0%	0	0.0%	0	0.0%	0
Геsco Express, Barry Road, Cadoxton, Barry, CF63	0.5%	2	3.5%	2	0.0%	0	0.0%	0	0.5%	0	0.0%	0
1BA Tesco Express, Fontygary Road, Rhoose, Barry,	0.7%	3	4.6%	2	0.0%	0	0.0%	0	2.5%	0	0.0%	0
CF62 3DT Fesco Express, Holton Road,	0.2%	1	1.5%	1	0.0%	0	0.0%	0	0.0%	0	0.0%	0
Barry, CF63 4SU Tesco Extra, Culverhouse	2.6%	10	6.9%	4	0.0%	0	2.1%	5	3.2%	1	4.8%	1
Cross, Cardiff, CF5 6XQ Fesco Superstore, Stirling Road, Colcot, Barry, CF62	0.7%	3	5.7%	3	0.0%	0	0.0%	0	0.0%	0	0.0%	0
8NX Vic Hopkins & Son Family Butchers, High Street, Barry, CF62 7DY	0.1%	0	0.6%	0	0.0%	0	0.0%	0	0.0%	0	0.0%	0
Zone 2 Aldi, Brackla Street, Bridgend, CF31 1BZ	1.4%	5	0.0%	0	6.9%	5	0.0%	0	0.0%	0	0.0%	0

Weighted:					for	Ne	exus P	lar	ning			
	Total		Zone 1		Zone 2		Zone 3		Zone 4		Zone 5	
Asda, Coychurch Road,	1.0%	4	0.0%	0	5.0%	4	0.0%	0	0.0%	0	0.0%	0
Bridgend, CF31 3AG B&M, York Place, Retail Development, Bridgend,	0.0%	0	0.0%	0	0.0%	0	0.0%	0	0.0%	0	0.0%	0
CF31 3XX Co-Op Food, Bridgend Road, Bryncae, Llanharan,	0.2%	1	0.0%	0	1.1%	1	0.0%	0	0.0%	0	0.0%	0
Pontyclun, CF72 9RP Co-Op Food, Canolfan, Brackla, Bridgend, CF31	1.0%	4	0.0%	0	5.0%	4	0.0%	0	0.0%	0	0.0%	0
2LL Co-Op Food, Cowbridge Road, Pontyclun, CF72	0.5%	2	0.0%	0	1.1%	1	0.6%	1	0.0%	0	0.0%	0
9EA Co-Op Food, Penrhiwfer Road, Tonyrefail, Porth,	1.0%	4	0.0%	0	5.3%	4	0.0%	0	0.0%	0	0.0%	0
CF39 8EY Co-Op Food, Penybont Road, Pencoed, Bridgend, CF35 5NP	1.0%	4	0.0%	0	5.1%	4	0.0%	0	0.0%	0	0.0%	0
Farmfoods, Pentre Felin Retail Park, Tondu, CF32 9GP	0.1%	0	0.0%	0	0.6%	0	0.0%	0	0.0%	0	0.0%	0
Greggs, The Triangle Shopping Centre, Bridgend, CF31 2LL	0.1%	0	0.0%	0	0.6%	0	0.0%	0	0.0%	0	0.0%	0
Home Bargains, Bridgend Retail Park, Retail Park, Bypass Road, Picton Close, Bridgend, CF31 3XX	0.0%	0	0.0%	0	0.0%	0	0.0%	0	0.0%	0	0.0%	0
Home Bargains, Market Street, Bridgend, CF31 1LL	0.8%	3	0.0%	0	4.2%	3	0.0%	0	0.0%	0	0.0%	0
Home Bargains, Pentre Felin Retail Park, Maesteg Road, Bridgend, CF32 9GP	0.0%	0	0.0%	0	0.0%	0	0.0%	0	0.0%	0	0.0%	0
Iceland, Brackla Street Centre, Bridgend, CF31 1DD	0.0%	0	0.0%	0	0.0%	0	0.0%	0	0.0%	0	0.0%	0
Lidl, Bridgend Retail Park, Llys Tre Dwr, Bridgend, CF31 3LG	1.2%	5	0.0%	0	5.5%	4	0.0%	0	2.5%	0	0.0%	0
Lidl, Maesteg Road, Tondu, CF32 9DF	0.3%	1	0.0%	0	1.7%	1	0.0%	0	0.0%	0	0.0%	0
Local shops, Bridgend Retail Park, Cowbridge Road, Bridgend, CF31 3XX	0.0%	0	0.0%	0	0.0%	0	0.0%	0	0.5%	0	0.0%	0
Local shops, Bridgend Town Centre, CF31 1BX	0.3%	1	0.0%	0	1.7%	1	0.0%	0	0.0%	0	0.0%	0
Local shops, Pontyclun Village Centre, CF72 9EB	0.4%	2	0.0%	0	2.1%	2	0.0%	0	0.0%	0	0.0%	0
Local shops, St Brides Major Village Centre, CF32 0SD	0.2%	1	0.0%	0	1.1%	1	0.0%	0	0.0%	0	0.0%	0
Morrisons Daily, Canolfan, Brackla, Bridgend, CF31 2LL	0.0%	0	0.0%	0	0.0%	0	0.0%	0	0.0%	0	0.0%	0
Morrisons Daily, Southall Street, Brynna, Pontyclun, CF72 9QH	0.0%	0	0.0%	0	0.0%	0	0.0%	0	0.0%	0	0.0%	0
Premier Stores, Heol Ty Llwyd, Tonyrefail, Porth, CF39 8YU	0.4%	2	0.0%	0	2.1%	2	0.0%	0	0.0%	0	0.0%	0
Sainsbury's Superstore, The Derwen, Bridgend, CF32	1.9%	8	0.0%	0	9.6%	8	0.0%	0	0.0%	0	0.0%	0
9ST Spar, Brackla Way, Brackla,	0.1%	0	0.0%	0	0.6%	0	0.0%	0	0.0%	0	0.0%	0
Bridgend, CF31 2JS Spar, Ewenny Road,	0.0%	0	0.0%	0	0.0%	0	0.0%	0	0.0%	0	0.0%	0
Bridgend, CF31 3HP Spar, High Street, Tonyrefail, Porth, CF39 8PL	0.0%	0	0.0%	0	0.0%	0	0.0%	0	0.0%	0	0.0%	0

Weighted:					for	Ne	xus P	lan	ning			
	Total		Zone 1		Zone 2		Zone 3		Zone 4		Zone 5	i
Spar, Llangewydd Road,	0.2%	1	0.0%	0	1.1%	1	0.0%	0	0.0%	0	0.0%	0
Bridgend, CF31 4JR Spar, Quarella Road,	0.6%	2	0.0%	0	3.2%	2	0.0%	0	0.0%	0	0.0%	0
Bridgend, CF31 1JS T & H Butchers, Dunraven Place, Bridgend, CF31	0.1%	0	0.0%	0	0.6%	0	0.0%	0	0.0%	0	0.0%	0
1JB Tesco Express, Cowbridge Road, Pontyclun, CF72 9EE	1.3%	5	0.0%	0	5.0%	4	0.6%	1	0.5%	0	0.0%	0
Tesco Express, District Centre Broadlands, Gentle Way, Bridgend, CF31 5EJ	0.2%	1	0.0%	0	1.1%	1	0.0%	0	0.0%	0	0.0%	0
Tesco Express, Coychurch Road, Pencoed, Bridgend, CF35 5NG	0.6%	2	0.0%	0	3.2%	2	0.0%	0	0.0%	0	0.0%	0
Tesco Extra, Cowbridge Road, Bridgend, CF31 3SQ	0.0%	0	0.0%	0	0.0%	0	0.0%	0	0.8%	0	0.0%	0
Tesco Superstore, Brewery Lane, Bridgend, CF31 4AP	2.0%	8	0.0%	0	10.3%	8	0.0%	0	0.0%	0	0.0%	0
The Corner Shop, The Square, Llanharan, Pontyclun, CF72 9NR	0.1%	0	0.0%	0	0.6%	0	0.0%	0	0.0%	0	0.0%	0
The Farm Pantry, Bridgend Road, Aberkenfig, CF32 9BA	0.2%	1	0.0%	0	1.1%	1	0.0%	0	0.0%	0	0.0%	0
Zone 3	0.004		0.00/		0.004		0.004		0.004		0.00/	
Aldi, City Link Retail Park, Cardiff, CF24 1PQ	0.0%	0	0.0%	0	0.0%	0	0.0%	0	0.0%	0	0.0%	0
Aldi, Ferry Road, Cardiff, CF11 0JR	0.4%	2	3.1%	2	0.0%	0	0.0%	0	0.0%	0	0.6%	0
Aldi, Glamorgan Vale Retail Park, Talbot Green, Pontyclun, CF72 8RP	0.9%	4	0.0%	0	3.2%	2	0.6%	1	0.0%	0	0.0%	0
Aldi, Midway Retail Park, Pontypridd, CF37 5BL	1.8%	7	0.0%	0	0.0%	0	3.1%	7	0.0%	0	0.0%	0
Asda, Capital Retail Park, Leckwith Road, Cardiff, CF11 8AZ	2.1%	8	0.0%	0	0.0%	0	3.7%	8	0.5%	0	0.0%	0
Asda, Cardiff Bay Retail Park, Ferry Road, Cardiff, CF11 0JR	0.1%	0	0.0%	0	0.0%	0	0.0%	0	0.0%	0	1.6%	0
Asda, Glamorgan Vale Retail Park, Llantrisant, CF72 8RP	0.0%	0	0.0%	0	0.0%	0	0.0%	0	0.0%	0	0.0%	0
Asda, Longwood Drive, Coryton Roundabout, Cardiff, CF14 7EW	0.9%	4	0.0%	0	0.0%	0	1.6%	4	0.0%	0	0.0%	0
B&M, Capital Retail Park, Cardiff, CF11 8AZ	0.0%	0	0.0%	0	0.0%	0	0.0%	0	0.0%	0	0.0%	0
B&M, Cardiff Bay Retail Park, Ferry Road, Cardiff, CF11 0JR	0.0%	0	0.0%	0	0.0%	0	0.0%	0	0.0%	0	0.0%	0
Co-Op Food, Cardiff Road, Taff's Well, CF15 7RF	1.8%	7	0.0%	0	0.0%	0	3.1%	7	0.0%	0	0.0%	0
Co-Op Food, Southgate Avenue, Llantrisant, CF72 8DO	0.9%	4	0.0%	0	0.0%	0	1.6%	4	0.0%	0	0.0%	0
Co-Op Food, Station Road, Llandaff North, Cardiff, CF14 2FF	0.6%	3	0.0%	0	0.0%	0	1.1%	3	0.0%	0	0.0%	0
Co-Op Food, Station Road,	1.2%	5	1.0%	1	0.0%	0	2.0%	4	0.0%	0	0.0%	0
Radyr, Cardiff, CF15 8AA Co-Op Food, The Precinct,	2.6%	10	0.0%	0	0.0%	0	4.6%	10	0.0%	0	0.0%	0
Church Village, CF38 1SB Co-Op Food, Tyndall Street,	0.0%	0	0.0%	0	0.0%	0	0.0%	0	0.0%	0	0.0%	0
Cardiff, CF10 4BQ Costco, Capital Retail Park, Leckwith Road, Cardiff,	0.0%	0	0.0%	0	0.0%	0	0.0%	0	0.0%	0	0.0%	0
CF11 8EG Farmfoods, Midway Retail Park, Pontypridd, CF37	0.0%	0	0.0%	0	0.0%	0	0.0%	0	0.0%	0	0.0%	0

Weighted:					for	Ne	xus I	Plan	ning			
	Total		Zone 1		Zone 2	2	Zone 3	3	Zone 4		Zone :	5
5BL												
Home Bargains, Cardiff Bay Retail Park, Ferry Road, Cardiff, CF11 0JR	0.0%	0	0.0%	0	0.0%	0	0.0%	0	0.0%	0	0.0%	0
Home Bargains, Cowbridge Road East, Canton, Cardiff, CF11 9AH (Near Boots and Greggs)	0.0%	0	0.0%	0	0.0%	0	0.0%	0	0.0%	0	0.0%	0
Iceland, Cardiff Bay Retail Park, Ferry Road, Cardiff, CF11 0JR	0.1%	0	0.0%	0	0.0%	0	0.0%	0	0.0%	0	1.0%	0
Iceland, Midway Retail Park, Pontypridd, CF37 5BL	2.1%	8	0.0%	0	0.0%	0	3.7%	8	0.0%	0	0.0%	0
Laura's Fruiterers, Cowbridge Road East, Pontcanna, Cardiff, CF11	0.3%	1	0.0%	0	0.0%	0	0.6%	1	0.0%	0	0.0%	0
Lidl, Cardiff Bay Retail Park, Ferry Road, Cardiff, CF11 0JR	0.2%	1	0.0%	0	0.0%	0	0.0%	0	0.0%	0	2.7%	1
Lidl, East Tyndall Street, Cardiff, CF24 5EH	0.0%	0	0.0%	0	0.0%	0	0.0%	0	0.0%	0	0.0%	0
Lidl, Leckwith Road,	0.0%	0	0.0%	0	0.0%	0	0.0%	0	0.0%	0	0.0%	0
Cardiff, CF11 8AZ Lidl, Maindy Road, Cardiff, CF24 4HQ	0.0%	0	0.0%	0	0.0%	0	0.0%	0	0.0%	0	0.0%	0
Lidl, Station Road, Cardiff, CF14 2FB	1.1%	4	0.0%	0	0.0%	0	2.0%	4	0.0%	0	0.0%	0
Local shops, Cardiff City Centre, CF10 1AF	0.6%	2	0.0%	0	0.0%	0	1.0%	2	0.0%	0	0.0%	0
Local shops, Midway Retail Park, Pontypridd, CF37 5BL	0.3%	1	0.0%	0	0.0%	0	0.6%	1	0.0%	0	0.0%	0
Londis, Llantrisant Road, Llantwit Fardre, CF38 2HA	1.1%	4	0.0%	0	0.0%	0	2.0%	4	0.0%	0	0.0%	0
Marks and Spencer (M&S), Queen Street, St Davids Centre, Cardiff, CF10 2XG	5.1%	21	0.0%	0	0.0%	0	9.1%	21	0.0%	0	0.0%	0
Marks and Spencer (M&S), Talbot Green Shopping Park, Talbot Green, CF72	1.4%	6	0.0%	0	3.2%	2	1.1%	3	2.4%	0	0.0%	0
8RB Morrisons Superstore, Cardiff Bay, Cardiff, CF11 0JP	0.3%	1	0.0%	0	1.1%	1	0.0%	0	0.0%	0	1.0%	0
Sainsbury's Local, Bute	0.0%	0	0.0%	0	0.0%	0	0.0%	0	0.0%	0	0.0%	0
Place, Cardiff, CF10 5AB Sainsbury's Local, St Mary Street, Cardiff, CF10 1DY	0.0%	0	0.0%	0	0.0%	0	0.0%	0	0.0%	0	0.0%	0
Sainsbury's Local, Woodville Road, Cardiff, CF24 4DZ	0.0%	0	0.0%	0	0.0%	0	0.0%	0	0.0%	0	0.0%	0
Sainsbury's Superstore, Queen Street, Cardiff, CF10 2BJ	1.8%	7	0.0%	0	0.0%	0	3.1%	7	0.0%	0	0.0%	0
Spar, Common Approach, Beddau, Pontypridd, CF38 2BL	0.0%	0	0.0%	0	0.0%	0	0.0%	0	0.0%	0	0.0%	0
Spar, Gabalfa Avenue, Cardiff, CF14 2PA	0.0%	0	0.0%	0	0.0%	0	0.0%	0	0.0%	0	0.0%	0
Spar, Queen Street, Cardiff, CF10 2BU	0.0%	0	0.0%	0	0.0%	0	0.0%	0	0.0%	0	0.0%	0
Spar, St Mary Street, Cardiff, CF10 1AB	0.0%	0	0.0%	0	0.0%	0	0.0%	0	0.0%	0	0.0%	0
Spar, Station Terrace, Cardiff, CF10 2FY	0.0%	0	0.0%	0	0.0%	0	0.0%	0	0.0%	0	0.0%	0
Tesco Express, Albany Road, Cardiff, CF24 3LH	0.6%	2	0.0%	0	0.0%	0	1.0%	2	0.0%	0	0.0%	0
Tesco Express, Capitol Shopping Centre, Cardiff, CF10 2HQ	1.7%	7	0.0%	0	0.0%	0	3.0%	7	0.0%	0	0.0%	0
Tesco Express, Cardiff Road, Creigiau, Cardiff, CF15	0.4%	2	1.0%	1	0.0%	0	0.6%	1	0.0%	0	0.0%	0

Weighted:					for	Ne	exus P	laı	nning			
	Total		Zone 1		Zone 2		Zone 3		Zone 4		Zone 5	
9NL												
Tesco Express, Clifton Street, Cardiff, CF24 1LR	0.6%	2	0.0%	0	0.0%	0	1.0%	2	0.0%	0	0.0%	0
Tesco Express, Cowbridge Road East, Cardiff, CF11 9AN	0.3%	1	0.0%	0	0.0%	0	0.6%	1	0.0%	0	0.0%	0
Tesco Express, Main Road, Tonteg, Church Village, CF38 1PW	0.6%	3	0.0%	0	0.0%	0	1.1%	3	0.0%	0	0.0%	0
Tesco Express, Mermaid Quay, Cardiff, CF10 5BZ	0.0%	0	0.0%	0	0.0%	0	0.0%	0	0.0%	0	0.0%	0
Tesco Express, Wellfield Road, Cardiff, CF24 3NZ	0.3%	1	0.0%	0	0.0%	0	0.6%	1	0.0%	0	0.0%	0
Tesco Extra, Ffordd Pengam, Cardiff, CF24 2HP	0.3%	1	0.0%	0	0.0%	0	0.6%	1	0.0%	0	0.0%	0
Tesco Extra, Gelli-Hirion Industrial Estate,	0.3%	1	0.0%	0	0.0%	0	0.6%	1	0.0%	0	0.0%	0
Pontypridd, CF37 5SN Tesco Extra, Green Park, Talbot Green, Pontyclun, CF72 8RB	1.7%	7	0.0%	0	1.2%	1	2.6%	6	0.0%	0	0.0%	0
Zone 4 Co-Op Food, Gileston Road, St. Athan, Barry, CF62	1.3%	5	4.5%	2	0.0%	0	0.0%	0	6.5%	1	6.2%	2
4PZ Co-Op Food, The Precinct, Boverton Road, Llantwit Major, CF61 1XA	1.5%	6	0.0%	0	0.0%	0	1.0%	2	20.7%	4	0.0%	0
Farmers Pantry, East Street, Llantwit Major, CF61	0.1%	0	0.0%	0	0.0%	0	0.0%	0	1.6%	0	0.0%	0
Filco Supermarket, Boverton Road, Llantwit Major, CF61 1XZ	0.3%	1	0.0%	0	0.0%	0	0.0%	0	5.5%	1	0.0%	0
Filco Supermarket, High Street, Cowbridge, CF71 7AG	0.1%	0	0.0%	0	0.0%	0	0.0%	0	1.4%	0	0.0%	0
Lifestyle Express, Rock Road, St Athan, CF62 4PG	0.1%	0	0.0%	0	0.0%	0	0.0%	0	1.6%	0	0.0%	0
Local shops, Cowbridge Town Centre, CF71 7DD	0.2%	1	0.0%	0	0.0%	0	0.0%	0	5.0%	1	0.0%	0
Local shops, Llantwit Major Town Centre, CF61 1XA	0.5%	2	0.0%	0	0.0%	0	0.0%	0	9.6%	2	0.0%	0
Londis, Rectory Road, St Athan, CF62 4PF	0.0%	0	0.0%	0	0.0%	0	0.0%	0	0.5%	0	0.0%	0
Spar, Boverton Road, Llantwit Major, CF61 1XZ	0.1%	0	0.0%	0	0.0%	0	0.0%	0	1.6%	0	0.0%	0
Strawberry Fields, The Old Institute, Cowbridge, CF71 7DD	0.0%	0	0.0%	0	0.0%	0	0.0%	0	0.5%	0	0.0%	0
Tesco Express, High Street, Cowbridge, CF71 7AG	0.1%	0	0.0%	0	0.0%	0	0.0%	0	1.4%	0	0.0%	0
Waitrose, Birds Lane, Cowbridge, CF71 7AG Zone 5	2.3%	9	2.0%	1	3.3%	3	0.6%	1	18.4%	4	3.1%	1
Brutons The Bakers, Glebe	0.0%	0	0.0%	0	0.0%	0	0.0%	0	0.0%	0	0.6%	0
Street, Penarth, CF64 1ED Co-Op Food, Windsor Road, Penarth, CF64 1JH	0.5%	2	0.0%	0	0.0%	0	0.0%	0	0.0%	0	7.1%	2
Farmers Pantry, Glebe Street, Penarth, CF64 1EB	0.0%	0	0.0%	0	0.0%	0	0.0%	0	0.0%	0	0.6%	0
Lifestyle Express, Glyndwr Road, Penarth, CF64 3ND	0.1%	1	0.0%	0	0.0%	0	0.0%	0	0.0%	0	2.1%	1
Local shops, Cornerswell Road Local Centre, Penarth, CF64 2UZ	0.0%	0	0.0%	0	0.0%	0	0.0%	0	0.0%	0	0.6%	0
Local shops, Dinas Powys Town Centre, CF64 4AA	0.0%	0	0.0%	0	0.0%	0	0.0%	0	0.0%	0	0.6%	0
Local shops, Penarth Town Centre, CF64 1JA	0.7%	3	0.0%	0	0.0%	0	0.6%	1	0.0%	0	6.0%	2
Local shops, Sully Village Centre, CF64 5TG	0.1%	1	0.0%	0	0.0%	0	0.0%	0	0.0%	0	2.1%	1
Nisa Local, Cardiff Road, Dinas Powys, CF64 4JS	0.1%	1	0.0%	0	0.0%	0	0.0%	0	0.0%	0	2.1%	1

Weighted:					for	Ne	xus P	lar	ning			
	Total		Zone 1		Zone 2		Zone 3		Zone 4		Zone 5	
One Stop, Cornerswell Road,	0.0%	0	0.0%	0	0.0%	0	0.0%	0	0.0%	0	0.6%	0
Penarth, CF64 2UW One Stop, South Road, Sully,	0.1%	0	0.0%	0	0.0%	0	0.0%	0	0.0%	0	1.8%	0
CF64 5SL Premier Stores, Purcell	0.0%	0	0.0%	0	0.0%	0	0.0%	0	0.0%	0	0.0%	0
Road, Penarth, CF64 3QN Sainsbury's Local, Windsor	0.4%	1	0.0%	0	0.0%	0	0.0%	0	0.0%	0	5.3%	1
Road, Penarth, CF64 1JH Spar, Brockhill Way, Brockhill Rise, Penarth,	0.2%	1	0.0%	0	0.0%	0	0.0%	0	0.0%	0	2.8%	1
CF64 5QD Spar, Petrol Station, Cardiff Road, Dinas Powys, CF64	0.0%	0	0.0%	0	0.0%	0	0.0%	0	0.0%	0	0.0%	0
4JX Spar, Stanwell Road, Penarth, CF64 3LR	0.0%	0	0.0%	0	0.0%	0	0.0%	0	0.0%	0	0.0%	0
Tesco Express, Castle Drive, Dinas Powys, CF64 4NR	0.2%	1	0.0%	0	0.0%	0	0.0%	0	0.0%	0	3.5%	1
Tesco Express, Herbert Terrace, Penarth, CF64 2AH	0.1%	0	0.0%	0	0.0%	0	0.0%	0	0.0%	0	1.2%	0
Tesco Superstore, Terra Nova Way, Penarth, CF64 1SA	0.9%	4	0.6%	0	0.0%	0	0.0%	0	0.0%	0	11.9%	3
Thompsons, Glebe Street, Penarth, CF64 1ED	0.0%	0	0.0%	0	0.0%	0	0.0%	0	0.0%	0	0.6%	0
Windsor Fruit Stores, Windsor Road, Penarth, CF64 1JA	0.2%	1	0.0%	0	0.0%	0	0.0%	0	0.0%	0	2.7%	1
Outside Survey Area Aldi, Batchelor Road, Gabalfa, Cardiff, CF14 3AX	0.0%	0	0.0%	0	0.0%	0	0.0%	0	0.0%	0	0.0%	0
Aldi, Caerphilly Road, Cardiff, CF14 4QF	0.0%	0	0.0%	0	0.0%	0	0.0%	0	0.0%	0	0.0%	0
Aldi, Cymmer Road, Porth, CF39 9BQ	0.0%	0	0.0%	0	0.0%	0	0.0%	0	0.0%	0	0.0%	0
Aldi, Dartington Drive, Pontprennau, Cardiff,	0.0%	0	0.0%	0	0.0%	0	0.0%	0	0.0%	0	0.0%	0
CF23 8SQ Aldi, Gallagher Retail Park,	0.0%	0	0.0%	0	0.0%	0	0.0%	0	0.0%	0	0.0%	0
Caerphilly, CF83 3GX Aldi, Treseder Way, Cardiff,	1.1%	4	0.0%	0	0.0%	0	2.0%	4	0.0%	0	0.0%	0
CF5 5NU Asda, Castle Street, Maesteg, CF34 9UN	0.0%	0	0.0%	0	0.0%	0	0.0%	0	0.0%	0	0.0%	0
Asda, Dering Road, Pontprennau, Cardiff,	0.0%	0	0.0%	0	0.0%	0	0.0%	0	0.0%	0	0.0%	0
CF23 8NL Asda, Pontygwindy Road, Caerphilly, CF83 3SX	1.8%	7	0.0%	0	0.0%	0	3.1%	7	0.0%	0	0.0%	0
Asda, Pyle Industrial Estate, Pyle, Bridgend, CF33 6BU	0.4%	2	0.0%	0	2.3%	2	0.0%	0	0.0%	0	0.0%	0
Asda, Riverside Retail Park, Aberdare, CF44 0AH	0.0%	0	0.0%	0	0.0%	0	0.0%	0	0.0%	0	0.0%	0
B&M, John Street, Porthcawl, CF36 3BA	0.0%	0	0.0%	0	0.0%	0	0.0%	0	0.0%	0	0.0%	0
B&M, Western Avenue Retail Park, Cardiff, CF14 3AT	0.0%	0	0.0%	0	0.0%	0	0.0%	0	0.0%	0	0.0%	0
Co-Op Food, Danescourt Way, Llandaff, Cardiff, CF5 2SF	0.6%	2	0.0%	0	0.0%	0	1.0%	2	0.0%	0	0.0%	0
Co-Op Food, Fairwater Green, Cardiff, CF5 3BA	0.0%	0	0.0%	0	0.0%	0	0.0%	0	0.0%	0	0.0%	0
Farmfoods, Cymmer Road, Porth, CF39 9BL	0.0%	0	0.0%	0	0.0%	0	0.0%	0	0.0%	0	0.0%	0
Farmfoods, Pentwyn Road, Cardiff, CF23 7XH	0.6%	2	0.0%	0	0.0%	0	1.0%	2	0.0%	0	0.0%	0
Farmfoods, Treseder Way, Ely, Cardiff, CF5 5NU	1.1%	4	0.0%	0	0.0%	0	2.0%	4	0.0%	0	0.0%	0
Home Bargains, Cowbridge Road West, Cardiff, CF5 5TD (Near Fitspace Gym	0.0%	0	0.0%	0	0.0%	0	0.0%	0	0.0%	0	0.0%	0

Weighted:					for	Ne	xus I	Plan	nnng			
	Total		Zone 1		Zone 2		Zone 3	3	Zone 4	4	Zone 5	
abnd Domino's Pizza)												
Iceland, Cowbridge Road East, Canon, Cardiff, CF5 1GW	0.0%	0	0.0%	0	0.0%	0	0.0%	0	0.0%	0	0.0%	0
Iceland, Dunraven Street, Tonypandy, CF40 1AR	0.0%	0	0.0%	0	0.0%	0	0.0%	0	0.0%	0	0.0%	0
Iceland, Llynfi Road, Maesteg, CF34 9DS	0.0%	0	0.0%	0	0.0%	0	0.0%	0	0.0%	0	0.0%	0
Lidl, Colchester Avenue, Cardiff, CF23 9AN	0.0%	0	0.0%	0	0.0%	0	0.0%	0	0.0%	0	0.0%	0
Lidl, Cowbridge Road West, Cardiff, CF5 5TD	2.0%	8	0.0%	0	0.0%	0	3.6%	8	0.0%	0	0.0%	0
Lidl, Cymmer Road, Porth, CF39 9BL	0.0%	0	0.0%	0	0.0%	0	0.0%	0	0.0%	0	0.0%	0
Local shops, Beechley Drive, Cardiff, CF5 3SP	0.3%	1	0.0%	0	0.0%	0	0.6%	1	0.0%	0	0.0%	0
Local shops, Birchgrove Local Centre, Cardiff, CF14 4QD	0.1%	1	0.0%	0	0.0%	0	0.0%	0	0.0%	0	2.1%	1
Local shops, Caerphilly Road, Cardiff, CF14 4QF	0.3%	1	0.0%	0	0.0%	0	0.6%	1	0.0%	0	0.0%	0
Local shops, Caerphilly Town Centre, CF83 1FO	0.3%	1	0.0%	0	0.0%	0	0.6%	1	0.0%	0	0.0%	0
Local shops, Cowbridge Road, Cardiff, CF5 1XB	0.0%	0	0.0%	0	0.0%	0	0.0%	0	0.0%	0	0.0%	0
Local shops, Fairwater Local Centre, Cardiff, CF5 3JT	0.4%	2	2.9%	2	0.0%	0	0.0%	0	0.0%	0	0.0%	0
Local shops, Pontypridd Town Centre, CF37 2ST	0.9%	4	0.0%	0	0.0%	0	1.6%	4	0.0%	0	0.0%	0
Local shops, Swansea City Centre, SA1 3LP	0.1%	0	0.0%	0	0.6%	0	0.0%	0	0.0%	0	0.0%	0
M&S, Ty-Glas Avenue, Llanishen, Cardiff, CF14 5YP	3.4%	14	0.0%	0	0.0%	0	6.1%	14	0.0%	0	0.0%	0
Marks and Spencer (M&S), Avenue Retail Park, Rhymney River Bridge	0.0%	0	0.0%	0	0.0%	0	0.0%	0	0.0%	0	0.0%	0
Road, Cardiff, CF23 9AF Morrisons Superstore, Castle Court, Caerphilly, CF83 1XP	1.7%	7	0.0%	0	0.0%	0	3.0%	7	0.0%	0	0.0%	0
Morrisons Superstore, Newport Road, Pen-y-lan, Cardiff, CF23 9UF	0.3%	1	0.0%	0	0.0%	0	0.6%	1	0.0%	0	0.0%	0
Morrisons Superstore, Ty-Glas Road, Llanishen, Cardiff, CF14 5EP	0.0%	0	0.0%	0	0.0%	0	0.0%	0	0.0%	0	0.0%	0
Premier Stores, Beechley Drive, Cardiff, CF5 3SJ	0.3%	1	0.0%	0	0.0%	0	0.6%	1	0.0%	0	0.0%	0
Sainsbury's Local, Heol Llanishen Fach, Cardiff, CF14 6RG	0.2%	1	0.0%	0	0.0%	0	0.0%	0	0.0%	0	3.1%	1
Sainsbury's Local, Whitchurch Road, Cardiff, CF14 3LZ	0.0%	0	0.0%	0	0.0%	0	0.0%	0	0.0%	0	0.0%	0
Sainsbury's Superstore, Brown Lennox Retail Park, Pontypridd, CF37	0.6%	2	0.0%	0	0.0%	0	1.0%	2	0.0%	0	0.0%	0
4DA Sainsbury's Superstore, Colchester Avenue, Penylan, Cardiff, CF23	0.6%	2	0.0%	0	0.0%	0	1.0%	2	0.0%	0	0.0%	0
9XN Sainsbury's Superstore, District Shopping Centre, Excalibur Drive,	0.0%	0	0.0%	0	0.0%	0	0.0%	0	0.0%	0	0.0%	0
Thornhill, Llanishen, Cardiff, CF14 9BB	0.00/	0	0.004	0	0.00/	0	0.00/	0	0.00/	0	0.00/	0
Spar, Cowbridge Road East, Cardiff, CF5 1BL	0.0%	0	0.0%	0	0.0%	0	0.0%	0	0.0%	0	0.0%	0
Spar, Fairwater Green, Cardiff, CF5 3BA	0.6%	2	0.0%	0	0.0%	0	1.0%	2	0.0%	0	0.0%	0
Spar, High Street Llandaff, Cardiff, CF5 2DZ	0.1%	1	1.0%	1	0.0%	0	0.0%	0	0.0%	0	0.0%	0

Vale of Glamorgan Household Survey for Nexus Planning

	Total		Zone 1		Zone 2		Zone	3	Zone 4		Zone	5
Tesco Express, Cowbridge Road East, Cardiff, CF5 1JG	0.3%	1	0.0%	0	0.0%	0	0.6%	1	0.0%	0	0.0%	0
Tesco Extra, Excelsior Road, Cardiff, CF14 3AT	0.3%	1	0.0%	0	0.0%	0	0.6%	1	0.0%	0	0.0%	0
Tesco Superstore, Crickhowell Road, St. Mellons, Cardiff, CF3 0EF	0.0%	0	0.0%	0	0.0%	0	0.0%	0	0.0%	0	0.0%	0
Tesco Superstore, Depot Road, Aberdare, CF44 8DL	0.1%	0	0.0%	0	0.0%	0	0.0%	0	2.4%	0	0.0%	0
Waitrose, Croescadarn Close, Pontprennau, Cardiff, CF23 8AN	0.6%	2	0.0%	0	0.0%	0	1.0%	2	0.0%	0	0.0%	0
Waitrose, M4 Motorway, Junction 30, Cardiff, CF23 8RA	0.0%	0	0.0%	0	0.0%	0	0.0%	0	0.0%	0	0.0%	0
Others												
Other	0.0%	0	0.0%	0	0.0%	0	0.0%	0	0.0%	0	0.0%	0
Internet / delivery	0.0%	0	0.0%	0	0.0%	0	0.0%	0	0.0%	0	0.0%	0
(Don't know / can't remember)	0.0%	0	0.0%	0	0.0%	0	0.0%	0	0.0%	0	0.0%	0
(Don't do this type of shopping)	0.0%	0	0.0%	0	0.0%	0	0.0%	0	0.0%	0	0.0%	0
Weighted base:		401		52		78		225		19		28
Sample:		394		80		77		77		80		80

Q08 How much did you spend on your last top-up food and grocery shopping at (STORE MENTIONED AT Q07)? Not asked to those that said 'No' at Q06 and 'Don't know / varies' at Q07

£1 - £5	8.9%	36	4.1%	2	10.5%	8	9.8%	22	6.6%	1	7.8%	2
£6 - £10	14.4%	59	13.6%	7	13.6%	11	14.5%	33	20.4%	4	13.9%	4
£11 - £15	7.7%	31	12.6%	7	15.5%	12	3.1%	7	13.2%	3	10.9%	3
£16 - £20	12.1%	49	20.2%	11	14.4%	11	9.1%	21	17.4%	3	11.3%	3
£21 - £25	8.3%	34	10.2%	5	3.7%	3	9.7%	22	11.5%	2	4.3%	1
£26 - £30	10.8%	44	6.7%	4	4.9%	4	13.2%	30	8.5%	2	17.4%	5
£31 - £35	2.7%	11	1.5%	1	2.1%	2	3.5%	8	0.8%	0	0.6%	0
£36 - £40	16.4%	67	9.1%	5	8.1%	6	23.1%	53	6.3%	1	5.7%	2
£41 - £45	1.9%	8	0.9%	1	4.8%	4	1.1%	3	0.9%	0	3.2%	1
£46 - £50	2.1%	9	3.0%	2	2.1%	2	0.6%	1	3.4%	1	12.7%	4
£51 - £55	0.0%	0	0.0%	0	0.0%	0	0.0%	0	0.0%	0	0.0%	0
£56 - £60	1.8%	7	0.5%	0	3.7%	3	1.1%	3	3.3%	1	3.1%	1
£61 - £65	2.1%	9	3.0%	2	0.0%	0	3.1%	7	0.0%	0	0.0%	0
£66 - £70	0.0%	0	0.0%	0	0.0%	0	0.0%	0	0.0%	0	0.0%	0
£71 - £75	0.0%	0	0.0%	0	0.0%	0	0.0%	0	0.0%	0	0.0%	0
£76 - £80	0.0%	0	0.0%	0	0.0%	0	0.0%	0	0.0%	0	0.0%	0
£81 - £85	0.2%	1	0.0%	0	1.0%	1	0.0%	0	0.0%	0	0.0%	0
£86 - £90	0.0%	0	0.0%	0	0.0%	0	0.0%	0	0.0%	0	0.0%	0
£91 - £95	0.0%	0	0.0%	0	0.0%	0	0.0%	0	0.0%	0	0.0%	0
£96 - £100	0.4%	2	0.5%	0	0.0%	0	0.6%	1	0.0%	0	0.0%	0
£101 - £120	0.0%	0	0.0%	0	0.0%	0	0.0%	0	0.5%	0	0.0%	0
£121 - £140	0.1%	1	0.9%	1	0.0%	0	0.0%	0	0.0%	0	0.0%	0
£141 - £160	0.0%	0	0.0%	0	0.0%	0	0.0%	0	0.0%	0	0.0%	0
£161 - £180	0.0%	0	0.0%	0	0.0%	0	0.0%	0	0.0%	0	0.0%	0
£181 - £200	0.0%	0	0.0%	0	0.0%	0	0.0%	0	0.0%	0	0.0%	0
£201 - £250	0.0%	0	0.0%	0	0.0%	0	0.0%	0	0.0%	0	0.0%	0
£250+	0.0%	0	0.0%	0	0.0%	0	0.0%	0	0.0%	0	0.0%	0
(Don't know)	9.0%	37	13.2%	7	13.4%	11	6.9%	16	3.8%	1	9.1%	3
(Refused)	0.9%	4	0.0%	0	2.1%	2	0.6%	1	3.4%	1	0.0%	0
Mean:		25.63		24.92		22.76		26.93		21.93		26.25
Weighted base:		406		53		79		228		19		28
Sample:		398		81		78		79		80		80

Vale of Glamorgan Household Survey for Nexus Planning

Page 27
February 2023

Total Zone 1 Zone 2 Zone 3 Zone 4 Zone 5

Meanscore: [Number of times per week]

Q09 How often do you do your top-up food shopping at (STORE MENTIONED AT Q07)?

Not asked to those that said 'No' at Q06 and 'Don't know / varies' at Q07

7 times a week	3.1%	13	0.5%	0	0.6%	0	4.9%	11	0.9%	0	1.6%	0
4-6 times a week	1.1%	4	3.4%	2	2.2%	2	0.0%	0	0.5%	0	2.7%	1
2-3 times a week	21.3%	87	32.5%	17	27.8%	22	16.1%	37	35.8%	7	13.9%	4
Once a week	32.6%	132	25.9%	14	39.8%	31	32.2%	73	22.8%	4	35.3%	10
Once a fortnight	10.4%	42	3.5%	2	16.0%	13	11.0%	25	6.0%	1	6.6%	2
Once a month	9.8%	40	13.2%	7	1.2%	1	13.7%	31	3.2%	1	0.6%	0
Less than once a month	6.9%	28	6.9%	4	6.4%	5	6.1%	14	11.3%	2	12.5%	3
Have only used once	4.9%	20	5.7%	3	0.0%	0	5.9%	14	9.2%	2	6.2%	2
(Don't know / varies)	9.8%	40	8.3%	4	6.0%	5	10.1%	23	10.3%	2	20.6%	6
Mean:		1.36		1.47		1.42		1.31		1.42		1.26
Weighted base:		406		53		79		228		19		28
Sample:		398		81		78		79		80		80

Vale of Glamorgan Household Survey for Nexus Planning

Page 28
February 2023

Total Zone 1

Zone 2

Zone 3

Zone 4

Zone 5

We now have a few questions about where you go for non-food shopping. In answering these questions, the location may be a town centre, a retail park, a free-standing store, or it could be facilities such as the internet, TV shopping or catalogue.

Q10 Where did you last buy clothing or footwear goods?

Excl. Nulls & SFT

Exci. Nuits & SF I												
Zone 1												
Aldi, Brooklands Retail Park, Culverhouse Cross, Cardiff, CF5 6XW	0.0%	0	0.0%	0	0.0%	0	0.0%	0	0.0%	0	0.0%	0
Asda, Ffordd Y Mileniwm, Barry, CF62 5AT	0.3%	1	2.7%	1	0.0%	0	0.0%	0	0.0%	0	0.0%	0
B&M, Port Road, Culverhouse Cross, Cardiff, CF5 6XW	0.0%	0	0.0%	0	0.0%	0	0.0%	0	0.0%	0	0.0%	0
B&M, Waterfront Retail Park, Barry, CF63 4BA	0.0%	0	0.0%	0	0.0%	0	0.0%	0	0.0%	0	0.0%	0
Barry Town Centre	1.9%	6	17.0%	5	0.0%	0	0.0%	0	0.7%	0	1.0%	0
Boots, Holton Road, Barry, CF63 4SW	0.0%	0	0.0%	0	0.0%	0	0.0%	0	0.0%	0	0.0%	0
Briscombe Retail Park, Barry, CF63 2QW	0.0%	0	0.0%	0	0.0%	0	0.0%	0	0.0%	0	0.0%	0
BUYology, Ty Verlon Industrial Estate, Cardiff Road, Barry, CF63 2BE	0.0%	0	0.0%	0	0.0%	0	0.0%	0	0.0%	0	0.0%	0
Culverhouse Cross / Brooklands Retail Park, Cardiff, CF5 6YZ	2.8%	8	7.5%	2	3.4%	2	1.3%	2	0.7%	0	7.2%	2
Daniel Street Local Centre, Barry, CF63 1QW	0.0%	0	0.0%	0	0.0%	0	0.0%	0	0.0%	0	0.0%	0
Evans Pharmacy, Park Cresent, Barry, CF62 6HD	0.0%	0	0.0%	0	0.0%	0	0.0%	0	0.0%	0	0.0%	0
Halfords, Heol Ceiniog, Barry, CF63 4BA	0.0%	0	0.0%	0	0.0%	0	0.0%	0	0.0%	0	0.0%	0
Holton Road Local Centre, Barry, CF63 4SW	0.0%	0	0.0%	0	0.0%	0	0.0%	0	0.0%	0	0.0%	0
Home Bargains, Palmerston Road, Barry, CF63 2PE	0.0%	0	0.0%	0	0.0%	0	0.0%	0	0.0%	0	0.0%	0
Home Bargains, Thompson Street, Barry, CF63 4JN	0.0%	0	0.0%	0	0.0%	0	0.0%	0	0.0%	0	0.0%	0
Howdens, Cardiff Road, Barry, CF63 2PQ	0.0%	0	0.0%	0	0.0%	0	0.0%	0	0.0%	0	0.0%	0
Iceland, Holton Road, Barry, CF63 4HP	0.0%	0	0.0%	0	0.0%	0	0.0%	0	0.0%	0	0.0%	0
Iceland, Palmerston Road, Barry, CF63 2PE	0.0%	0	0.0%	0	0.0%	0	0.0%	0	0.0%	0	0.0%	0
Lidl, Cennin Pedr, Barry, CF63 1BP	0.0%	0	0.0%	0	0.0%	0	0.0%	0	0.0%	0	0.0%	0
Marks and Spencer (M&S), Copthorne Way, Culverhouse Cross, Cardiff, CF5 6YZ	10.2%	31	15.9%	5	2.5%	1	8.6%	15	12.9%	2	26.8%	8
Morrisons Superstore, Penny Way, Barry, CF63 4BA	0.3%	1	2.5%	1	0.0%	0	0.0%	0	0.0%	0	0.0%	0
MW Phillips Chemists, Barry Road, Barry, CF63	0.0%	0	0.0%	0	0.0%	0	0.0%	0	0.0%	0	0.0%	0
Pughs Garden Village, Port Road, Wenvoe, Cardiff, CF5 6AD	0.0%	0	0.0%	0	0.0%	0	0.0%	0	0.0%	0	0.0%	0
Rhoose Pharmacy, Fontygary Road, Rhoose, CF62 3DT	0.0%	0	0.0%	0	0.0%	0	0.0%	0	0.0%	0	0.0%	0
Rhoose Village Centre	0.0%	0	0.0%	0	0.0%	0	0.0%	0	0.0%	0	0.0%	0
Screwfix, LDS House, TY Verlon Industrial Estate, Barry, CF63 2BE	0.0%	0	0.0%	0	0.0%	0	0.0%	0	0.0%	0	0.0%	0
St. Brides Pharmacy, Ramsey Road, Barry, CF62 9DN	0.0%	0	0.0%	0	0.0%	0	0.0%	0	0.0%	0	0.0%	0
Tesco Extra, Culverhouse Cross, Cardiff, CF5 6XQ	2.4%	7	0.0%	0	0.0%	0	3.8%	7	3.5%	0	0.0%	0
Tesco Superstore, Stirling Road, Colcot, Barry, CF62	0.2%	1	0.0%	0	0.0%	0	0.0%	0	4.4%	1	0.0%	0

Weighted:	for Nexus Planning												
	Total		Zone 1		Zone 2	2	Zone 3	}	Zone 4		Zone 5		
8NX													
Гoolstation, Ту Verlon Industrial Estate, Cardiff	0.0%	0	0.0%	0	0.0%	0	0.0%	0	0.0%	0	0.0%	0	
Road, Barry, CF63 2BE Ty Verlon Industrial Estate, Cardiff Road, Barry, CF63 2BE	0.0%	0	0.0%	0	0.0%	0	0.0%	0	0.0%	0	0.0%	0	
Valegate Retail Park, Copthorne Way, Culverhouse Cross,	0.0%	0	0.0%	0	0.0%	0	0.0%	0	0.0%	0	0.0%	0	
Cardiff, CF5 6EH Waterfront Retail Park, Heol Ceiniog, Barry, CF63 4BA	0.0%	0	0.0%	0	0.0%	0	0.0%	0	0.0%	0	0.0%	0	
West Quay Medical Centre, Hood Road, Barry, CF62 5QN	0.0%	0	0.0%	0	0.0%	0	0.0%	0	0.0%	0	0.0%	0	
Zone 2 Aberkenfig Village Centre,	0.0%	0	0.0%	0	0.0%	0	0.0%	0	0.0%	0	0.0%	0	
CF32 9BA Aldi, Brackla Street, Bridgend, CF31 1BZ	0.0%	0	0.0%	0	0.0%	0	0.0%	0	0.0%	0	0.0%	0	
Asda, Coychurch Road, Bridgend, CF31 3AG	0.3%	1	0.0%	0	1.8%	1	0.0%	0	0.7%	0	0.0%	0	
B&M, York Place, Retail Development, Bridgend, CF31 3XX	0.0%	0	0.0%	0	0.0%	0	0.0%	0	0.0%	0	0.0%	0	
B&Q, Waterton Retail Park, Royal London Park, Bridgend, CF31 3TN	0.0%	0	0.0%	0	0.0%	0	0.0%	0	0.0%	0	0.0%	0	
Bridgend Designer Outlet, Derwen, Bridgend, CF32 9SU	8.3%	25	3.4%	1	24.6%	13	4.0%	7	19.3%	3	6.1%	2	
Bridgend Retail Park, Cowbridge Road, Bridgend, CF31 3XX	0.1%	0	0.0%	0	0.0%	0	0.0%	0	1.3%	0	0.0%	0	
Bridgend Town Centre Brynmenyn Village Centre,	1.8% 0.0%	6 0	0.0% 0.0%	0	10.0% 0.0%	5 0	0.0% 0.0%	0	3.2% 0.0%	0	0.0% 0.0%	0	
CF32 9LL Coedcae Lane Industrial	0.0%	0	0.0%	0	0.0%	0	0.0%	0	0.0%	0	0.0%	0	
Estate, Coedcae Lane, Pontyclun, CF72 9HG													
Dunelm, Waterton Road, Bridgend, CF31 3XX Ewenny Garden Centre,	0.0%	0	0.0%	0	0.0%	0	0.0%	0	0.0%	0	0.0%	0	
Wick Road, Ewenny, Bridgend, CF35 5AX	0.070	Ü	0.070		0.070	Ü	0.070		0.070	Ü	0.070	·	
Ewenny Village Centre	0.0%	0	0.0%	0	0.0%	0	0.0%	0	0.0%	0	0.0%	0	
Farmfoods, Pentre Felin Retail Park, Tondu, CF32 9GP	0.0%	0	0.0%	0	0.0%	0	0.0%	0	0.0%	0	0.0%	0	
Gilfach Goch Village Centre, CF39 8SP	0.0%	0	0.0%	0	0.0%	0	0.0%	0	0.0%	0	0.0%	0	
Hernston Retail Park, Cowbridge Road, Picton Gardens, Bridgend, CF31 3XX	0.0%	0	0.0%	0	0.0%	0	0.0%	0	0.0%	0	0.0%	0	
Home Bargains, Bridgend Retail Park, Retail Park, Bypass Road, Picton Close, Bridgend, CF31 3XX	0.0%	0	0.0%	0	0.0%	0	0.0%	0	0.0%	0	0.0%	0	
Home Bargains, Bypass Road, Picton Close, Bridgend, CF31 3XX	0.0%	0	0.0%	0	0.0%	0	0.0%	0	0.0%	0	0.0%	0	
Home Bargains, Market Street, Bridgend, CF31 1LL	0.0%	0	0.0%	0	0.0%	0	0.0%	0	0.0%	0	0.0%	0	
Home Bargains, Pentre Felin Retail Park, Maesteg Road, Bridgend, CF32 9GP	0.0%	0	0.0%	0	0.0%	0	0.0%	0	0.0%	0	0.0%	0	
Homebase, Bridgend Retail Park, Cowbridge Road, Bridgend, CF31 3XX	0.0%	0	0.0%	0	0.0%	0	0.0%	0	0.0%	0	0.0%	0	

Weighted:	for Nexus Planning												
	Total		Zone 1		Zone 2		Zone 3		Zone 4		Zone 5		
Howdens, Bridgend Industrial Estate, Western Avenue, Bridgend, CF31	0.0%	0	0.0%	0	0.0%	0	0.0%	0	0.0%	0	0.0%	0	
3RT Iceland, Brackla Street Centre, Bridgend, CF31	0.0%	0	0.0%	0	0.0%	0	0.0%	0	0.0%	0	0.0%	0	
1DD Laleston Gardening Club, Parkfields, Pen-y-fai,	0.0%	0	0.0%	0	0.0%	0	0.0%	0	0.0%	0	0.0%	0	
Bridgend, CF31 4NQ Lidl, Bridgend Retail Park, Llys Tre Dwr, Bridgend, CF31 3LG	0.0%	0	0.0%	0	0.0%	0	0.0%	0	0.0%	0	0.0%	0	
Lidl, Maesteg Road, Tondu, CF32 9DF	0.0%	0	0.0%	0	0.0%	0	0.0%	0	0.0%	0	0.0%	0	
Llanharan Village Centre,	0.0%	0	0.0%	0	0.0%	0	0.0%	0	0.0%	0	0.0%	0	
CF72 9NR M&S, London Road,	0.0%	0	0.0%	0	0.0%	0	0.0%	0	0.0%	0	0.0%	0	
Bridgend, CF32 9SU Marie Curie Charity Shop, The Triangle, Brackla Way, Brackla, Bridgend, CF31 2LL	0.0%	0	0.0%	0	0.0%	0	0.0%	0	0.0%	0	0.0%	0	
Parc Plaza Retail Park, Waterton Road, Bridgend, CF31 3XX	0.0%	0	0.0%	0	0.0%	0	0.0%	0	0.0%	0	0.0%	0	
Paul Rogers Flooring, Dunraven Business Park, Coychurch Road, Bridgend, CF31 3AP	0.0%	0	0.0%	0	0.0%	0	0.0%	0	0.0%	0	0.0%	0	
Pentre Felin Retail Park, Maesteg Road, Bridgend, CF32 9GP	0.0%	0	0.0%	0	0.0%	0	0.0%	0	0.0%	0	0.0%	0	
Pencoed Town Centre Picton Court Retail Park, Bridgend, CF31 3XX	0.0% 0.0%	0	0.0% 0.0%	0	0.0% 0.0%	0	0.0% 0.0%	0	0.0% 0.0%	0	0.0% 0.0%	0	
Pontyclun Town Centre	0.0%	0	0.0%	0	0.0%	0	0.0%	0	0.0%	0	0.0%	0	
Sainsbury's Superstore, The Derwen, Bridgend, CF32 9ST	0.2%	0	0.0%	0	0.9%	0	0.0%	0	0.0%	0	0.0%	0	
Samantha B, Wick Road, Ewenny, Bridgend, CF35 5BL	0.1%	0	0.0%	0	0.0%	0	0.0%	0	1.2%	0	0.0%	0	
Sarn Village Centre, CF32 9NU	0.0%	0	0.0%	0	0.0%	0	0.0%	0	0.0%	0	0.0%	0	
Screwfix, Bridgend Industrial Estate, Bridgend, CF31 3TB	0.0%	0	0.0%	0	0.0%	0	0.0%	0	0.0%	0	0.0%	0	
Screwfix, Coedcae Lane Industrial Estate, Coedcae Lane, Pontyclun, CF72 9HG	0.0%	0	0.0%	0	0.0%	0	0.0%	0	0.0%	0	0.0%	0	
Spar, Ewenny Road, Bridgend, CF31 3HP	0.0%	0	0.0%	0	0.0%	0	0.0%	0	0.0%	0	0.0%	0	
Tesco Express, Cowbridge Road, Pontyclun, CF72 9EE	0.0%	0	0.0%	0	0.0%	0	0.0%	0	0.0%	0	0.0%	0	
Tesco Express, Coychurch Road, Pencoed, Bridgend, CF35 5NG	0.0%	0	0.0%	0	0.0%	0	0.0%	0	0.0%	0	0.0%	0	
Tesco Extra, Cowbridge Road, Bridgend, CF31 3SQ	0.1%	0	0.0%	0	0.0%	0	0.0%	0	3.0%	0	0.0%	0	
Tesco Superstore, Brewery Lane, Bridgend, CF31 4AP	0.0%	0	0.0%	0	0.0%	0	0.0%	0	0.0%	0	0.0%	0	
Tonyrefail Village Centre, CF39 8EN	0.0%	0	0.0%	0	0.0%	0	0.0%	0	0.0%	0	0.0%	0	
Toolstation, Raven Close, Bridgend Industrial Estate, Bridgend, CF31 3RJ	0.0%	0	0.0%	0	0.0%	0	0.0%	0	0.0%	0	0.0%	0	
Waterton Retail Park, Waterton Road, Bridgend, CF31 3TN	0.0%	0	0.0%	0	0.0%	0	0.0%	0	0.7%	0	0.0%	0	

Weighted:	for Nexus Planning												
	Tota	l	Zone 1		Zone	2	Zone	3	Zone 4	1	Zone 5		
Well Pharmacy, Park Lane, Mill Street, Tonyrefail,	0.0%	0	0.0%	0	0.0%	0	0.0%	0	0.0%	0	0.0%	0	
CF39 8AF Well Pharmacy, The Triangle, Brackla,	0.0%	0	0.0%	0	0.0%	0	0.0%	0	0.0%	0	0.0%	0	
Bridgend, CF31 2LL Wickes, Crowbridge Road, Waterton Link Centre, Waterton Road, CF31 3XX	0.0%	0	0.0%	0	0.0%	0	0.0%	0	0.0%	0	0.0%	0	
Zone 3													
3D Flooring Supplies, Llandough Trading Estate, Penarth Road, Llandough, Cardiff, CF11 8RR	0.0%	0	0.0%	0	0.0%	0	0.0%	0	0.0%	0	0.0%	0	
Aldi, City Link Retail Park, Cardiff, CF24 1PQ	0.0%	0	0.0%	0	0.0%	0	0.0%	0	0.0%	0	0.0%	0	
Aldi, Ferry Road, Cardiff, CF11 0JR	0.0%	0	0.0%	0	0.0%	0	0.0%	0	0.0%	0	0.0%	0	
Aldi, Glamorgan Vale Retail Park, Talbot Green, Pontyclun, CF72 8RP	0.0%	0	0.0%	0	0.0%	0	0.0%	0	0.0%	0	0.0%	0	
Aldi, Midway Retail Park,	0.0%	0	0.0%	0	0.0%	0	0.0%	0	0.0%	0	0.0%	0	
Pontypridd, CF37 5BL Arthur Llewellyn Jenkins, Mwyndy Cross, Mwyndy, Cross, Pontyclun, CF72	0.0%	0	0.0%	0	0.0%	0	0.0%	0	0.0%	0	0.0%	0	
8PN Asda, Capital Retail Park, Leckwith Road, Cardiff, CF11 8AZ	0.4%	1	0.0%	0	0.0%	0	0.7%	1	0.0%	0	0.0%	0	
Asda, Cardiff Bay Retail Park, Ferry Road, Cardiff,	0.1%	0	0.0%	0	0.0%	0	0.0%	0	0.0%	0	1.0%	0	
CF11 0JR Asda, Glamorgan Vale Retail Park, Llantrisant, CF72 8RP	0.4%	1	0.0%	0	0.0%	0	0.7%	1	0.0%	0	0.0%	0	
Asda, Longwood Drive, Coryton Roundabout, Cardiff, CF14 7EW	2.2%	7	0.0%	0	0.0%	0	3.8%	7	0.0%	0	0.0%	0	
B&M, Capital Retail Park,	0.0%	0	0.0%	0	0.0%	0	0.0%	0	0.0%	0	0.0%	0	
Cardiff, CF11 8AZ B&M, Cardiff Bay Retail Park, Ferry Road, Cardiff, CF11 0JR	0.0%	0	0.0%	0	0.0%	0	0.0%	0	0.0%	0	0.0%	0	
Caerphilly Garden Centre, Old Nantgarw Road, Nantgarw, Cardiff, CF15	0.0%	0	0.0%	0	0.0%	0	0.0%	0	0.0%	0	0.0%	0	
7UN Capital Retail Park, Leckwith Road, Cardiff,	0.6%	2	0.0%	0	0.0%	0	0.7%	1	0.0%	0	2.2%	1	
CF11 8AU Cardiff Bay Local Centre,	0.0%	0	0.0%	0	0.0%	0	0.0%	0	0.0%	0	0.0%	0	
Cardiff, CF10 5BZ Cardiff Bay Retail Park, Cardiff, CF11 0JR	0.7%	2	3.2%	1	0.0%	0	0.0%	0	0.0%	0	4.2%	1	
Cardiff City Centre Cardiff Trade Park, Hadfield	37.3% 0.0%	113 0	31.1% 0.0%	10 0	22.9% 0.0%	12 0	42.9% 0.0%	76 0	36.4% 0.0%	5 0	35.1% 0.0%	10 0	
Road, Cardiff, CF11 8AQ Church Village Centre, CF38 1PY	0.0%	0	0.0%	0	0.0%	0	0.0%	0	0.0%	0	0.0%	0	
City Link Retail Park, Cardiff, CF24 1PQ	0.4%	1	0.0%	0	0.0%	0	0.7%	1	0.0%	0	0.0%	0	
Clifton Pharmacy, Clifton	0.0%	0	0.0%	0	0.0%	0	0.0%	0	0.0%	0	0.0%	0	
Street, Cardiff, CF24 1PW Co-Op Food, Cardiff Road, Creigiau, Cardiff, CF15	0.0%	0	0.0%	0	0.0%	0	0.0%	0	0.0%	0	0.0%	0	
9NL Costco, Capital Retail Park, Leckwith Road, Cardiff,	0.0%	0	0.0%	0	0.0%	0	0.0%	0	0.0%	0	0.0%	0	
CF11 8EG Dunelm, Cardiff Road, Upper Boat Road, Pontypridd, CF37 5BP	0.0%	0	0.0%	0	0.0%	0	0.0%	0	0.0%	0	0.0%	0	

Weighted:	for Nexus Planning											
	Total		Zone 1		Zone 2	Zone 3		Zone 4		Zone 5		
Farmfoods, Midway Retail Park, Pontypridd, CF37	0.0%	0	0.0%	0	0.0%	0	0.0%	0	0.0%	0	0.0%	0
5BL FW Homestores, Hadfield	0.0%	0	0.0%	0	0.0%	0	0.0%	0	0.0%	0	0.0%	0
Road, Cardiff, CF11 8AQ Glamorgan Vale Retail Park,	1.5%	4	0.0%	0	0.0%	0	2.5%	4	0.0%	0	0.0%	0
Llantrisant, CF72 8RP Grangetown Local Centre,	0.0%	0	0.0%	0	0.0%	0	0.0%	0	0.0%	0	0.0%	0
Cardiff, CF11 8NN Home Bargains, Cardiff Bay Retail Park, Ferry Road,	0.0%	0	0.0%	0	0.0%	0	0.0%	0	0.0%	0	0.0%	0
Cardiff, CF11 0JR Home Bargains, Cowbridge Road East, Canton, Cardiff, CF11 9AH (Near Boots and Greggs)	0.4%	1	0.0%	0	0.0%	0	0.7%	1	0.0%	0	0.0%	0
Iceland, Cardiff Bay Retail Park, Ferry Road, Cardiff, CF11 0JR	0.0%	0	0.0%	0	0.0%	0	0.0%	0	0.0%	0	0.0%	0
IKEA, Ferry Road, Cardiff, CF11 0XR	0.0%	0	0.0%	0	0.0%	0	0.0%	0	0.0%	0	0.0%	0
Leckwith Village Centre, CF11 8AZ	0.0%	0	0.0%	0	0.0%	0	0.0%	0	0.0%	0	0.0%	0
Leekes, Cowbridge Road, Talbot Green, Pontyclun, CF72 8XU	0.0%	0	0.0%	0	0.0%	0	0.0%	0	0.0%	0	0.0%	0
Lidl, Cardiff Bay Retail Park, Ferry Road, Cardiff, CF11 0JR	0.0%	0	0.0%	0	0.0%	0	0.0%	0	0.0%	0	0.0%	0
Lidl, Leckwith Road, Cardiff, CF11 8AZ	0.0%	0	0.0%	0	0.0%	0	0.0%	0	0.0%	0	0.0%	0
Llantrisant Town Centre	0.0%	0	0.0%	0	0.0%	0	0.0%	0	0.0%	0	0.0%	0
Lord & Butler, The Old Warehouse, Cardiff, CF11 8TT	0.0%	0	0.0%	0	0.0%	0	0.0%	0	0.0%	0	0.0%	0
Market, Portmanmoor Road, Cardiff, CF24 5HB	0.1%	0	0.9%	0	0.0%	0	0.0%	0	0.0%	0	0.0%	0
Marks and Spencer (M&S), Queen Street, St Davids Centre, Cardiff, CF10 2XG	0.8%	3	0.0%	0	0.0%	0	1.4%	3	0.0%	0	0.0%	0
Marks and Spencer (M&S), Talbot Green Shopping Park, Talbot Green, CF72 8RB	1.6%	5	0.0%	0	6.7%	3	0.7%	1	0.7%	0	0.0%	0
Midway Retail Park, Pontypridd, CF37 5BL	0.0%	0	0.0%	0	0.0%	0	0.0%	0	0.0%	0	0.0%	0
Morganstown Village Centre, CF15 8LE	0.0%	0	0.0%	0	0.0%	0	0.0%	0	0.0%	0	0.0%	0
Morrisons Superstore, Cardiff Bay, Cardiff, CF11 0JP	0.1%	0	0.0%	0	0.0%	0	0.0%	0	0.0%	0	0.6%	0
Ninian Park Local Centre, Cardiff, CF11 8ES	0.0%	0	0.0%	0	0.0%	0	0.0%	0	0.0%	0	0.0%	0
Peacocks, Albany Road, Cardiff, CF24 3LL	1.2%	4	0.0%	0	0.0%	0	2.0%	4	0.0%	0	0.0%	0
Pontcanna Local Centre, Cardiff, CF11 9ND	0.0%	0	0.0%	0	0.0%	0	0.0%	0	0.0%	0	0.0%	0
Radyr Local Centre, Cardiff	0.0%	0	0.0%	0	0.0%	0	0.0%	0	0.0%	0	0.0%	0
Sainsbury's Superstore, Queen Street, Cardiff, CF10 2BJ	0.0%	0	0.0%	0	0.0%	0	0.0%	0	0.0%	0	0.0%	0
Savers, Albany Road, Cardiff, CF24 3LH	0.0%	0	0.0%	0	0.0%	0	0.0%	0	0.0%	0	0.0%	0
Screwfix, Main Avenue, Pontypridd, CF37 5UD	0.0%	0	0.0%	0	0.0%	0	0.0%	0	0.0%	0	0.0%	0
Screwfix, Penarth Road, Cardiff, CF11 8TU	0.0%	0	0.0%	0	0.0%	0	0.0%	0	0.0%	0	0.0%	0
Selco Builders Warehouse, Glynstell Close, Hadfield Road, Cardiff, CF11 8EY	0.0%	0	0.0%	0	0.0%	0	0.0%	0	0.0%	0	0.0%	0
Sheppards Pharmacy, Commercial Street, Beddau, Pontypridd, CF38	0.0%	0	0.0%	0	0.0%	0	0.0%	0	0.0%	0	0.0%	0

Weighted:			Februa	ry 2023									
	Total		Zone 1		Zone 2		Zone 3		Zone 4		Zone 5		
2DB													
Sheppards Pharmacy, Dyffryn Road, Rhydyfelin, Pontypridd, CF37 5RW	0.0%	0	0.0%	0	0.0%	0	0.0%	0	0.0%	0	0.0%	0	
Talbot Green Shopping Park, Talbot Green, Pontyclun, CF72 8LW	8.5%	26	0.0%	0	15.5%	8	9.9%	18	0.0%	0	0.0%	0	
Talbot Green Town Centre	0.0%	0	0.0%	0	0.0%	0	0.0%	0	0.0%	0	0.0%	0	
Tesco Extra, Gelli-Hirion Industrial Estate, Pontypridd, CF37 5SN	0.8%	3	0.0%	0	0.0%	0	1.4%	3	0.0%	0	0.0%	0	
Tesco Extra, Green Park, Talbot Green, Pontyclun, CF72 8RB	2.2%	7	0.0%	0	1.6%	1	3.2%	6	0.0%	0	0.0%	0	
The Pumping Station, Penarth Road, Cardiff,	0.0%	0	0.0%	0	0.0%	0	0.0%	0	0.0%	0	0.0%	0	
CF11 8TT Tongwynlais Pharmacy, Merthyr Road, Cardiff,	0.0%	0	0.0%	0	0.0%	0	0.0%	0	0.0%	0	0.0%	0	
CF15 7LF Toolstation, Sloper Road, Cardiff, CF11 8AB	0.0%	0	0.0%	0	0.0%	0	0.0%	0	0.0%	0	0.0%	0	
Treforest Village Centre, CF37 1SN	0.0%	0	0.0%	0	0.0%	0	0.0%	0	0.0%	0	0.0%	0	
Vale Retail Park, A473, Pontyclun, CF72 8PZ	1.6%	5	0.0%	0	0.9%	0	2.5%	4	0.0%	0	0.0%	0	
Well Pharmacy, Church Road, Tonteg, CF38 1EG	0.0%	0	0.0%	0	0.0%	0	0.0%	0	0.0%	0	0.0%	0	
Well Pharmacy, Station Road, Radyr, Cardiff, CF15 8AA	0.0%	0	0.0%	0	0.0%	0	0.0%	0	0.0%	0	0.0%	0	
Whitchurch Local Centre, Cardiff, CF14 1DA	0.4%	1	0.0%	0	0.0%	0	0.7%	1	0.0%	0	0.0%	0	
Woodland Walk, Heol Creigiau, Pontypridd, CF38 1BG Zone 4	0.0%	0	0.0%	0	0.0%	0	0.0%	0	0.0%	0	0.0%	0	
Chase Living, A48, Cowbridge, CF71 7DT	0.0%	0	0.0%	0	0.0%	0	0.0%	0	0.0%	0	0.0%	0	
Co-Op Food, Boverton Road, Llantwit Major,	0.0%	0	0.0%	0	0.0%	0	0.0%	0	0.0%	0	0.0%	0	
CF61 1XA Co-Op Food, Gileston Road, St. Athan, Barry, CF62 4PZ	0.0%	0	0.0%	0	0.0%	0	0.0%	0	0.0%	0	0.0%	0	
Cowbridge Town Centre	1.3%	4	6.4%	2	1.6%	1	0.0%	0	7.7%	1	0.0%	0	
Cross Farm Nursery, Cowbridge, CF71 7RN Llandow Trading Estate,	0.0%	0	0.0%	0	0.0%	0	0.0%	0	0.0%	0	0.0%	0	
Llandow, Cowbridge, CF71 7PB													
Llantwit Major Town Centre Londis, Rectory Road, St Athan, CF62 4PF	0.1% 0.0%	0	0.0% 0.0%	0	0.0% 0.0%	0	0.0% 0.0%	0	2.4% 0.0%	0	0.0% 0.0%	0	
St Athan Village Centre The Place for Homes	0.0% 0.0%	0 0	0.0% 0.0%	0	0.0% 0.0%	0	0.0% 0.0%	0 0	0.0% 0.0%	0	0.0% 0.0%	0 0	
Furniture Store, Sutton Road, Llandow, CF71 7PA													
Waitrose, Birds Lane, Cowbridge, CF71 7AG Zone 5	0.0%	0	0.0%	0	0.0%	0	0.0%	0	0.0%	0	0.0%	0	
Brynawel Fuchsia & Garden Centre, Sully Road, Dinas Powys, Penarth, CF64 2TR	0.0%	0	0.0%	0	0.0%	0	0.0%	0	0.0%	0	0.0%	0	
Cogan Local Centre, Penarth, CF64 2LD	0.0%	0	0.0%	0	0.0%	0	0.0%	0	0.0%	0	0.0%	0	
Dinas Powys Town Centre, CF64 4AA	0.0%	0	0.0%	0	0.0%	0	0.0%	0	0.0%	0	0.0%	0	
Ivor Owen Pharmacy, Cornerswell Road, Penarth, CF64 2UW	0.0%	0	0.0%	0	0.0%	0	0.0%	0	0.0%	0	0.0%	0	
Penarth Town Centre	1.6%	5	1.8%	1	0.0%	0	0.0%	0	0.0%	0	14.6%	4	

Weighted:					for	Ne	xus P	lan	ning			
	Total		Zone 1		Zone 2		Zone 3		Zone 4		Zone 5	
Stanwell Road Local Centre,	0.0%	0	0.0%	0	0.0%	0	0.0%	0	0.0%	0	0.0%	0
Penarth, CF64 3LQ Sully Village Centre, CF64	0.0%	0	0.0%	0	0.0%	0	0.0%	0	0.0%	0	0.0%	0
5SL Tesco Superstore, Terra Nova Way, Penarth, CF64 1SA	0.0%	0	0.0%	0	0.0%	0	0.0%	0	0.0%	0	0.0%	0
Outside Survey Area												
Abergavenny Town Centre, NP7 5SD	0.7%	2	0.0%	0	0.0%	0	1.3%	2	0.0%	0	0.0%	0
Aldi, Batchelor Road, Gabalfa, Cardiff, CF14 3AX	0.0%	0	0.0%	0	0.0%	0	0.0%	0	0.0%	0	0.0%	0
Aldi, Caerphilly Road, Cardiff, CF14 4QF	0.0%	0	0.0%	0	0.0%	0	0.0%	0	0.0%	0	0.0%	0
Aldi, Dartington Drive, Pontprennau, Cardiff, CF23 8SQ	0.0%	0	0.0%	0	0.0%	0	0.0%	0	0.0%	0	0.0%	0
Aldi, Treseder Way, Cardiff, CF5 5NU	0.0%	0	0.0%	0	0.0%	0	0.0%	0	0.0%	0	0.0%	0
Argos, Colchester Avenue, Pen-y-lan, Cardiff, CF23 9XN	0.0%	0	0.0%	0	0.0%	0	0.0%	0	0.0%	0	0.0%	0
Argos, Ynysangharad Road, Pontypridd, CF37 4DA	0.0%	0	0.0%	0	0.0%	0	0.0%	0	0.0%	0	0.0%	0
Asda, Castle Street, Maesteg, CF34 9UN	0.0%	0	0.0%	0	0.0%	0	0.0%	0	0.0%	0	0.0%	0
Asda, Dering Road, Pontprennau, Cardiff, CF23 8NL	0.0%	0	0.0%	0	0.0%	0	0.0%	0	0.0%	0	0.0%	0
Asda, Pontygwindy Road, Caerphilly, CF83 3SX	0.7%	2	0.0%	0	0.0%	0	1.3%	2	0.0%	0	0.0%	0
Asda, Pyle Industrial Estate, Pyle, Bridgend, CF33 6BU	0.2%	0	0.0%	0	0.9%	0	0.0%	0	0.0%	0	0.0%	0
Asda, Riverside Retail Park, Aberdare, CF44 0AH	0.0%	0	0.0%	0	0.0%	0	0.0%	0	0.0%	0	0.0%	0
B&M, Ashbourn Way, Llanishen, Cardiff, CF14	0.0%	0	0.0%	0	0.0%	0	0.0%	0	0.0%	0	0.0%	0
5EB B&M, John Street, Porthcawl, CF36 3BA	0.0%	0	0.0%	0	0.0%	0	0.0%	0	0.0%	0	0.0%	0
B&M, Western Avenue Retail Park, Cardiff, CF14	0.0%	0	0.0%	0	0.0%	0	0.0%	0	0.0%	0	0.0%	0
3AT B&Q, Cowbridge Road West, Culverhouse Cross,	0.0%	0	0.0%	0	0.0%	0	0.0%	0	0.0%	0	0.0%	0
Cardiff, CF5 5TG B&Q, Dering Road, Pontprennau, Cardiff,	0.0%	0	0.0%	0	0.0%	0	0.0%	0	0.0%	0	0.0%	0
CF23 8NL B&Q, Gallagher Retail Park,	0.0%	0	0.0%	0	0.0%	0	0.0%	0	0.0%	0	0.0%	0
Caerphilly, CF83 3NL B&Q, Ynysangharad Road,	0.0%	0	0.0%	0	0.0%	0	0.0%	0	0.0%	0	0.0%	0
Pontypridd, CF37 4DA Barnstaple Town Centre,	0.0%	0	0.0%	0	0.0%	0	0.0%	0	0.0%	0	0.0%	0
EX31 1HG Bath City Centre, BA1 1UG	0.0%	0	0.0%	0	0.0%	0	0.0%	0	0.0%	0	0.0%	0
Boots, Heath Park Way,	0.0%	0	0.0%	0	0.0%	0	0.0%	0	0.0%	0	0.0%	0
Cardiff, CF14 4XW Bristol City Centre, BS1	0.5%	2	5.0%	2	0.0%	0	0.0%	0	0.0%	0	0.0%	0
1QW British Heart Foundation	0.0%	0	0.0%	0	0.0%	0	0.0%	0	0.0%	0	0.0%	0
Furniture & Electrical, Wimborne Road,												
Bournemouth, BH9 2EY Brown Lennox Retail Park, Ynysangharad Road,	0.0%	0	0.0%	0	0.0%	0	0.0%	0	0.0%	0	0.0%	0
Pontypridd, CF37 4DA Caerphilly Town Centre	0.4%	1	0.0%	0	0.0%	0	0.7%	1	0.0%	0	0.0%	0
Caerphiliy Town Centre Canton Local Centre, Cardiff, CF5 1QY	0.4%	0	0.0%	0	0.0%	0	0.7%	0	0.0%	0	0.0%	0
Cardiff Garden Centre, Newport Road, St. Mellons, Cardiff, CF3	0.0%	0	0.0%	0	0.0%	0	0.0%	0	0.0%	0	0.0%	0

Weighted:					for	Ne	xus P	lan	ning			
	Total		Zone 1		Zone 2	2	Zone 3	3	Zone 4		Zone 5	
2WJ												
Cardiff Gate Retail Park, Dering Road, Pontprennau, Cardiff, CF23 8NL	0.1%	0	0.9%	0	0.0%	0	0.0%	0	0.0%	0	0.0%	0
Cardiff Lifestyle Shopping Park, Llanishen, Cardiff, CF14 5DY	0.0%	0	0.0%	0	0.0%	0	0.0%	0	0.0%	0	0.0%	0
Carpet Castle, Nantgarw Road, Caerphilly, CF83 1BW	0.0%	0	0.0%	0	0.0%	0	0.0%	0	0.0%	0	0.0%	0
Central London / West End, WC2E 9JT	0.1%	0	0.0%	0	0.0%	0	0.0%	0	0.0%	0	0.6%	0
Cirencester Town Centre, GL7 1QA	0.0%	0	0.0%	0	0.0%	0	0.0%	0	0.0%	0	0.0%	0
Cribbs Causeway, Kessels Road, Patchway, Bristol, BS34 5DG	0.2%	1	1.6%	1	0.0%	0	0.0%	0	0.0%	0	0.0%	0
Currys, Newport Road, Cardiff, CF23 9AD	0.0%	0	0.0%	0	0.0%	0	0.0%	0	0.0%	0	0.0%	0
Cwmbran Town Centre, NP44 1PL	0.0%	0	0.0%	0	0.0%	0	0.0%	0	0.0%	0	0.0%	0
Cyfarthfa Retail Park, Merthyr Tydfil, CF48 1HY	0.0%	0	0.0%	0	0.0%	0	0.0%	0	0.0%	0	0.0%	0
District Shopping Centre, Excalibur Drive, Llanishen, Cardiff, CF14	0.0%	0	0.0%	0	0.0%	0	0.0%	0	0.0%	0	0.0%	0
9BB Dobbies Garden Centre, Siemens Way, Bon-y-maen, Swansea, SA7 9FT	0.0%	0	0.0%	0	0.0%	0	0.0%	0	0.0%	0	0.0%	0
Dragon Retail Park, Newport Road, Cardiff, CF23 9AD	0.0%	0	0.0%	0	0.0%	0	0.0%	0	0.0%	0	0.0%	0
Dunelm, Spytty Road,	0.0%	0	0.0%	0	0.0%	0	0.0%	0	0.0%	0	0.0%	0
Newport, NP19 4QT Ely Local Centre, Cardiff, CF5 4LL	0.0%	0	0.0%	0	0.0%	0	0.0%	0	0.0%	0	0.0%	0
Farmfoods, Cymmer Road, Porth, CF39 9BL	0.0%	0	0.0%	0	0.0%	0	0.0%	0	0.0%	0	0.0%	0
Farmfoods, Pentwyn Road, Cardiff, CF23 7XH	0.0%	0	0.0%	0	0.0%	0	0.0%	0	0.0%	0	0.0%	0
Farmfoods, Treseder Way,	0.0%	0	0.0%	0	0.0%	0	0.0%	0	0.0%	0	0.0%	0
Ely, Cardiff, CF5 5NU Fforestfach Retail Park, Pontardulais Road, Cadle, Fforest-fach, Swansea,	0.0%	0	0.0%	0	0.0%	0	0.0%	0	0.0%	0	0.0%	0
SA5 4BA Gallagher Retail Park, Parc Pontypandy, Caerphilly,	0.0%	0	0.0%	0	0.0%	0	0.0%	0	0.0%	0	0.0%	0
CF83 3GX Go Outdoors, Newport Road,	0.0%	0	0.0%	0	0.0%	0	0.0%	0	0.0%	0	0.0%	0
Cardiff, CF23 9AE Heathrow Airport, Longford,	0.0%	0	0.0%	0	0.0%	0	0.0%	0	0.0%	0	0.0%	0
London, TW6 1AH Home Bargains, Cowbridge Road West, Cardiff, CF5 5TD (Near Fitspace Gym	0.0%	0	0.0%	0	0.0%	0	0.0%	0	0.0%	0	0.0%	0
abnd Domino's Pizza) Home Bargains, Pontygwindy Road, Caerphilly, CF83 3HF	0.0%	0	0.0%	0	0.0%	0	0.0%	0	0.0%	0	0.0%	0
Iceland, Cowbridge Road East, Canon, Cardiff, CF5 1GW	0.0%	0	0.0%	0	0.0%	0	0.0%	0	0.0%	0	0.0%	0
In Stitches, New Road, Porthcawl, CF36 5DL	0.0%	0	0.0%	0	0.0%	0	0.0%	0	0.0%	0	0.0%	0
Kenfig Hill Village Centre, CF33 6DL	0.0%	0	0.0%	0	0.0%	0	0.0%	0	0.0%	0	0.0%	0
Kingston upon Thames Town Centre, KT1 1QY	0.1%	0	0.0%	0	0.0%	0	0.0%	0	0.0%	0	0.6%	0
Lidl, Colchester Avenue, Cardiff, CF23 9AN	0.0%	0	0.0%	0	0.0%	0	0.0%	0	0.0%	0	0.0%	0

Weighted:					for	Ne	exus P	lar	nning			February 2
	Total		Zone 1		Zone 2		Zone 3		Zone 4		Zone 5	
Lidl, Cowbridge Road West,	0.0%	0	0.0%	0	0.0%	0	0.0%	0	0.0%	0	0.0%	0
Cardiff, CF5 5TD Lidl, Station Road, Cardiff,	0.0%	0	0.0%	0	0.0%	0	0.0%	0	0.0%	0	0.0%	0
CF14 2FB Llandaff North Local Centre,	0.0%	0	0.0%	0	0.0%	0	0.0%	0	0.0%	0	0.0%	0
Cardiff, CF14 2LU Lloyds Pharmacy, Pisgah Street, Kenfig Hill, CF33 6BY	0.0%	0	0.0%	0	0.0%	0	0.0%	0	0.0%	0	0.0%	0
Lloys Pharmacy, Ton-Y-Felin Road, Caerphilly, CF83 1PA	0.0%	0	0.0%	0	0.0%	0	0.0%	0	0.0%	0	0.0%	0
Lowestoft Town Centre, NR32 1JB	0.0%	0	0.0%	0	0.0%	0	0.0%	0	0.0%	0	0.0%	0
Marks and Spencer (M&S), Avenue Retail Park, Rhymney River Bridge	0.0%	0	0.0%	0	0.0%	0	0.0%	0	0.0%	0	0.0%	0
Road, Cardiff, CF23 9AF Merthyr Tydfil Town Centre, CF47 8AP	0.0%	0	0.0%	0	0.0%	0	0.0%	0	0.0%	0	0.0%	0
Mind, Cowbridge Road East, Cardiff, CF5 1HD	0.0%	0	0.0%	0	0.0%	0	0.0%	0	0.0%	0	0.0%	0
Morrisons Superstore, Castle Court, Caerphilly, CF83 1XP	0.0%	0	0.0%	0	0.0%	0	0.0%	0	0.0%	0	0.0%	0
Morrisons Superstore, Newport Road, Pen-y-lan, Cardiff, CF23 9UF	0.0%	0	0.0%	0	0.0%	0	0.0%	0	0.0%	0	0.0%	0
Morrisons Superstore, Ty-Glas Road, Llanishen, Cardiff, CF14 5EP	0.0%	0	0.0%	0	0.0%	0	0.0%	0	0.0%	0	0.0%	0
Neath Town Centre	0.0%	0	0.0%	0	0.0%	0	0.0%	0	0.0%	0	0.0%	0
Nottage Village Centre Oxford City Centre, OX1	0.0% 0.2%	0	0.0% 0.0%	0	0.0% 0.9%	0	0.0% 0.0%	0	0.0% 0.0%	0	0.0% 0.0%	0
3JE Pembroke Dock Town Centre	0.0%	0	0.0%	0	0.0%	0	0.0%	0	0.0%	0	0.0%	0
Pontardawe Town Centre, SA8 4EB	0.0%	0	0.0%	0	0.0%	0	0.0%	0	0.0%	0	0.0%	0
Pontycymmer Village Centre, CF32 8NW	0.8%	2	0.0%	0	4.8%	2	0.0%	0	0.0%	0	0.0%	0
Pontypridd Town Centre	0.8%	3	0.0%	0	0.0%	0	1.4%	3	0.0%	0	0.0%	0
Port Talbot Town Centre Porth Town Centre, CF39	0.0% 0.0%	0	0.0% 0.0%	0	0.0% 0.0%	0	0.0% 0.0%	0	0.0% 0.0%	0	0.0% 0.0%	0
9PU Porthcawl Town Centre	0.2%	1	0.0%	0	0.9%	0	0.0%	0	0.7%	0	0.0%	0
Portsmouth City Centre, PO1 4RL	0.0%	0	0.0%	0	0.0%	0	0.0%	0	0.7%	0	0.0%	0
Pyle Garden Centre, Heol Mostyn, Pyle, Bridgend, CF33 6BJ	0.0%	0	0.0%	0	0.0%	0	0.0%	0	0.0%	0	0.0%	0
Raglan Garden Centre, Abergavenny Road, Raglan, Usk, NP15 2BH	0.0%	0	0.0%	0	0.0%	0	0.0%	0	0.0%	0	0.0%	0
Ross on Wye Town Centre	0.0%	0	0.0%	0	0.0%	0	0.0%	0	0.0%	0	0.0%	0
Sainsbury's Superstore, Brown Lennox Retail Park, Pontypridd, CF37	0.0%	0	0.0%	0	0.0%	0	0.0%	0	0.0%	0	0.0%	0
4DA Sainsbury's Superstore,	0.0%	0	0.0%	0	0.0%	0	0.0%	0	0.0%	0	0.0%	0
Colchester Avenue, Penylan, Cardiff, CF23 9XN		7		~		~		~		~		
Sainsbury's Superstore, District Shopping Centre, Excalibur Drive, Thornhill, Llanishen, Cardiff, CF14 9BB	0.4%	1	0.0%	0	0.0%	0	0.7%	1	0.0%	0	0.0%	0
Seager Retail Park, Newport Road, Cardiff, CF23 9AA	0.0%	0	0.0%	0	0.0%	0	0.0%	0	0.0%	0	0.0%	0
SofaSofa, Viaduct Works, Crumlin, Newport, NP11 3PL	0.0%	0	0.0%	0	0.0%	0	0.0%	0	0.0%	0	0.0%	0
Sunnyside Nursery,	0.0%	0	0.0%	0	0.0%	0	0.0%	0	0.0%	0	0.0%	0

									- 0			
	Total	l	Zone 1	1	Zone 2		Zone :	3	Zone 4	ı	Zone 5	
Chepstow Road, Langstone, NP18 2JN												
Swansea City Centre	0.4%	1	0.0%	0	0.0%	0	0.7%	1	0.0%	0	0.0%	0
Swansea Enterprise Park,	0.4%	0	0.0%	0	0.0%	0	0.7%	0	0.0%	0	0.0%	0
Llansamlet, Swansea, SA7	0.070	U	0.070	Ü	0.070	U	0.070	U	0.070	Ü	0.070	O .
9RG												
Tesco Extra, Excelsior Road,	0.8%	3	0.0%	0	0.0%	0	1.4%	3	0.0%	0	0.0%	0
Cardiff, CF14 3AT												
Tesco Superstore,	0.0%	0	0.0%	0	0.0%	0	0.0%	0	0.0%	0	0.0%	0
Crickhowell Road, St.												
Mellons, Cardiff, CF3 0EF												
Tesco Superstore, Crossways	0.0%	0	0.0%	0	0.0%	0	0.0%	0	0.0%	0	0.0%	0
Retail Park, Parc												
Pontypandy, Caerphilly,												
CF83 3NL	0.00/		0.00/		0.00/		0.00/		0.004		0.004	
Tesco Superstore, Depot	0.0%	0	0.0%	0	0.0%	0	0.0%	0	0.0%	0	0.0%	0
Road, Aberdare, CF44												
8DL The Avenue Beteil Bods	0.00/	0	0.00/	0	0.00/	0	0.00/	0	0.00/	0	0.00/	0
The Avenue Retail Park, Newport Road, Cardiff,	0.0%	0	0.0%	U	0.0%	0	0.0%	0	0.0%	0	0.0%	0
CF23 9AE												
Trago Mills, Swansea Road,	0.0%	0	0.0%	0	0.0%	0	0.0%	0	0.0%	0	0.0%	0
Merthyr Tydfil, CF48 1HT	0.070	U	0.070	Ü	0.070	U	0.070	U	0.070	Ü	0.070	O .
Tredz Bikes, Enterprise Park,	0.0%	0	0.0%	0	0.0%	0	0.0%	0	0.0%	0	0.0%	0
Castell Close, Llansamlet,												
Swansea, SA7 9FH												
Waitrose, Croescadarn	0.0%	0	0.0%	0	0.0%	0	0.0%	0	0.0%	0	0.0%	0
Close, Pontprennau,												
Cardiff, CF23 8AN												
Wickes, Dragon Retail Park,	0.0%	0	0.0%	0	0.0%	0	0.0%	0	0.0%	0	0.0%	0
Newport Road, Cardiff,												
CF23 9AD												
Wilko, Colchester Avenue,	0.0%	0	0.0%	0	0.0%	0	0.0%	0	0.0%	0	0.0%	0
Pen-y-lan, Cardiff, CF23												
9AN												
Others	0.00/	0	0.00/	0	0.00/		0.00/	0	0.00/	0	0.00/	
Other	0.0%	0	0.0%	0	0.0%	0	0.0%	0	0.0%	0	0.0%	0
Abroad Internet / delivery	0.0% 0.0%	0	0.0% 0.0%	0	0.0% 0.0%	0	0.0% 0.0%	0	0.0% 0.0%	0	0.0% 0.0%	0
(Don't do this type of	0.0%	0	0.0%	0	0.0%	0	0.0%	0	0.0%	0	0.0%	0
shopping)	0.070	U	0.070	U	0.070	U	0.070	U	0.070	U	0.070	U
(Don't know / can't	0.0%	0	0.0%	0	0.0%	0	0.0%	0	0.0%	0	0.0%	0
remember)	0.070	Ü	0.070	U	0.070	Ü	0.070	U	0.070	U	0.070	•
,		202		22		50		170		12		20
Weighted base:		302		32		52 56		178		13 58		28 81
Sample:		318		60		56		63		38		01

	Total		Zone 1	:	Zone 2	2	Zone 3	3	Zone 4	1	Zone 5	5
Q11 Where did you last b	uy books	s, sta	ationery,	CDs	, DVDs?							
Zone 1												
Aldi, Brooklands Retail Park, Culverhouse Cross, Cardiff, CF5 6XW	0.0%	0	0.0%	0	0.0%	0	0.0%	0	0.0%	0	0.0%	0
Asda, Ffordd Y Mileniwm, Barry, CF62 5AT	1.0%	2	10.1%	1	0.0%	0	0.0%	0	5.7%	0	1.2%	0
B&M, Port Road, Culverhouse Cross, Cardiff, CF5 6XW	0.0%	0	0.0%	0	0.0%	0	0.0%	0	0.0%	0	0.0%	0
B&M, Waterfront Retail Park, Barry, CF63 4BA	0.0%	0	0.0%	0	0.0%	0	0.0%	0	0.0%	0	0.0%	0
Barry Town Centre Boots, Holton Road, Barry,	2.4% 0.0%	5 0	27.0% 0.0%	3 0	0.0% 0.0%	0 0	0.0% 0.0%	0 0	5.7% 0.0%	$0 \\ 0$	6.4% 0.0%	1 0
CF63 4SW Briscombe Retail Park,	0.0%	0	0.0%	0	0.0%	0	0.0%	0	0.0%	0	0.0%	0
Barry, CF63 2QW BUYology, Ty Verlon Industrial Estate, Cardiff	0.0%	0	0.0%	0	0.0%	0	0.0%	0	0.0%	0	0.0%	0
Road, Barry, CF63 2BE Culverhouse Cross / Brooklands Retail Park,	0.0%	0	0.0%	0	0.0%	0	0.0%	0	0.0%	0	0.0%	0
Cardiff, CF5 6YZ Daniel Street Local Centre,	0.0%	0	0.0%	0	0.0%	0	0.0%	0	0.0%	0	0.0%	0
Barry, CF63 1QW Evans Pharmacy, Park	0.0%	0	0.0%	0	0.0%	0	0.0%	0	0.0%	0	0.0%	0
Cresent, Barry, CF62 6HD Halfords, Heol Ceiniog,	0.0%	0	0.0%	0	0.0%	0	0.0%	0	0.0%	0	0.0%	0
Barry, CF63 4BA Holton Road Local Centre,	0.1%	0	2.2%	0	0.0%	0	0.0%	0	0.0%	0	0.0%	0
Barry, CF63 4SW Home Bargains, Palmerston	0.0%	0	0.0%	0	0.0%	0	0.0%	0	0.0%	0	0.0%	0
Road, Barry, CF63 2PE Home Bargains, Thompson	0.0%	0	0.0%	0	0.0%	0	0.0%	0	0.0%	0	0.0%	0
Street, Barry, CF63 4JN Howdens, Cardiff Road,	0.0%	0	0.0%	0	0.0%	0	0.0%	0	0.0%	0	0.0%	0
Barry, CF63 2PQ celand, Holton Road, Barry,	0.0%	0	0.0%	0	0.0%	0	0.0%	0	0.0%	0	0.0%	0
CF63 4HP celand, Palmerston Road,	0.0%	0	0.0%	0	0.0%	0	0.0%	0	0.0%	0	0.0%	0
Barry, CF63 2PE Lidl, Cennin Pedr, Barry,	0.3%	1	0.0%	0	0.0%	0	0.0%	0	0.0%	0	4.1%	1
CF63 1BP Marks and Spencer (M&S), Copthorne Way, Culverhouse Cross,	0.0%	0	0.0%	0	0.0%	0	0.0%	0	0.0%	0	0.0%	0
Cardiff, CF5 6YZ Morrisons Superstore, Penny	0.0%	0	0.0%	0	0.0%	0	0.0%	0	0.0%	0	0.0%	0
Way, Barry, CF63 4BA MW Phillips Chemists, Barry Road, Barry, CF63	0.0%	0	0.0%	0	0.0%	0	0.0%	0	0.0%	0	0.0%	0
1BA Pughs Garden Village, Port Road, Wenvoe, Cardiff,	0.0%	0	0.0%	0	0.0%	0	0.0%	0	1.1%	0	0.0%	0
CF5 6AD Rhoose Pharmacy, Fontygary Road, Rhoose,	0.0%	0	0.0%	0	0.0%	0	0.0%	0	0.0%	0	0.0%	0
CF62 3DT Rhoose Village Centre	0.0%	0	0.0%	0	0.0%	0	0.0%	0	0.0%	0	0.0%	0
Screwfix, LDS House, TY Verlon Industrial Estate, Barry, CF63 2BE	0.0%	0	0.0%	0	0.0%	0	0.0%	0	0.0%	0	0.0%	0
St. Brides Pharmacy, Ramsey Road, Barry, CF62 9DN	0.0%	0	0.0%	0	0.0%	0	0.0%	0	0.0%	0	0.0%	0
Tesco Extra, Culverhouse Cross, Cardiff, CF5 6XQ	1.3%	2	15.8%	2	0.0%	0	0.0%	0	3.8%	0	1.2%	0
Tesco Superstore, Stirling Road, Colcot, Barry, CF62 8NX	0.4%	1	6.2%	1	0.0%	0	0.0%	0	0.0%	0	0.0%	0
Toolstation, Ty Verlon Industrial Estate, Cardiff	0.0%	0	0.0%	0	0.0%	0	0.0%	0	0.0%	0	0.0%	0

Weighted:					ior	Ne	exus P	'lar	ınıng			
	Total		Zone 1		Zone 2		Zone 3		Zone 4		Zone 5	
Road, Barry, CF63 2BE												
Ty Verlon Industrial Estate, Cardiff Road, Barry, CF63 2BE	0.0%	0	0.0%	0	0.0%	0	0.0%	0	0.0%	0	0.0%	0
Valegate Retail Park, Copthorne Way, Culverhouse Cross,	0.0%	0	0.0%	0	0.0%	0	0.0%	0	0.0%	0	0.0%	0
Cardiff, CF5 6EH Waterfront Retail Park, Heol	0.0%	0	0.0%	0	0.0%	0	0.0%	0	0.0%	0	0.0%	0
Ceiniog, Barry, CF63 4BA West Quay Medical Centre, Hood Road, Barry, CF62 5QN	0.0%	0	0.0%	0	0.0%	0	0.0%	0	0.0%	0	0.0%	0
Zone 2 Aberkenfig Village Centre,	0.0%	0	0.0%	0	0.0%	0	0.0%	0	0.0%	0	0.0%	0
CF32 9BA Aldi, Brackla Street,	0.0%	0	0.0%	0	0.0%	0	0.0%	0	0.0%	0	0.0%	0
Bridgend, CF31 1BZ Asda, Coychurch Road,	0.1%	0	0.0%	0	0.0%	0	0.0%	0	2.9%	0	0.0%	0
Bridgend, CF31 3AG B&M, York Place, Retail Development, Bridgend,	0.2%	0	0.0%	0	0.0%	0	0.0%	0	5.7%	0	0.0%	0
CF31 3XX B&Q, Waterton Retail Park, Royal London Park,	0.0%	0	0.0%	0	0.0%	0	0.0%	0	0.0%	0	0.0%	0
Bridgend, CF31 3TN Bridgend Designer Outlet, Derwen, Bridgend, CF32 9SU	1.4%	3	3.9%	1	5.3%	2	0.0%	0	7.8%	1	0.0%	0
Bridgend Retail Park, Cowbridge Road,	0.2%	0	0.0%	0	1.5%	0	0.0%	0	0.0%	0	0.0%	0
Bridgend, CF31 3XX Bridgend Town Centre Brynmenyn Village Centre,	3.3% 0.2%	6 0	0.0% 0.0%	0	20.4% 1.5%	6 0	0.0% 0.0%	0 0	1.1% 0.0%	0	0.0% 0.0%	0 0
CF32 9LL Coedcae Lane Industrial Estate, Coedcae Lane,	0.0%	0	0.0%	0	0.0%	0	0.0%	0	0.0%	0	0.0%	0
Pontyclun, CF72 9HG Dunelm, Waterton Road, Bridgend, CF31 3XX	0.0%	0	0.0%	0	0.0%	0	0.0%	0	0.0%	0	0.0%	0
Ewenny Garden Centre, Wick Road, Ewenny,	0.0%	0	0.0%	0	0.0%	0	0.0%	0	0.0%	0	0.0%	0
Bridgend, CF35 5AX Ewenny Village Centre	0.0%	0	0.0%	0	0.0%	0	0.0%	0	0.0%	0	0.0%	0
Farmfoods, Pentre Felin Retail Park, Tondu, CF32 9GP	0.0%	0	0.0%	0	0.0%	0	0.0%	0	0.0%	0	0.0%	0
Gilfach Goch Village Centre, CF39 8SP	0.0%	0	0.0%	0	0.0%	0	0.0%	0	0.0%	0	0.0%	0
Hernston Retail Park, Cowbridge Road, Picton Gardens, Bridgend, CF31 3XX	0.0%	0	0.0%	0	0.0%	0	0.0%	0	0.0%	0	0.0%	0
Home Bargains, Bridgend Retail Park, Retail Park, Bypass Road, Picton Close, Bridgend, CF31 3XX	0.0%	0	0.0%	0	0.0%	0	0.0%	0	0.0%	0	0.0%	0
Home Bargains, Bypass Road, Picton Close, Bridgend, CF31 3XX	0.0%	0	0.0%	0	0.0%	0	0.0%	0	0.0%	0	0.0%	0
Home Bargains, Market Street, Bridgend, CF31 1LL	0.4%	1	0.0%	0	2.6%	1	0.0%	0	0.0%	0	0.0%	0
Home Bargains, Pentre Felin Retail Park, Maesteg Road, Bridgend, CF32 9GP	1.5%	3	0.0%	0	8.0%	2	0.0%	0	5.9%	0	0.0%	0
Homebase, Bridgend Retail Park, Cowbridge Road, Bridgend, CF31 3XX	0.0%	0	0.0%	0	0.0%	0	0.0%	0	0.0%	0	0.0%	0
Howdens, Bridgend Industrial Estate, Western Avenue, Bridgend, CF31	0.0%	0	0.0%	0	0.0%	0	0.0%	0	0.0%	0	0.0%	0

Weighted:					for	Ne	xus P	lar	ning			
	Total		Zone 1		Zone 2		Zone 3		Zone 4		Zone 5	5
3RT												
Iceland, Brackla Street Centre, Bridgend, CF31 1DD	0.0%	0	0.0%	0	0.0%	0	0.0%	0	0.0%	0	0.0%	0
Laleston Gardening Club, Parkfields, Pen-y-fai, Bridgend, CF31 4NQ	0.0%	0	0.0%	0	0.0%	0	0.0%	0	0.0%	0	0.0%	0
Lidl, Bridgend Retail Park, Llys Tre Dwr, Bridgend, CF31 3LG	0.0%	0	0.0%	0	0.0%	0	0.0%	0	0.0%	0	0.0%	0
Lidl, Maesteg Road, Tondu, CF32 9DF	0.0%	0	0.0%	0	0.0%	0	0.0%	0	0.0%	0	0.0%	0
Llanharan Village Centre, CF72 9NR	0.4%	1	0.0%	0	2.6%	1	0.0%	0	0.0%	0	0.0%	0
M&S, London Road, Bridgend, CF32 9SU	0.0%	0	0.0%	0	0.0%	0	0.0%	0	0.0%	0	0.0%	0
Marie Curie Charity Shop, The Triangle, Brackla Way, Brackla, Bridgend,	0.2%	0	0.0%	0	1.5%	0	0.0%	0	0.0%	0	0.0%	0
CF31 2LL Parc Plaza Retail Park, Waterton Road, Bridgend,	0.0%	0	0.0%	0	0.0%	0	0.0%	0	0.0%	0	0.0%	0
CF31 3XX Paul Rogers Flooring, Dunraven Business Park, Coychurch Road,	0.0%	0	0.0%	0	0.0%	0	0.0%	0	0.0%	0	0.0%	0
Bridgend, CF31 3AP Pentre Felin Retail Park, Maesteg Road, Bridgend, CF32 9GP	0.0%	0	0.0%	0	0.0%	0	0.0%	0	0.0%	0	0.0%	0
Pencoed Town Centre Picton Court Retail Park,	0.0% 0.0%	0	0.0% 0.0%	0	0.0% 0.0%	0	0.0% 0.0%	0	0.0% 0.0%	0	0.0% 0.0%	0 0
Bridgend, CF31 3XX Pontyclun Town Centre	0.8%	2	0.0%	0	5.3%	2	0.0%	0	0.0%	0	0.0%	0
Sainsbury's Superstore, The Derwen, Bridgend, CF32 9ST	0.0%	0	0.0%	ő	0.0%	0	0.0%	0	0.0%	0	0.0%	0
Samantha B, Wick Road, Ewenny, Bridgend, CF35 5BL	0.0%	0	0.0%	0	0.0%	0	0.0%	0	0.0%	0	0.0%	0
Sarn Village Centre, CF32 9NU	0.0%	0	0.0%	0	0.0%	0	0.0%	0	0.0%	0	0.0%	0
Screwfix, Bridgend Industrial Estate, Bridgend, CF31 3TB	0.0%	0	0.0%	0	0.0%	0	0.0%	0	0.0%	0	0.0%	0
Screwfix, Coedcae Lane Industrial Estate, Coedcae Lane, Pontyclun, CF72 9HG	0.0%	0	0.0%	0	0.0%	0	0.0%	0	0.0%	0	0.0%	0
Spar, Ewenny Road, Bridgend, CF31 3HP	0.2%	0	0.0%	0	1.5%	0	0.0%	0	0.0%	0	0.0%	0
Tesco Express, Cowbridge Road, Pontyclun, CF72 9EE	0.2%	0	0.0%	0	1.5%	0	0.0%	0	0.0%	0	0.0%	0
Tesco Express, Coychurch Road, Pencoed, Bridgend, CF35 5NG	0.0%	0	0.0%	0	0.0%	0	0.0%	0	0.0%	0	0.0%	0
Tesco Extra, Cowbridge Road, Bridgend, CF31 3SQ	1.8%	4	0.0%	0	10.6%	3	0.0%	0	4.0%	0	0.0%	0
Tesco Superstore, Brewery Lane, Bridgend, CF31 4AP	0.2%	0	0.0%	0	0.0%	0	0.0%	0	5.7%	0	0.0%	0
Tonyrefail Village Centre, CF39 8EN	0.0%	0	0.0%	0	0.0%	0	0.0%	0	0.0%	0	0.0%	0
Toolstation, Raven Close, Bridgend Industrial Estate, Bridgend, CF31 3RJ	0.0%	0	0.0%	0	0.0%	0	0.0%	0	0.0%	0	0.0%	0
Waterton Retail Park, Waterton Road, Bridgend, CF31 3TN	0.0%	0	0.0%	0	0.0%	0	0.0%	0	0.0%	0	0.0%	0
Well Pharmacy, Park Lane, Mill Street, Tonyrefail, CF39 8AF	0.0%	0	0.0%	0	0.0%	0	0.0%	0	0.0%	0	0.0%	0

Weighted:					for	Ne	exus I	Plan	ning			
	Total		Zone 1		Zone 2		Zone 3	3	Zone 4		Zone 5	
Well Pharmacy, The Triangle, Brackla,	0.0%	0	0.0%	0	0.0%	0	0.0%	0	0.0%	0	0.0%	0
Bridgend, CF31 2LL Wickes, Crowbridge Road, Waterton Link Centre, Waterton Road, CF31 3XX	0.0%	0	0.0%	0	0.0%	0	0.0%	0	0.0%	0	0.0%	0
Zone 3 3D Flooring Supplies, Llandough Trading Estate, Penarth Road, Llandough, Contiff CELL SIR.	0.0%	0	0.0%	0	0.0%	0	0.0%	0	0.0%	0	0.0%	0
Cardiff, CF11 8RR Aldi, City Link Retail Park, Cardiff, CF24 1PQ	0.0%	0	0.0%	0	0.0%	0	0.0%	0	0.0%	0	0.0%	0
Aldi, Ferry Road, Cardiff, CF11 0JR	0.0%	0	0.0%	0	0.0%	0	0.0%	0	0.0%	0	0.0%	0
Aldi, Glamorgan Vale Retail Park, Talbot Green,	0.0%	0	0.0%	0	0.0%	0	0.0%	0	0.0%	0	0.0%	0
Pontyclun, CF72 8RP Aldi, Midway Retail Park,	0.0%	0	0.0%	0	0.0%	0	0.0%	0	0.0%	0	0.0%	0
Pontypridd, CF37 5BL Arthur Llewellyn Jenkins, Mwyndy Cross, Mwyndy, Cross, Pontyclun, CF72	0.0%	0	0.0%	0	0.0%	0	0.0%	0	0.0%	0	0.0%	0
8PN Asda, Capital Retail Park, Leckwith Road, Cardiff,	3.4%	7	0.0%	0	0.0%	0	5.2%	7	0.0%	0	0.0%	0
CF11 8AZ Asda, Cardiff Bay Retail Park, Ferry Road, Cardiff, CF11 0JR	0.0%	0	0.0%	0	0.0%	0	0.0%	0	0.0%	0	0.0%	0
Asda, Glamorgan Vale Retail Park, Llantrisant, CF72 8RP	0.0%	0	0.0%	0	0.0%	0	0.0%	0	0.0%	0	0.0%	0
Asda, Longwood Drive, Coryton Roundabout, Cardiff, CF14 7EW	0.7%	1	0.0%	0	0.0%	0	1.0%	1	0.0%	0	0.0%	0
B&M, Capital Retail Park, Cardiff, CF11 8AZ	0.0%	0	0.0%	0	0.0%	0	0.0%	0	0.0%	0	0.0%	0
B&M, Cardiff Bay Retail Park, Ferry Road, Cardiff, CF11 0JR	0.0%	0	0.0%	0	0.0%	0	0.0%	0	0.0%	0	0.0%	0
Caerphilly Garden Centre, Old Nantgarw Road, Nantgarw, Cardiff, CF15 7UN	0.0%	0	0.0%	0	0.0%	0	0.0%	0	0.0%	0	0.0%	0
Capital Retail Park, Leckwith Road, Cardiff, CF11 8AU	0.0%	0	0.0%	0	0.0%	0	0.0%	0	0.0%	0	0.0%	0
Cardiff Bay Local Centre, Cardiff, CF10 5BZ	0.0%	0	0.0%	0	0.0%	0	0.0%	0	0.0%	0	0.0%	0
Cardiff Bay Retail Park, Cardiff, CF11 0JR	3.6%	7	0.0%	0	0.0%	0	5.4%	7	0.0%	0	0.0%	0
Cardiff City Centre Cardiff Trade Park, Hadfield Road, Cardiff, CF11 8AO	49.7% 0.0%	98 0	30.9% 0.0%	4 0	10.9% 0.0%	3	63.6% 0.0%	83 0	8.6% 0.0%	1 0	47.6% 0.0%	7 0
Church Village Centre, CF38 1PY	0.0%	0	0.0%	0	0.0%	0	0.0%	0	0.0%	0	0.0%	0
City Link Retail Park, Cardiff, CF24 1PQ	0.0%	0	0.0%	0	0.0%	0	0.0%	0	0.0%	0	0.0%	0
Clifton Pharmacy, Clifton Street, Cardiff, CF24 1PW	0.0%	0	0.0%	0	0.0%	0	0.0%	0	0.0%	0	0.0%	0
Co-Op Food, Cardiff Road, Creigiau, Cardiff, CF15 9NL	0.0%	0	0.0%	0	0.0%	0	0.0%	0	0.0%	0	0.0%	0
Costco, Capital Retail Park, Leckwith Road, Cardiff, CF11 8EG	0.0%	0	0.0%	0	0.0%	0	0.0%	0	0.0%	0	0.0%	0
Dunelm, Cardiff Road, Upper Boat Road, Pontypridd, CF37 5BP	0.0%	0	0.0%	0	0.0%	0	0.0%	0	0.0%	0	0.0%	0
Farmfoods, Midway Retail Park, Pontypridd, CF37 5BL	0.0%	0	0.0%	0	0.0%	0	0.0%	0	0.0%	0	0.0%	0

Weighted:					for	Ne	xus P	lar	ning			
	Total		Zone 1		Zone 2		Zone 3		Zone 4		Zone 5	
FW Homestores, Hadfield Road, Cardiff, CF11 8AQ	0.0%	0	0.0%	0	0.0%	0	0.0%	0	0.0%	0	0.0%	0
Glamorgan Vale Retail Park, Llantrisant, CF72 8RP	0.0%	0	0.0%	0	0.0%	0	0.0%	0	0.0%	0	0.0%	0
Grangetown Local Centre, Cardiff, CF11 8NN	0.0%	0	0.0%	0	0.0%	0	0.0%	0	0.0%	0	0.0%	0
Home Bargains, Cardiff Bay Retail Park, Ferry Road, Cardiff, CF11 0JR	0.0%	0	0.0%	0	0.0%	0	0.0%	0	0.0%	0	0.0%	0
Home Bargains, Cowbridge Road East, Canton, Cardiff, CF11 9AH (Near Boots and Greggs)	0.0%	0	0.0%	0	0.0%	0	0.0%	0	0.0%	0	0.0%	0
Iceland, Cardiff Bay Retail Park, Ferry Road, Cardiff, CF11 0JR	0.0%	0	0.0%	0	0.0%	0	0.0%	0	0.0%	0	0.0%	0
IKEA, Ferry Road, Cardiff, CF11 0XR	0.0%	0	0.0%	0	0.0%	0	0.0%	0	0.0%	0	0.0%	0
Leckwith Village Centre, CF11 8AZ	0.0%	0	0.0%	0	0.0%	0	0.0%	0	0.0%	0	0.0%	0
Leekes, Cowbridge Road, Talbot Green, Pontyclun, CF72 8XU	0.0%	0	0.0%	0	0.0%	0	0.0%	0	0.0%	0	0.0%	0
Lidl, Cardiff Bay Retail Park, Ferry Road, Cardiff, CF11 0JR	0.0%	0	0.0%	0	0.0%	0	0.0%	0	0.0%	0	0.0%	0
Lidl, Leckwith Road, Cardiff, CF11 8AZ	0.0%	0	0.0%	0	0.0%	0	0.0%	0	0.0%	0	0.0%	0
Llantrisant Town Centre Lord & Butler, The Old Warehouse, Cardiff, CF11 8TT	0.0% 0.0%	0	0.0% 0.0%	0	0.0% 0.0%	0	0.0% 0.0%	0	0.0% 0.0%	0	0.0% 0.0%	0
Market, Portmanmoor Road, Cardiff, CF24 5HB	0.0%	0	0.0%	0	0.0%	0	0.0%	0	0.0%	0	0.0%	0
Marks and Spencer (M&S), Queen Street, St Davids Centre, Cardiff, CF10 2XG	0.0%	0	0.0%	0	0.0%	0	0.0%	0	0.0%	0	0.0%	0
Marks and Spencer (M&S), Talbot Green Shopping Park, Talbot Green, CF72 8RB	0.0%	0	0.0%	0	0.0%	0	0.0%	0	0.0%	0	0.0%	0
Midway Retail Park, Pontypridd, CF37 5BL	0.0%	0	0.0%	0	0.0%	0	0.0%	0	0.0%	0	0.0%	0
Morganstown Village Centre, CF15 8LE	0.3%	1	3.9%	1	0.0%	0	0.0%	0	0.0%	0	0.0%	0
Morrisons Superstore, Cardiff Bay, Cardiff, CF11 0JP	0.0%	0	0.0%	0	0.0%	0	0.0%	0	0.0%	0	0.0%	0
Ninian Park Local Centre, Cardiff, CF11 8ES	0.0%	0	0.0%	0	0.0%	0	0.0%	0	0.0%	0	0.0%	0
Peacocks, Albany Road, Cardiff, CF24 3LL	0.0%	0	0.0%	0	0.0%	0	0.0%	0	0.0%	0	0.0%	0
Pontcanna Local Centre, Cardiff, CF11 9ND	0.0%	0	0.0%	0	0.0%	0	0.0%	0	0.0%	0	0.0%	0
Radyr Local Centre, Cardiff Sainsbury's Superstore, Queen Street, Cardiff, CF10 2BJ	0.0% 0.0%	0	0.0% 0.0%	0	0.0% 0.0%	0	0.0% 0.0%	0	0.0% 0.0%	0	0.0% 0.0%	0
Savers, Albany Road, Cardiff, CF24 3LH	0.0%	0	0.0%	0	0.0%	0	0.0%	0	0.0%	0	0.0%	0
Screwfix, Main Avenue, Pontypridd, CF37 5UD	0.0%	0	0.0%	0	0.0%	0	0.0%	0	0.0%	0	0.0%	0
Screwfix, Penarth Road, Cardiff, CF11 8TU	0.0%	0	0.0%	0	0.0%	0	0.0%	0	0.0%	0	0.0%	0
Selco Builders Warehouse, Glynstell Close, Hadfield Road, Cardiff, CF11 8EY	0.0%	0	0.0%	0	0.0%	0	0.0%	0	0.0%	0	0.0%	0
Sheppards Pharmacy, Commercial Street, Beddau, Pontypridd, CF38 2DB	0.0%	0	0.0%	0	0.0%	0	0.0%	0	0.0%	0	0.0%	0
Sheppards Pharmacy, Dyffryn Road, Rhydyfelin,	0.0%	0	0.0%	0	0.0%	0	0.0%	0	0.0%	0	0.0%	0

Weighted:					for	Ne	xus P	laı	nning				Febru	ua
	Total		Zone 1		Zone 2		Zone 3		Zone 4		Zone 5	j		
Pontypridd, CF37 5RW														
Talbot Green Shopping Park, Talbot Green, Pontyclun, CF72 8LW	1.3%	3	0.0%	0	8.3%	3	0.0%	0	0.0%	0	0.0%	0		
Talbot Green Town Centre	0.0%	0	0.0%	0	0.0%	0	0.0%	0	0.0%	0	0.0%	0		
Tesco Extra, Gelli-Hirion Industrial Estate, Pontypridd, CF37 5SN	1.3%	3	0.0%	0	0.0%	0	2.0%	3	0.0%	0	0.0%	0		
Tesco Extra, Green Park, Talbot Green, Pontyclun, CF72 8RB	2.8%	5	0.0%	0	13.3%	4	1.0%	1	0.0%	0	0.0%	0		
The Pumping Station, Penarth Road, Cardiff, CF11 8TT	0.0%	0	0.0%	0	0.0%	0	0.0%	0	0.0%	0	0.0%	0		
Tongwynlais Pharmacy, Merthyr Road, Cardiff, CF15 7LF	0.0%	0	0.0%	0	0.0%	0	0.0%	0	0.0%	0	0.0%	0		
Toolstation, Sloper Road, Cardiff, CF11 8AB	0.0%	0	0.0%	0	0.0%	0	0.0%	0	0.0%	0	0.0%	0		
Treforest Village Centre, CF37 1SN	0.0%	0	0.0%	0	0.0%	0	0.0%	0	0.0%	0	0.0%	0		
Vale Retail Park, A473, Pontyclun, CF72 8PZ	0.0%	0	0.0%	0	0.0%	0	0.0%	0	0.0%	0	0.0%	0		
Well Pharmacy, Church	0.0%	0	0.0%	0	0.0%	0	0.0%	0	0.0%	0	0.0%	0		
Road, Tonteg, CF38 1EG Well Pharmacy, Station Road, Radyr, Cardiff, CF15 8AA	0.0%	0	0.0%	0	0.0%	0	0.0%	0	0.0%	0	0.0%	0		
Whitchurch Local Centre, Cardiff, CF14 1DA	0.7%	1	0.0%	0	0.0%	0	1.0%	1	0.0%	0	0.0%	0		
Woodland Walk, Heol Creigiau, Pontypridd, CF38 1BG	0.0%	0	0.0%	0	0.0%	0	0.0%	0	0.0%	0	0.0%	0		
Zone 4	0.00/	0	0.00/	0	0.00/	0	0.00/	0	0.00/		0.00/	0		
Chase Living, A48, Cowbridge, CF71 7DT Co-Op Food, Boverton	0.0%	0	0.0%	0	0.0%	0	0.0%	0	0.0%	0	0.0%	0		
Road, Llantwit Major, CF61 1XA	0.070	Ü	0.070	U	0.070	Ü	0.070	U	0.070	Ü	0.070	V		
Co-Op Food, Gileston Road, St. Athan, Barry, CF62 4PZ	0.0%	0	0.0%	0	0.0%	0	0.0%	0	0.0%	0	0.0%	0		
Cowbridge Town Centre Cross Farm Nursery,	1.3% 0.0%	3	0.0% 0.0%	0	2.6% 0.0%	1	0.0% 0.0%	0	20.9% 0.0%	2	0.0% 0.0%	0		
Cowbridge, CF71 7RN	0.0%	U	0.0%	U	0.0%	U	0.0%	U	0.0%	U	0.0%	U		
Llandow Trading Estate, Llandow, Cowbridge, CF71 7PB	0.0%	0	0.0%	0	0.0%	0	0.0%	0	0.0%	0	0.0%	0		
Llantwit Major Town Centre Londis, Rectory Road, St	0.6% 0.0%	1 0	0.0% 0.0%	0	0.0% 0.0%	0	0.0% 0.0%	0	14.5% 1.1%	1 0	0.0% 0.0%	0		
Athan, CF62 4PF St Athan Village Centre	0.0%	0	0.0%	0	0.0%	0	0.0%	0	0.0%	0	0.0%	0		
The Place for Homes Furniture Store, Sutton Road, Llandow, CF71 7PA	0.0%	0	0.0%	0	0.0%	0	0.0%	0	0.0%	0	0.0%	0		
Waitrose, Birds Lane, Cowbridge, CF71 7AG	0.2%	0	0.0%	0	0.0%	0	0.0%	0	5.9%	0	0.0%	0		
Zone 5 Brynawel Fuchsia & Garden Centre, Sully Road, Dinas Powys, Penarth, CF64 2TR	0.0%	0	0.0%	0	0.0%	0	0.0%	0	0.0%	0	0.0%	0		
Cogan Local Centre, Penarth, CF64 2LD	0.0%	0	0.0%	0	0.0%	0	0.0%	0	0.0%	0	0.0%	0		
Dinas Powys Town Centre, CF64 4AA	0.1%	0	0.0%	0	0.0%	0	0.0%	0	0.0%	0	1.2%	0		
Ivor Owen Pharmacy, Cornerswell Road, Penarth, CF64 2UW	0.0%	0	0.0%	0	0.0%	0	0.0%	0	0.0%	0	0.0%	0		
Penarth Town Centre Stanwell Road Local Centre,	2.4% 0.0%	5 0	0.0% 0.0%	0	0.0% 0.0%	0	0.0% 0.0%	0	0.0% 0.0%	0	34.2% 0.0%	5 0		
Penarth, CF64 3LQ Sully Village Centre, CF64	0.0%	0	0.0%	0	0.0%	0	0.0%	0	0.0%	0	0.0%	0		

Weighted:					for	Ne	exus]	Plan	ning			
	Total		Zone 1		Zone 2	2	Zone	3	Zone 4	ı	Zone :	5
5SL												
Tesco Superstore, Terra Nova Way, Penarth, CF64 1SA	0.9%	2	0.0%	0	0.0%	0	1.0%	1	0.0%	0	3.2%	0
Outside Survey Area Abergavenny Town Centre, NP7 5SD	0.0%	0	0.0%	0	0.0%	0	0.0%	0	0.0%	0	0.0%	0
Aldi, Batchelor Road, Gabalfa, Cardiff, CF14 3AX	0.0%	0	0.0%	0	0.0%	0	0.0%	0	0.0%	0	0.0%	0
Aldi, Caerphilly Road, Cardiff, CF14 4QF	0.0%	0	0.0%	0	0.0%	0	0.0%	0	0.0%	0	0.0%	0
Aldi, Dartington Drive, Pontprennau, Cardiff, CF23 8SQ	0.0%	0	0.0%	0	0.0%	0	0.0%	0	0.0%	0	0.0%	0
Aldi, Treseder Way, Cardiff, CF5 5NU	0.0%	0	0.0%	0	0.0%	0	0.0%	0	0.0%	0	0.0%	0
Argos, Colchester Avenue, Pen-y-lan, Cardiff, CF23 9XN	0.0%	0	0.0%	0	0.0%	0	0.0%	0	0.0%	0	0.0%	0
Argos, Ynysangharad Road, Pontypridd, CF37 4DA	0.0%	0	0.0%	0	0.0%	0	0.0%	0	0.0%	0	0.0%	0
Asda, Castle Street, Maesteg, CF34 9UN	0.0%	0	0.0%	0	0.0%	0	0.0%	0	0.0%	0	0.0%	0
Asda, Dering Road, Pontprennau, Cardiff, CF23 8NL	0.0%	0	0.0%	0	0.0%	0	0.0%	0	0.0%	0	0.0%	0
Asda, Pontygwindy Road, Caerphilly, CF83 3SX	0.0%	0	0.0%	0	0.0%	0	0.0%	0	0.0%	0	0.0%	0
Asda, Pyle Industrial Estate, Pyle, Bridgend, CF33 6BU	0.0%	0	0.0%	0	0.0%	0	0.0%	0	0.0%	0	0.0%	0
Asda, Riverside Retail Park, Aberdare, CF44 0AH	0.0%	0	0.0%	0	0.0%	0	0.0%	0	0.0%	0	0.0%	0
B&M, Ashbourn Way, Llanishen, Cardiff, CF14 5EB	0.0%	0	0.0%	0	0.0%	0	0.0%	0	0.0%	0	0.0%	0
B&M, John Street, Porthcawl, CF36 3BA	0.0%	0	0.0%	0	0.0%	0	0.0%	0	0.0%	0	0.0%	0
B&M, Western Avenue Retail Park, Cardiff, CF14 3AT	0.0%	0	0.0%	0	0.0%	0	0.0%	0	0.0%	0	0.0%	0
B&Q, Cowbridge Road West, Culverhouse Cross, Cardiff, CF5 5TG	0.0%	0	0.0%	0	0.0%	0	0.0%	0	0.0%	0	0.0%	0
B&Q, Dering Road, Pontprennau, Cardiff, CF23 8NL	0.0%	0	0.0%	0	0.0%	0	0.0%	0	0.0%	0	0.0%	0
B&Q, Gallagher Retail Park, Caerphilly, CF83 3NL	0.0%	0	0.0%	0	0.0%	0	0.0%	0	0.0%	0	0.0%	0
B&Q, Ynysangharad Road, Pontypridd, CF37 4DA	0.0%	0	0.0%	0	0.0%	0	0.0%	0	0.0%	0	0.0%	0
Barnstaple Town Centre, EX31 1HG	0.0%	0	0.0%	0	0.0%	0	0.0%	0	0.0%	0	0.0%	0
Bath City Centre, BA1 1UG Boots, Heath Park Way,	0.0% 0.0%	0	0.0% 0.0%	0	0.0% 0.0%	0	0.0% 0.0%	0	0.0% 0.0%	0	0.0% 0.0%	0
Cardiff, CF14 4XW Bristol City Centre, BS1	0.0%	0	0.0%	0	0.0%	0	0.0%	0	0.0%	0	0.0%	0
1QW British Heart Foundation	0.0%	0	0.0%	0	0.0%	0	0.0%	0	0.0%	0	0.0%	0
Furniture & Electrical, Wimborne Road, Bournemouth, BH9 2EY												
Brown Lennox Retail Park, Ynysangharad Road, Pontypridd, CF37 4DA	0.0%	0	0.0%	0	0.0%	0	0.0%	0	0.0%	0	0.0%	0
Caerphilly Town Centre Canton Local Centre,	7.0% 0.0%	14 0	0.0% 0.0%	0	0.0% 0.0%	0	10.6% 0.0%	14 0	0.0% 0.0%	0	0.0% 0.0%	0
Cardiff, CF5 1QY Cardiff Garden Centre,	0.0%	0	0.0%	0	0.0%	0	0.0%	0	0.0%	0	0.0%	0
Newport Road, St. Mellons, Cardiff, CF3 2WJ	0.070	J	0.070	J	0.070	Ū	0.070	Ü	0.070	J	0.070	U
Cardiff Gate Retail Park, Dering Road,	0.0%	0	0.0%	0	0.0%	0	0.0%	0	0.0%	0	0.0%	0

Weighted:					for	Ne	exus P	lan	ning				Feb
	Total		Zone 1		Zone 2		Zone 3		Zone 4		Zone 5		
Pontprennau, Cardiff,													
CF23 8NL Cardiff Lifestyle Shopping Park, Llanishen, Cardiff, CF14 5DY	0.0%	0	0.0%	0	0.0%	0	0.0%	0	0.0%	0	0.0%	0	
Carpet Castle, Nantgarw Road, Caerphilly, CF83 1BW	0.0%	0	0.0%	0	0.0%	0	0.0%	0	0.0%	0	0.0%	0	
Central London / West End, WC2E 9JT	0.0%	0	0.0%	0	0.0%	0	0.0%	0	0.0%	0	0.0%	0	
Cirencester Town Centre, GL7 1QA	0.1%	0	0.0%	0	0.0%	0	0.0%	0	0.0%	0	1.2%	0	
Cribbs Causeway, Kessels Road, Patchway, Bristol, BS34 5DG	0.0%	0	0.0%	0	0.0%	0	0.0%	0	0.0%	0	0.0%	0	
Currys, Newport Road, Cardiff, CF23 9AD	0.0%	0	0.0%	0	0.0%	0	0.0%	0	0.0%	0	0.0%	0	
Cwmbran Town Centre, NP44 1PL	0.7%	1	0.0%	0	0.0%	0	1.0%	1	0.0%	0	0.0%	0	
Cyfarthfa Retail Park, Merthyr Tydfil, CF48 1HY	0.0%	0	0.0%	0	0.0%	0	0.0%	0	0.0%	0	0.0%	0	
District Shopping Centre, Excalibur Drive, Llanishen, Cardiff, CF14 9BB	0.0%	0	0.0%	0	0.0%	0	0.0%	0	0.0%	0	0.0%	0	
Dobbies Garden Centre, Siemens Way,	0.0%	0	0.0%	0	0.0%	0	0.0%	0	0.0%	0	0.0%	0	
Bon-y-maen, Swansea, SA7 9FT Dragon Retail Park, Newport	0.0%	0	0.0%	0	0.0%	0	0.0%	0	0.0%	0	0.0%	0	
Road, Cardiff, CF23 9AD Dunelm, Spytty Road,	0.0%	0	0.0%	0	0.0%	0	0.0%	0	0.0%	0	0.0%	0	
Newport, NP19 4QT Ely Local Centre, Cardiff,	0.0%	0	0.0%	0	0.0%	0	0.0%	0	0.0%	0	0.0%	0	
CF5 4LL		0		0	0.0%	0		0		0	0.0%	0	
Farmfoods, Cymmer Road, Porth, CF39 9BL	0.0%		0.0%				0.0%		0.0%				
Farmfoods, Pentwyn Road, Cardiff, CF23 7XH	0.0%	0	0.0%	0	0.0%	0	0.0%	0	0.0%	0	0.0%	0	
Farmfoods, Treseder Way, Ely, Cardiff, CF5 5NU	0.0%	0	0.0%	0	0.0%	0	0.0%	0	0.0%	0	0.0%	0	
Fforestfach Retail Park, Pontardulais Road, Cadle, Fforest-fach, Swansea, SA5 4BA	0.0%	0	0.0%	0	0.0%	0	0.0%	0	0.0%	0	0.0%	0	
Gallagher Retail Park, Parc Pontypandy, Caerphilly, CF83 3GX	0.0%	0	0.0%	0	0.0%	0	0.0%	0	0.0%	0	0.0%	0	
Go Outdoors, Newport Road, Cardiff, CF23 9AE	0.0%	0	0.0%	0	0.0%	0	0.0%	0	0.0%	0	0.0%	0	
Heathrow Airport, Longford, London, TW6 1AH	0.4%	1	0.0%	0	2.6%	1	0.0%	0	0.0%	0	0.0%	0	
Home Bargains, Cowbridge Road West, Cardiff, CF5 5TD (Near Fitspace Gym abnd Domino's Pizza)	0.0%	0	0.0%	0	0.0%	0	0.0%	0	0.0%	0	0.0%	0	
Home Bargains, Pontygwindy Road, Caerphilly, CF83 3HF	0.0%	0	0.0%	0	0.0%	0	0.0%	0	0.0%	0	0.0%	0	
Iceland, Cowbridge Road East, Canon, Cardiff, CF5 1GW	0.0%	0	0.0%	0	0.0%	0	0.0%	0	0.0%	0	0.0%	0	
In Stitches, New Road, Porthcawl, CF36 5DL	0.0%	0	0.0%	0	0.0%	0	0.0%	0	0.0%	0	0.0%	0	
Kenfig Hill Village Centre, CF33 6DL	0.0%	0	0.0%	0	0.0%	0	0.0%	0	0.0%	0	0.0%	0	
Kingston upon Thames Town Centre, KT1 1QY	0.0%	0	0.0%	0	0.0%	0	0.0%	0	0.0%	0	0.0%	0	
Lidl, Colchester Avenue, Cardiff, CF23 9AN	0.0%	0	0.0%	0	0.0%	0	0.0%	0	0.0%	0	0.0%	0	
Lidl, Cowbridge Road West, Cardiff, CF5 5TD	0.0%	0	0.0%	0	0.0%	0	0.0%	0	0.0%	0	0.0%	0	
Lidl, Station Road, Cardiff,	0.0%	0	0.0%	0	0.0%	0	0.0%	0	0.0%	0	0.0%	0	

Weighted:	for Nexus Planning												orua
	Total		Zone 1		Zone 2		Zone 3		Zone 4		Zone 5		
CF14 2FB													
Llandaff North Local Centre, Cardiff, CF14 2LU	0.0%	0	0.0%	0	0.0%	0	0.0%	0	0.0%	0	0.0%	0	
Lloyds Pharmacy, Pisgah Street, Kenfig Hill, CF33 6BY	0.0%	0	0.0%	0	0.0%	0	0.0%	0	0.0%	0	0.0%	0	
Lloys Pharmacy, Ton-Y-Felin Road, Caerphilly, CF83 1PA	0.0%	0	0.0%	0	0.0%	0	0.0%	0	0.0%	0	0.0%	0	
Lowestoft Town Centre, NR32 1JB	0.0%	0	0.0%	0	0.0%	0	0.0%	0	0.0%	0	0.0%	0	
Marks and Spencer (M&S), Avenue Retail Park, Rhymney River Bridge	0.0%	0	0.0%	0	0.0%	0	0.0%	0	0.0%	0	0.0%	0	
Road, Cardiff, CF23 9AF Merthyr Tydfil Town Centre,	0.0%	0	0.0%	0	0.0%	0	0.0%	0	0.0%	0	0.0%	0	
CF47 8AP Mind, Cowbridge Road East, Cardiff, CF5 1HD	0.7%	1	0.0%	0	0.0%	0	1.0%	1	0.0%	0	0.0%	0	
Morrisons Superstore, Castle Court, Caerphilly, CF83 1XP	0.0%	0	0.0%	0	0.0%	0	0.0%	0	0.0%	0	0.0%	0	
Morrisons Superstore, Newport Road, Pen-y-lan, Cardiff, CF23 9UF	0.0%	0	0.0%	0	0.0%	0	0.0%	0	0.0%	0	0.0%	0	
Morrisons Superstore, Ty-Glas Road, Llanishen, Cardiff, CF14 5EP	0.0%	0	0.0%	0	0.0%	0	0.0%	0	0.0%	0	0.0%	0	
Neath Town Centre	0.0%	0	0.0%	0	0.0%	0	0.0%	0	0.0%	0	0.0%	0	
Nottage Village Centre Oxford City Centre, OX1	0.0% 0.0%	0	0.0% 0.0%	0	0.0% 0.0%	0	0.0% 0.0%	0	0.0% 0.0%	0	0.0% 0.0%	0	
3JE Pembroke Dock Town Centre	0.0%	0	0.0%	0	0.0%	0	0.0%	0	0.0%	0	0.0%	0	
Pontardawe Town Centre, SA8 4EB	0.0%	0	0.0%	0	0.0%	0	0.0%	0	0.0%	0	0.0%	0	
Pontycymmer Village Centre, CF32 8NW	0.0%	0	0.0%	0	0.0%	0	0.0%	0	0.0%	0	0.0%	0	
Pontypridd Town Centre	1.3%	3	0.0%	0	0.0%	0	2.0%	3	0.0%	0	0.0%	0	
Port Talbot Town Centre Porth Town Centre, CF39	0.0% 0.0%	0	0.0% 0.0%	0	0.0% 0.0%	0	0.0% 0.0%	0	0.0% 0.0%	0	0.0% 0.0%	0	
9PU Porthcawl Town Centre	0.0%	0	0.0%	0	0.0%	0	0.0%	0	0.0%	0	0.0%	0	
Portsmouth City Centre, PO1 4RL	0.0%	0	0.0%	0	0.0%	0	0.0%	0	0.0%	0	0.0%	0	
Pyle Garden Centre, Heol Mostyn, Pyle, Bridgend, CF33 6BJ	0.0%	0	0.0%	0	0.0%	0	0.0%	0	0.0%	0	0.0%	0	
Raglan Garden Centre, Abergavenny Road, Raglan, Usk, NP15 2BH	0.0%	0	0.0%	0	0.0%	0	0.0%	0	0.0%	0	0.0%	0	
Ross on Wye Town Centre	0.0%	0	0.0%	0	0.0%	0	0.0%	0	0.0%	0	0.0%	0	
Sainsbury's Superstore, Brown Lennox Retail Park, Pontypridd, CF37	3.6%	7	0.0%	0	0.0%	0	5.4%	7	0.0%	0	0.0%	0	
4DA Sainsbury's Superstore, Colchester Avenue, Penylan, Cardiff, CF23	0.0%	0	0.0%	0	0.0%	0	0.0%	0	0.0%	0	0.0%	0	
9XN Sainsbury's Superstore, District Shopping Centre, Excalibur Drive, Thornhill, Llanishen,	0.0%	0	0.0%	0	0.0%	0	0.0%	0	0.0%	0	0.0%	0	
Cardiff, CF14 9BB Seager Retail Park, Newport	0.0%	0	0.0%	0	0.0%	0	0.0%	0	0.0%	0	0.0%	0	
Road, Cardiff, CF23 9AA SofaSofa, Viaduct Works, Crumlin, Newport, NP11	0.0%	0	0.0%	0	0.0%	0	0.0%	0	0.0%	0	0.0%	0	
3PL Sunnyside Nursery, Chepstow Road,	0.0%	0	0.0%	0	0.0%	0	0.0%	0	0.0%	0	0.0%	0	
Langstone, NP18 2JN Swansea City Centre	0.0%	0	0.0%	0	0.0%	0	0.0%	0	0.0%	0	0.0%	0	

Vale of Glamorgan Household Survey for Nexus Planning

									0			
	Total	l	Zone 1		Zone 2		Zone 3		Zone 4		Zone 5	
Swansea Enterprise Park, Llansamlet, Swansea, SA7 9RG	0.0%	0	0.0%	0	0.0%	0	0.0%	0	0.0%	0	0.0%	0
Tesco Extra, Excelsior Road, Cardiff, CF14 3AT	0.0%	0	0.0%	0	0.0%	0	0.0%	0	0.0%	0	0.0%	0
Tesco Superstore, Crickhowell Road, St. Mellons, Cardiff, CF3 0EF	0.0%	0	0.0%	0	0.0%	0	0.0%	0	0.0%	0	0.0%	0
Tesco Superstore, Crossways Retail Park, Parc Pontypandy, Caerphilly, CF83 3NL	0.0%	0	0.0%	0	0.0%	0	0.0%	0	0.0%	0	0.0%	0
Tesco Superstore, Depot Road, Aberdare, CF44 8DL	0.0%	0	0.0%	0	0.0%	0	0.0%	0	0.0%	0	0.0%	0
The Avenue Retail Park, Newport Road, Cardiff, CF23 9AE	0.0%	0	0.0%	0	0.0%	0	0.0%	0	0.0%	0	0.0%	0
Trago Mills, Swansea Road, Merthyr Tydfil, CF48 1HT	0.0%	0	0.0%	0	0.0%	0	0.0%	0	0.0%	0	0.0%	0
Tredz Bikes, Enterprise Park, Castell Close, Llansamlet, Swansea, SA7 9FH	0.0%	0	0.0%	0	0.0%	0	0.0%	0	0.0%	0	0.0%	0
Waitrose, Croescadarn Close, Pontprennau, Cardiff, CF23 8AN	0.0%	0	0.0%	0	0.0%	0	0.0%	0	0.0%	0	0.0%	0
Wickes, Dragon Retail Park, Newport Road, Cardiff, CF23 9AD	0.0%	0	0.0%	0	0.0%	0	0.0%	0	0.0%	0	0.0%	0
Wilko, Colchester Avenue, Pen-y-lan, Cardiff, CF23 9AN	0.0%	0	0.0%	0	0.0%	0	0.0%	0	0.0%	0	0.0%	0
Others												
Other	0.0%	0	0.0%	0	0.0%	0	0.0%	0	0.0%	0	0.0%	0
Abroad	0.0%	0	0.0%	0	0.0%	0	0.0%	0	0.0%	0	0.0%	0
Internet / delivery	0.0%	0	0.0%	0	0.0%	0	0.0%	0	0.0%	0	0.0%	0
(Don't do this type of shopping)	0.0%	0	0.0%	0	0.0%	0	0.0%	0	0.0%	0	0.0%	0
(Don't know / can't remember)	0.0%	0	0.0%	0	0.0%	0	0.0%	0	0.0%	0	0.0%	0
Weighted base:		197		13		31		130		8		14
Sample:		161		21		30		35		36		39

Total Zone 1 Zone 2 Zone 3 Zone 4 Zone 5

Q12	Where did you last buy small household goods such as home furnishings, jewellery, glass and china items?
	Excl. Nulls & SFT

Excl. Nulls & SFT												
Zone 1 Aldi, Brooklands Retail Park, Culverhouse Cross,	0.0%	0	0.0%	0	0.0%	0	0.0%	0	0.0%	0	0.0%	0
Cardiff, CF5 6XW Asda, Ffordd Y Mileniwm, Barry, CF62 5AT	2.8%	7	23.3%	7	0.0%	0	0.0%	0	4.0%	0	0.0%	0
B&M, Port Road, Culverhouse Cross, Cardiff, CF5 6XW	0.1%	0	1.0%	0	0.0%	0	0.0%	0	0.0%	0	0.0%	0
B&M, Waterfront Retail Park, Barry, CF63 4BA	0.1%	0	1.0%	0	0.0%	0	0.0%	0	0.0%	0	0.0%	0
Barry Town Centre Boots, Holton Road, Barry, CF63 4SW	1.2% 0.0%	0	7.5% 0.0%	0	0.0% 0.0%	0	0.0% 0.0%	0	6.6% 0.0%	1	0.9% 0.0%	0
Briscombe Retail Park, Barry, CF63 2QW	0.0%	0	0.0%	0	0.0%	0	0.0%	0	0.0%	0	0.0%	0
BUYology, Ty Verlon Industrial Estate, Cardiff	0.0%	0	0.0%	0	0.0%	0	0.0%	0	0.0%	0	0.0%	0
Road, Barry, CF63 2BE Culverhouse Cross / Brooklands Retail Park, Cardiff, CF5 6YZ	5.6%	14	8.9%	3	1.3%	0	6.9%	11	0.8%	0	0.9%	0
Daniel Street Local Centre, Barry, CF63 1QW	0.0%	0	0.0%	0	0.0%	0	0.0%	0	0.0%	0	0.0%	0
Evans Pharmacy, Park Cresent, Barry, CF62 6HD	0.0%	0	0.0%	0	0.0%	0	0.0%	0	0.0%	0	0.0%	0
Halfords, Heol Ceiniog, Barry, CF63 4BA	0.0%	0	0.0%	0	0.0%	0	0.0%	0	0.0%	0	0.0%	0
Holton Road Local Centre, Barry, CF63 4SW	0.0%	0	0.0%	0	0.0%	0	0.0%	0	0.0%	0	0.0%	0
Home Bargains, Palmerston Road, Barry, CF63 2PE	0.6%	2	5.4%	2	0.0%	0	0.0%	0	0.0%	0	0.0%	0
Home Bargains, Thompson Street, Barry, CF63 4JN	0.2%	0	0.0%	0	0.0%	0	0.0%	0	4.0%	0	0.0%	0
Howdens, Cardiff Road, Barry, CF63 2PQ	0.0%	0	0.0%	0	0.0%	0	0.0%	0	0.0%	0	0.0%	0
Iceland, Holton Road, Barry, CF63 4HP	0.0%	0	0.0%	0	0.0%	0	0.0%	0	0.0%	0	0.0%	0
Iceland, Palmerston Road, Barry, CF63 2PE	0.0%	0	0.0%	0	0.0%	0	0.0%	0	0.0%	0	0.0%	0
Lidl, Cennin Pedr, Barry, CF63 1BP	0.0%	0	0.0%	0	0.0%	0	0.0%	0	0.0%	0	0.0%	0
Marks and Spencer (M&S), Copthorne Way, Culverhouse Cross, Cardiff, CF5 6YZ	5.1%	13	5.4%	2	0.0%	0	1.5%	2	5.4%	1	44.3%	8
Morrisons Superstore, Penny Way, Barry, CF63 4BA	0.0%	0	0.0%	0	0.0%	0	0.0%	0	0.0%	0	0.0%	0
MW Phillips Chemists, Barry Road, Barry, CF63 1BA	0.0%	0	0.0%	0	0.0%	0	0.0%	0	0.0%	0	0.0%	0
Pughs Garden Village, Port Road, Wenvoe, Cardiff, CF5 6AD	0.0%	0	0.0%	0	0.0%	0	0.0%	0	0.0%	0	0.0%	0
Rhoose Pharmacy, Fontygary Road, Rhoose, CF62 3DT	0.0%	0	0.0%	0	0.0%	0	0.0%	0	0.0%	0	0.0%	0
Rhoose Village Centre Screwfix, LDS House, TY Verlon Industrial Estate,	0.0% 0.0%	0 0	0.0% 0.0%	0	0.0% 0.0%	0	0.0% 0.0%	0	0.0% 0.0%	0	0.0% 0.0%	0
Barry, CF63 2BE St. Brides Pharmacy, Ramsey Road, Barry, CF62 9DN	0.0%	0	0.0%	0	0.0%	0	0.0%	0	0.0%	0	0.0%	0
Tesco Extra, Culverhouse Cross, Cardiff, CF5 6XQ	0.8%	2	1.0%	0	0.0%	0	0.8%	1	4.0%	0	0.0%	0
Tesco Superstore, Stirling Road, Colcot, Barry, CF62 8NX	0.0%	0	0.0%	0	0.0%	0	0.0%	0	0.0%	0	0.0%	0
Toolstation, Ty Verlon Industrial Estate, Cardiff	0.0%	0	0.0%	0	0.0%	0	0.0%	0	0.0%	0	0.0%	0

Weighted:	for Nexus Planning											
	Total		Zone 1		Zone 2		Zone 3		Zone 4		Zone 5	
Road, Barry, CF63 2BE												
Ty Verlon Industrial Estate, Cardiff Road, Barry, CF63 2BE	0.0%	0	0.0%	0	0.0%	0	0.0%	0	0.0%	0	0.0%	0
Valegate Retail Park, Copthorne Way, Culverhouse Cross,	0.2%	1	0.0%	0	0.0%	0	0.0%	0	0.0%	0	3.1%	1
Cardiff, CF5 6EH Waterfront Retail Park, Heol Ceiniog, Barry, CF63 4BA	0.0%	0	0.0%	0	0.0%	0	0.0%	0	0.0%	0	0.0%	0
West Quay Medical Centre, Hood Road, Barry, CF62 5QN	0.0%	0	0.0%	0	0.0%	0	0.0%	0	0.0%	0	0.0%	0
Zone 2 Aberkenfig Village Centre, CF32 9BA	0.0%	0	0.0%	0	0.0%	0	0.0%	0	0.0%	0	0.0%	0
Aldi, Brackla Street, Bridgend, CF31 1BZ	0.0%	0	0.0%	0	0.0%	0	0.0%	0	0.0%	0	0.0%	0
Asda, Coychurch Road, Bridgend, CF31 3AG	0.6%	2	0.0%	0	4.0%	1	0.0%	0	1.5%	0	0.0%	0
B&M, York Place, Retail Development, Bridgend, CF31 3XX	0.0%	0	0.0%	0	0.0%	0	0.0%	0	0.0%	0	0.0%	0
B&Q, Waterton Retail Park, Royal London Park, Bridgend, CF31 3TN	0.2%	1	0.0%	0	1.3%	0	0.0%	0	0.8%	0	0.0%	0
Bridgend Designer Outlet, Derwen, Bridgend, CF32 9SU	0.2%	1	1.8%	1	0.0%	0	0.0%	0	0.0%	0	0.0%	0
Bridgend Retail Park, Cowbridge Road, Bridgend, CF31 3XX	1.6%	4	1.8%	1	8.3%	3	0.0%	0	4.1%	0	0.0%	0
Bridgend Town Centre	2.0%	5	0.0%	0	11.9%	4	0.0%	0	6.2%	1	0.0%	0
Brynmenyn Village Centre, CF32 9LL	0.0%	0	0.0%	0	0.0%	0	0.0%	0	0.0%	0	0.0%	0
Coedcae Lane Industrial Estate, Coedcae Lane, Pontyclun, CF72 9HG	0.0%	0	0.0%	0	0.0%	0	0.0%	0	0.0%	0	0.0%	0
Dunelm, Waterton Road, Bridgend, CF31 3XX	1.6%	4	2.8%	1	5.9%	2	0.0%	0	8.6%	1	0.0%	0
Ewenny Garden Centre, Wick Road, Ewenny, Bridgend, CF35 5AX	0.0%	0	0.0%	0	0.0%	0	0.0%	0	0.0%	0	0.0%	0
Ewenny Village Centre	0.0%	0	0.0%	0	0.0%	0	0.0%	0	0.0%	0	0.0%	0
Farmfoods, Pentre Felin Retail Park, Tondu, CF32 9GP	0.0%	0	0.0%	0	0.0%	0	0.0%	0	0.0%	0	0.0%	0
Gilfach Goch Village Centre, CF39 8SP	0.0%	0	0.0%	0	0.0%	0	0.0%	0	0.0%	0	0.0%	0
Hernston Retail Park, Cowbridge Road, Picton Gardens, Bridgend, CF31 3XX	0.0%	0	0.0%	0	0.0%	0	0.0%	0	0.0%	0	0.0%	0
Home Bargains, Bridgend Retail Park, Retail Park, Bypass Road, Picton Close, Bridgend, CF31 3XX	0.0%	0	0.0%	0	0.0%	0	0.0%	0	0.8%	0	0.0%	0
Home Bargains, Bypass Road, Picton Close, Bridgend, CF31 3XX	0.0%	0	0.0%	0	0.0%	0	0.0%	0	0.0%	0	0.0%	0
Home Bargains, Market Street, Bridgend, CF31 1LL	0.0%	0	0.0%	0	0.0%	0	0.0%	0	0.0%	0	0.0%	0
Home Bargains, Pentre Felin Retail Park, Maesteg Road, Bridgend, CF32 9GP	1.2%	3	0.0%	0	7.0%	2	0.0%	0	4.1%	0	0.0%	0
Homebase, Bridgend Retail Park, Cowbridge Road, Bridgend, CF31 3XX	0.0%	0	0.0%	0	0.0%	0	0.0%	0	0.0%	0	0.0%	0
Howdens, Bridgend Industrial Estate, Western Avenue, Bridgend, CF31	0.0%	0	0.0%	0	0.0%	0	0.0%	0	0.0%	0	0.0%	0

Weighted:					for	Ne	xus P	lar	ning			
	Total		Zone 1		Zone 2		Zone 3		Zone 4		Zone 5	
3RT												
Iceland, Brackla Street Centre, Bridgend, CF31 1DD	0.0%	0	0.0%	0	0.0%	0	0.0%	0	0.0%	0	0.0%	0
Laleston Gardening Club, Parkfields, Pen-y-fai,	0.0%	0	0.0%	0	0.0%	0	0.0%	0	0.0%	0	0.0%	0
Bridgend, CF31 4NQ Lidl, Bridgend Retail Park, Llys Tre Dwr, Bridgend,	0.0%	0	0.0%	0	0.0%	0	0.0%	0	0.0%	0	0.0%	0
CF31 3LG Lidl, Maesteg Road, Tondu, CF32 9DF	0.0%	0	0.0%	0	0.0%	0	0.0%	0	0.0%	0	0.0%	0
Llanharan Village Centre, CF72 9NR	0.0%	0	0.0%	0	0.0%	0	0.0%	0	0.0%	0	0.0%	0
M&S, London Road, Bridgend, CF32 9SU	0.3%	1	0.0%	0	2.3%	1	0.0%	0	0.0%	0	0.0%	0
Marie Curie Charity Shop, The Triangle, Brackla Way, Brackla, Bridgend, CF31 2LL	0.0%	0	0.0%	0	0.0%	0	0.0%	0	0.0%	0	0.0%	0
Parc Plaza Retail Park, Waterton Road, Bridgend, CF31 3XX	0.8%	2	0.0%	0	4.7%	2	0.0%	0	2.6%	0	0.0%	0
Paul Rogers Flooring, Dunraven Business Park, Coychurch Road,	0.0%	0	0.0%	0	0.0%	0	0.0%	0	0.0%	0	0.0%	0
Bridgend, CF31 3AP Pentre Felin Retail Park, Maesteg Road, Bridgend, CF32 9GP	0.0%	0	0.0%	0	0.0%	0	0.0%	0	0.0%	0	0.0%	0
Pencoed Town Centre Picton Court Retail Park, Bridgend, CF31 3XX	0.0% 0.0%	0	0.0% 0.0%	0	0.0% 0.0%	0	0.0% 0.0%	0	0.0% 0.0%	0	0.0% 0.0%	0
Pontyclun Town Centre Sainsbury's Superstore, The Derwen, Bridgend, CF32 9ST	0.0% 0.2%	0	0.0% 0.0%	0	0.0% 1.3%	0	0.0% 0.0%	0	0.0% 0.0%	0	0.0% 0.0%	0
Samantha B, Wick Road, Ewenny, Bridgend, CF35 5BL	0.0%	0	0.0%	0	0.0%	0	0.0%	0	0.0%	0	0.0%	0
Sarn Village Centre, CF32 9NU	0.0%	0	0.0%	0	0.0%	0	0.0%	0	0.0%	0	0.0%	0
Screwfix, Bridgend Industrial Estate, Bridgend, CF31 3TB	0.0%	0	0.0%	0	0.0%	0	0.0%	0	0.0%	0	0.0%	0
Screwfix, Coedcae Lane Industrial Estate, Coedcae Lane, Pontyclun, CF72	0.0%	0	0.0%	0	0.0%	0	0.0%	0	0.0%	0	0.0%	0
9HG Spar, Ewenny Road, Bridgend, CF31 3HP	0.0%	0	0.0%	0	0.0%	0	0.0%	0	0.0%	0	0.0%	0
Tesco Express, Cowbridge Road, Pontyclun, CF72 9EE	0.0%	0	0.0%	0	0.0%	0	0.0%	0	0.0%	0	0.0%	0
Tesco Express, Coychurch Road, Pencoed, Bridgend, CF35 5NG	0.0%	0	0.0%	0	0.0%	0	0.0%	0	0.0%	0	0.0%	0
Tesco Extra, Cowbridge Road, Bridgend, CF31 3SO	0.0%	0	0.0%	0	0.0%	0	0.0%	0	0.0%	0	0.0%	0
Tesco Superstore, Brewery Lane, Bridgend, CF31 4AP	0.0%	0	0.0%	0	0.0%	0	0.0%	0	0.0%	0	0.0%	0
Tonyrefail Village Centre, CF39 8EN	0.0%	0	0.0%	0	0.0%	0	0.0%	0	0.0%	0	0.0%	0
Toolstation, Raven Close, Bridgend Industrial Estate, Bridgend, CF31 3RJ	0.0%	0	0.0%	0	0.0%	0	0.0%	0	0.0%	0	0.0%	0
Waterton Retail Park, Waterton Road, Bridgend, CF31 3TN	0.6%	1	0.0%	0	3.6%	1	0.0%	0	0.8%	0	0.0%	0
Well Pharmacy, Park Lane, Mill Street, Tonyrefail, CF39 8AF	0.0%	0	0.0%	0	0.0%	0	0.0%	0	0.0%	0	0.0%	0

Weighted:	for Nexus Planning												
	Total		Zone 1		Zone 2		Zone 3	3	Zone 4	ļ	Zone 5	5	
Well Pharmacy, The Triangle, Brackla,	0.0%	0	0.0%	0	0.0%	0	0.0%	0	0.0%	0	0.0%	0	
Bridgend, CF31 2LL Wickes, Crowbridge Road, Waterton Link Centre, Waterton Road, CF31 3XX	0.0%	0	0.0%	0	0.0%	0	0.0%	0	0.0%	0	0.0%	0	
Zone 3 3D Flooring Supplies, Llandough Trading Estate, Penarth Road, Llandough,	0.0%	0	0.0%	0	0.0%	0	0.0%	0	0.0%	0	0.0%	0	
Cardiff, CF11 8RR Aldi, City Link Retail Park, Cardiff, CF24 1PQ	0.0%	0	0.0%	0	0.0%	0	0.0%	0	0.0%	0	0.0%	0	
Aldi, Ferry Road, Cardiff, CF11 0JR	0.0%	0	0.0%	0	0.0%	0	0.0%	0	0.0%	0	0.0%	0	
Aldi, Glamorgan Vale Retail Park, Talbot Green,	0.0%	0	0.0%	0	0.0%	0	0.0%	0	0.0%	0	0.0%	0	
Pontyclun, CF72 8RP Aldi, Midway Retail Park,	0.0%	0	0.0%	0	0.0%	0	0.0%	0	0.0%	0	0.0%	0	
Pontypridd, CF37 5BL Arthur Llewellyn Jenkins, Mwyndy Cross, Mwyndy, Cross, Pontyclun, CF72	0.0%	0	0.0%	0	0.0%	0	0.0%	0	0.0%	0	0.0%	0	
8PN Asda, Capital Retail Park, Leckwith Road, Cardiff, CF11 8AZ	0.0%	0	0.0%	0	0.0%	0	0.0%	0	0.0%	0	0.0%	0	
Asda, Cardiff Bay Retail Park, Ferry Road, Cardiff,	2.7%	7	0.0%	0	0.0%	0	4.4%	7	0.0%	0	0.0%	0	
CF11 0JR Asda, Glamorgan Vale Retail Park, Llantrisant, CF72 8RP	1.2%	3	0.0%	0	4.7%	2	0.8%	1	0.0%	0	0.0%	0	
Asda, Longwood Drive, Coryton Roundabout, Cardiff, CF14 7EW	1.1%	3	0.0%	0	1.3%	0	1.5%	2	0.0%	0	0.0%	0	
B&M, Capital Retail Park, Cardiff, CF11 8AZ	0.0%	0	0.0%	0	0.0%	0	0.0%	0	0.0%	0	0.0%	0	
B&M, Cardiff Bay Retail Park, Ferry Road, Cardiff, CF11 0JR	0.0%	0	0.0%	0	0.0%	0	0.0%	0	0.0%	0	0.0%	0	
Caerphilly Garden Centre, Old Nantgarw Road, Nantgarw, Cardiff, CF15 7UN	0.0%	0	0.0%	0	0.0%	0	0.0%	0	0.0%	0	0.0%	0	
Capital Retail Park, Leckwith Road, Cardiff, CF11 8AU	1.4%	3	3.6%	1	0.0%	0	1.5%	2	0.0%	0	0.9%	0	
Cardiff Bay Local Centre, Cardiff, CF10 5BZ	0.0%	0	0.0%	0	0.0%	0	0.0%	0	0.0%	0	0.0%	0	
Cardiff Bay Retail Park, Cardiff, CF11 0JR	3.1%	8	0.0%	0	0.0%	0	4.6%	7	0.0%	0	3.0%	1	
Cardiff City Centre Cardiff Trade Park, Hadfield	33.9% 0.0%	84 0	18.7% 0.0%	5 0	17.2% 0.0%	6 0	42.5% 0.0%	65 0	19.4% 0.0%	2 0	27.5% 0.0%	5 0	
Road, Cardiff, CF11 8AQ Church Village Centre, CF38 1PY	0.0%	0	0.0%	0	0.0%	0	0.0%	0	0.0%	0	0.0%	0	
City Link Retail Park, Cardiff, CF24 1PQ	0.5%	1	1.8%	1	0.0%	0	0.0%	0	0.0%	0	3.9%	1	
Clifton Pharmacy, Clifton Street, Cardiff, CF24 1PW	0.0%	0	0.0%	0	0.0%	0	0.0%	0	0.0%	0	0.0%	0	
Co-Op Food, Cardiff Road, Creigiau, Cardiff, CF15 9NL	0.2%	0	0.0%	0	1.3%	0	0.0%	0	0.0%	0	0.0%	0	
Costco, Capital Retail Park, Leckwith Road, Cardiff, CF11 8EG	0.0%	0	0.0%	0	0.0%	0	0.0%	0	0.0%	0	0.0%	0	
Dunelm, Cardiff Road, Upper Boat Road, Pontypridd, CF37 5BP	1.9%	5	0.0%	0	0.0%	0	3.1%	5	0.0%	0	0.0%	0	
Farmfoods, Midway Retail Park, Pontypridd, CF37 5BL	0.0%	0	0.0%	0	0.0%	0	0.0%	0	0.0%	0	0.0%	0	

Weighted:					for	Ne	xus P	lar	ning			
	Total		Zone 1		Zone 2		Zone 3		Zone 4		Zone 5	5
FW Homestores, Hadfield	0.0%	0	0.0%	0	0.0%	0	0.0%	0	0.0%	0	0.0%	0
Road, Cardiff, CF11 8AQ Glamorgan Vale Retail Park,	0.0%	0	0.0%	0	0.0%	0	0.0%	0	0.0%	0	0.0%	0
Llantrisant, CF72 8RP Grangetown Local Centre,	0.0%	0	0.0%	0	0.0%	0	0.0%	0	0.0%	0	0.0%	0
Cardiff, CF11 8NN Home Bargains, Cardiff Bay Retail Park, Ferry Road,	0.0%	0	0.0%	0	0.0%	0	0.0%	0	0.0%	0	0.0%	0
Cardiff, CF11 0JR Home Bargains, Cowbridge Road East, Canton, Cardiff, CF11 9AH (Near	0.0%	0	0.0%	0	0.0%	0	0.0%	0	0.0%	0	0.0%	0
Boots and Greggs) Iceland, Cardiff Bay Retail Park, Ferry Road, Cardiff, CF11 0JR	0.0%	0	0.0%	0	0.0%	0	0.0%	0	0.0%	0	0.0%	0
IKEA, Ferry Road, Cardiff, CF11 0XR	3.4%	9	0.0%	0	2.3%	1	4.6%	7	1.3%	0	2.6%	0
Leckwith Village Centre, CF11 8AZ	0.0%	0	0.0%	0	0.0%	0	0.0%	0	0.0%	0	0.0%	0
Leekes, Cowbridge Road, Talbot Green, Pontyclun, CF72 8XU	1.7%	4	6.7%	2	0.0%	0	1.5%	2	0.0%	0	0.0%	0
Lidl, Cardiff Bay Retail Park, Ferry Road, Cardiff, CF11 0JR	0.0%	0	0.0%	0	0.0%	0	0.0%	0	0.0%	0	0.0%	0
Lidl, Leckwith Road, Cardiff, CF11 8AZ	0.0%	0	0.0%	0	0.0%	0	0.0%	0	0.0%	0	0.0%	0
Llantrisant Town Centre	0.1%	0	0.0%	0	0.0%	0	0.0%	0	0.0%	0	0.9%	0
Lord & Butler, The Old Warehouse, Cardiff, CF11 8TT	0.0%	0	0.0%	0	0.0%	0	0.0%	0	0.0%	0	0.0%	0
Market, Portmanmoor Road, Cardiff, CF24 5HB	0.1%	0	1.0%	0	0.0%	0	0.0%	0	0.0%	0	0.0%	0
Marks and Spencer (M&S), Queen Street, St Davids Centre, Cardiff, CF10 2XG	0.0%	0	0.0%	0	0.0%	0	0.0%	0	0.0%	0	0.0%	0
Marks and Spencer (M&S), Talbot Green Shopping Park, Talbot Green, CF72 8RB	0.2%	0	0.0%	0	0.0%	0	0.0%	0	4.0%	0	0.0%	0
Midway Retail Park, Pontypridd, CF37 5BL	0.5%	1	0.0%	0	0.0%	0	0.8%	1	0.0%	0	0.0%	0
Morganstown Village Centre, CF15 8LE	0.0%	0	0.0%	0	0.0%	0	0.0%	0	0.0%	0	0.0%	0
Morrisons Superstore, Cardiff Bay, Cardiff, CF11 0JP	0.0%	0	0.0%	0	0.0%	0	0.0%	0	0.0%	0	0.0%	0
Ninian Park Local Centre, Cardiff, CF11 8ES	0.0%	0	0.0%	0	0.0%	0	0.0%	0	0.0%	0	0.0%	0
Peacocks, Albany Road, Cardiff, CF24 3LL	0.0%	0	0.0%	0	0.0%	0	0.0%	0	0.0%	0	0.0%	0
Pontcanna Local Centre, Cardiff, CF11 9ND	0.0%	0	0.0%	0	0.0%	0	0.0%	0	0.0%	0	0.0%	0
Radyr Local Centre, Cardiff Sainsbury's Superstore, Queen Street, Cardiff,	0.0% 0.0%	0	0.0% 0.0%	0	0.0% 0.0%	0	0.0% 0.0%	0	0.0% 0.0%	0	0.0% 0.0%	0
CF10 2BJ Savers, Albany Road, Cardiff, CF24 3LH	0.0%	0	0.0%	0	0.0%	0	0.0%	0	0.0%	0	0.0%	0
Screwfix, Main Avenue, Pontypridd, CF37 5UD	0.0%	0	0.0%	0	0.0%	0	0.0%	0	0.0%	0	0.0%	0
Screwfix, Penarth Road, Cardiff, CF11 8TU	0.0%	0	0.0%	0	0.0%	0	0.0%	0	0.0%	0	0.0%	0
Selco Builders Warehouse, Glynstell Close, Hadfield Road, Cardiff, CF11 8EY	0.0%	0	0.0%	0	0.0%	0	0.0%	0	0.0%	0	0.0%	0
Sheppards Pharmacy, Commercial Street, Beddau, Pontypridd, CF38 2DB	0.0%	0	0.0%	0	0.0%	0	0.0%	0	0.0%	0	0.0%	0
Sheppards Pharmacy, Dyffryn Road, Rhydyfelin,	0.0%	0	0.0%	0	0.0%	0	0.0%	0	0.0%	0	0.0%	0

Pontypridd, CF37 5RW Talbot Green Shopping Park, 1.9% 5 0.0% 0 9.6% 3 0.8% 1 0.0% 0	
Talbot Green Shopping Park, Talbot Green, Pontyclun, CF72 8LW Talbot Green Town Centre 0.3% 1 0.0% 0 2.3% 1 0.0% 0 0.0%	
Talbot Green, Pontyclun, CF72 8LW Talbot Green Town Centre 0.3% 1 0.0% 0 2.3% 1 0.0% 0 0.0%	
Tesco Extra, Gelli-Hirion	
Tesco Extra, Green Park, 2.1% 5 0.0% 0 3.6% 1 2.5% 4 0.0% 0 0.0% 0 1.5% Talbot Green, Pontyclun, CF72 8RB The Pumping Station, 0.1% 0 0.0% 0 0.0% 0 0.0% 0 0.0% 0 1.5% 0 Penarth Road, Cardiff, CF11 8TT Tongwynlais Pharmacy, 0.0% 0 0	
The Pumping Station, 0.1% 0 0.0% 0 0.0% 0 0.0% 0 0.0% 0 1.5% 0 Penarth Road, Cardiff, CF11 8TT Tongwynlais Pharmacy, 0.0% 0 0.0	
Tongwynlais Pharmacy, 0.0% 0 0	
Cardiff, CF11 8AB	
$T_{n+1}f_{n+1} + V_{n+1}f_{n+1} = C_{n+1}f_{n+1} = C_{n$	
Treforest Village Centre, 0.0% 0 0.0%	
Vale Retail Park, A473, 0.0% 0 0.0% 0 0.0% 0 0.0% 0 0.0% 0 0.0% 0 0.0% 0 Pontyclun, CF72 8PZ	
Well Pharmacy, Church 0.0% 0 0.0% 0 0.0% 0 0.0% 0 0.0% 0 0.0% 0 0.0% 0 Road, Tonteg, CF38 1EG	
Well Pharmacy, Station 0.0% 0	
Whitchurch Local Centre, 0.0% 0 0.0% 0 0.0% 0 0.0% 0 0.0% 0 0.0% 0 0.0% 0 Cardiff, CF14 1DA	
Woodland Walk, Heol 0.0% 0 0.0% 0 0.0% 0 0.0% 0 0.0% 0 0.0% 0 0.0% 0 Creigiau, Pontypridd, CF38 1BG	
Zone 4 Chase Living, A48, 0.0% 0 0.0% 0 0.0% 0 0.0% 0 0.0% 0 0.0% 0	
Cowbridge, CF71 7DT Co-Op Food, Boverton 0.0% 0 0.0% 0 0.0% 0 0.0% 0 0.0% 0 0.0% 0 Road, Llantwit Major,	
CF61 1XA Co-Op Food, Gileston Road, 0.0% 0 0.0% 0 0.0% 0 0.0% 0 0.0% 0 0.0% 0 St. Athan, Barry, CF62 4PZ	
Cowbridge Town Centre 0.9% 2 1.8% 1 0.0% 0 0.0% 0 15.2% 2 0.0% 0	
Cross Farm Nursery, 0.0% 0 0.0% 0 0.0% 0 0.0% 0 0.0% 0 0.0% 0 Cowbridge, CF71 7RN	
Llandow Trading Estate, 0.1% 0 1.0% 0 0.0% 0 0.0% 0 0.0% 0 0.0% 0 Llandow, Cowbridge, CF71 7PB	
Llantwit Major Town Centre 0.5% 1 0.0% 0 0.0% 0 0.8% 1 0.0% 0 0.0% 0 0.0% 0 Londis, Rectory Road, St 0.0% 0 0.0% 0 0.0% 0 0.0% 0 0.0% 0 0.0% 0 0.0% 0 Athan, CF62 4PF	
St Athan Village Centre 0.0% 0	
Furniture Store, Sutton Road, Llandow, CF71 7PA	
Waitrose, Birds Lane, 0.0% 0 0.0% 0 0.0% 0 0.8% 0 0.0% 0 Cowbridge, CF71 7AG Zone 5	
Brynawel Fuchsia & Garden 0.0% 0 0.0%	
Cogan Local Centre, 0.0% 0 0.0% 0 0.0% 0 0.0% 0 0.0% 0 0.0% 0 0.0% 0 Penarth, CF64 2LD	
Dinas Powys Town Centre, 0.0% 0 0.0% 0 0.0% 0 0.0% 0 0.0% 0 0.0% 0 0.0% 0 0.0%	
Ver Owen Pharmacy, 0.0% 0 0.0%	
Penarth Town Centre 1.5% 4 5.4% 2 0.0% 0 0.0% 0 4.1% 0 9.6% 2 Stanwell Road Local Centre, 0.0% 0 0.0% 0 0.0% 0 0.0% 0 0.0% 0 0.0% 0	
Penarth, CF64 3LQ Sully Village Centre, CF64 0.0% 0 0.0% 0 0.0% 0 0.0% 0 0.0% 0 0.0% 0	

Weighted:	for Nexus Planning												
	Total		Zone 1		Zone 2		Zone 3		Zone 4		Zone 5		
5SL													
Tesco Superstore, Terra Nova Way, Penarth, CF64 1SA	0.1%	0	0.0%	0	0.0%	0	0.0%	0	0.0%	0	0.9%	0	
Outside Survey Area Abergavenny Town Centre,	0.0%	0	0.0%	0	0.0%	0	0.0%	0	0.0%	0	0.0%	0	
NP7 5SD Aldi, Batchelor Road, Gabalfa, Cardiff, CF14	0.0%	0	0.0%	0	0.0%	0	0.0%	0	0.0%	0	0.0%	0	
3AX Aldi, Caerphilly Road, Cardiff, CF14 4QF	0.0%	0	0.0%	0	0.0%	0	0.0%	0	0.0%	0	0.0%	0	
Aldi, Dartington Drive, Pontprennau, Cardiff, CF23 8SQ	0.0%	0	0.0%	0	0.0%	0	0.0%	0	0.0%	0	0.0%	0	
Aldi, Treseder Way, Cardiff, CF5 5NU	0.0%	0	0.0%	0	0.0%	0	0.0%	0	0.0%	0	0.0%	0	
Argos, Colchester Avenue, Pen-y-lan, Cardiff, CF23 9XN	0.0%	0	0.0%	0	0.0%	0	0.0%	0	0.0%	0	0.0%	0	
Argos, Ynysangharad Road, Pontypridd, CF37 4DA	0.0%	0	0.0%	0	0.0%	0	0.0%	0	0.0%	0	0.0%	0	
Asda, Castle Street, Maesteg, CF34 9UN	0.0%	0	0.0%	0	0.0%	0	0.0%	0	0.0%	0	0.0%	0	
Asda, Dering Road, Pontprennau, Cardiff, CF23 8NL	0.0%	0	0.0%	0	0.0%	0	0.0%	0	0.0%	0	0.0%	0	
Asda, Pontygwindy Road, Caerphilly, CF83 3SX	1.8%	4	0.0%	0	0.0%	0	2.9%	4	0.0%	0	0.0%	0	
Asda, Pyle Industrial Estate, Pyle, Bridgend, CF33 6BU	0.0%	0	0.0%	0	0.0%	0	0.0%	0	0.0%	0	0.0%	0	
Asda, Riverside Retail Park, Aberdare, CF44 0AH	0.0%	0	0.0%	0	0.0%	0	0.0%	0	0.0%	0	0.0%	0	
B&M, Ashbourn Way, Llanishen, Cardiff, CF14 5EB	0.0%	0	0.0%	0	0.0%	0	0.0%	0	0.0%	0	0.0%	0	
B&M, John Street, Porthcawl, CF36 3BA	0.0%	0	0.0%	0	0.0%	0	0.0%	0	0.0%	0	0.0%	0	
B&M, Western Avenue Retail Park, Cardiff, CF14 3AT	0.0%	0	0.0%	0	0.0%	0	0.0%	0	0.0%	0	0.0%	0	
B&Q, Cowbridge Road West, Culverhouse Cross, Cardiff, CF5 5TG	0.0%	0	0.0%	0	0.0%	0	0.0%	0	0.0%	0	0.0%	0	
B&Q, Dering Road, Pontprennau, Cardiff, CF23 8NL	0.0%	0	0.0%	0	0.0%	0	0.0%	0	0.0%	0	0.0%	0	
B&Q, Gallagher Retail Park, Caerphilly, CF83 3NL	0.0%	0	0.0%	0	0.0%	0	0.0%	0	0.0%	0	0.0%	0	
B&Q, Ynysangharad Road, Pontypridd, CF37 4DA	0.0%	0	0.0%	0	0.0%	0	0.0%	0	0.0%	0	0.0%	0	
Barnstaple Town Centre, EX31 1HG	0.0%	0	0.0%	0	0.0%	0	0.0%	0	0.0%	0	0.0%	0	
Bath City Centre, BA1 1UG Boots, Heath Park Way,	0.0% 0.0%	0	0.0% 0.0%	0	0.0% 0.0%	0	0.0% 0.0%	0	0.0% 0.0%	0	0.0% 0.0%	0	
Cardiff, CF14 4XW Bristol City Centre, BS1	0.0%	0	0.0%	0	0.0%	0	0.0%	0	0.0%	0	0.0%	0	
1QW British Heart Foundation Furniture & Electrical, Wimborne Road,	0.0%	0	0.0%	0	0.0%	0	0.0%	0	0.0%	0	0.0%	0	
Bournemouth, BH9 2EY Brown Lennox Retail Park, Ynysangharad Road, Pontypridd, CF37 4DA	0.0%	0	0.0%	0	0.0%	0	0.0%	0	0.0%	0	0.0%	0	
Caerphilly Town Centre Canton Local Centre,	0.0% 0.0%	0	0.0% 0.0%	0	0.0% 0.0%	0	0.0% 0.0%	0	0.0% 0.0%	0	0.0% 0.0%	0	
Cardiff, CF5 1QY Cardiff Garden Centre, Newport Road, St.	0.0%	0	0.0%	0	0.0%	0	0.0%	0	0.0%	0	0.0%	0	
Mellons, Cardiff, CF3 2WJ Cardiff Gate Retail Park,	0.0%	0	0.0%	0	0.0%	0	0.0%	0	0.0%	0	0.0%	0	
Dering Road,	0.070	J	0.070	0	5.070	J	0.070	J	0.070	J	0.070	Ü	

Weighted: for Nexus Planning													
	Total		Zone 1		Zone 2		Zone 3	3	Zone 4		Zone 5		
Pontprennau, Cardiff,													
CF23 8NL Cardiff Lifestyle Shopping Park, Llanishen, Cardiff, CF14 5DY	0.0%	0	0.0%	0	0.0%	0	0.0%	0	0.0%	0	0.0%	0	
Carpet Castle, Nantgarw Road, Caerphilly, CF83	0.0%	0	0.0%	0	0.0%	0	0.0%	0	0.0%	0	0.0%	0	
1BW Central London / West End, WC2E 9JT	0.0%	0	0.0%	0	0.0%	0	0.0%	0	0.0%	0	0.0%	0	
Cirencester Town Centre, GL7 1QA	0.0%	0	0.0%	0	0.0%	0	0.0%	0	0.0%	0	0.0%	0	
Cribbs Causeway, Kessels Road, Patchway, Bristol, BS34 5DG	0.0%	0	0.0%	0	0.0%	0	0.0%	0	0.0%	0	0.0%	0	
Currys, Newport Road, Cardiff, CF23 9AD	0.0%	0	0.0%	0	0.0%	0	0.0%	0	0.0%	0	0.0%	0	
Cwmbran Town Centre, NP44 1PL	2.9%	7	0.0%	0	0.0%	0	4.6%	7	0.0%	0	0.0%	0	
Cyfarthfa Retail Park, Merthyr Tydfil, CF48 1HY	0.0%	0	0.0%	0	0.0%	0	0.0%	0	0.0%	0	0.0%	0	
District Shopping Centre, Excalibur Drive, Llanishen, Cardiff, CF14 9BB	0.0%	0	0.0%	0	0.0%	0	0.0%	0	0.0%	0	0.0%	0	
Dobbies Garden Centre, Siemens Way, Bon-y-maen, Swansea,	0.0%	0	0.0%	0	0.0%	0	0.0%	0	0.0%	0	0.0%	0	
SA7 9FT Dragon Retail Park, Newport	0.0%	0	0.0%	0	0.0%	0	0.0%	0	0.0%	0	0.0%	0	
Road, Cardiff, CF23 9AD Dunelm, Spytty Road,	0.0%	0	0.0%	0	0.0%	0	0.0%	0	0.0%	0	0.0%	0	
Newport, NP19 4QT Ely Local Centre, Cardiff,	0.0%	0	0.0%	0	0.0%	0	0.0%	0	0.0%	0	0.0%	0	
CF5 4LL Farmfoods, Cymmer Road, Porth, CF39 9BL	0.0%	0	0.0%	0	0.0%	0	0.0%	0	0.0%	0	0.0%	0	
Farmfoods, Pentwyn Road, Cardiff, CF23 7XH	0.0%	0	0.0%	0	0.0%	0	0.0%	0	0.0%	0	0.0%	0	
Farmfoods, Treseder Way, Ely, Cardiff, CF5 5NU	0.0%	0	0.0%	0	0.0%	0	0.0%	0	0.0%	0	0.0%	0	
Fforestfach Retail Park, Pontardulais Road, Cadle, Fforest-fach, Swansea, SA5 4BA	0.2%	0	0.0%	0	1.3%	0	0.0%	0	0.0%	0	0.0%	0	
Gallagher Retail Park, Parc Pontypandy, Caerphilly, CF83 3GX	0.5%	1	0.0%	0	0.0%	0	0.8%	1	0.0%	0	0.0%	0	
Go Outdoors, Newport Road, Cardiff, CF23 9AE	0.0%	0	0.0%	0	0.0%	0	0.0%	0	0.0%	0	0.0%	0	
Heathrow Airport, Longford, London, TW6 1AH	0.0%	0	0.0%	0	0.0%	0	0.0%	0	0.0%	0	0.0%	0	
Home Bargains, Cowbridge Road West, Cardiff, CF5 5TD (Near Fitspace Gym abnd Domino's Pizza)	2.7%	7	0.0%	0	0.0%	0	4.4%	7	0.0%	0	0.0%	0	
Home Bargains, Pontygwindy Road, Caerphilly, CF83 3HF	0.0%	0	0.0%	0	0.0%	0	0.0%	0	0.0%	0	0.0%	0	
Iceland, Cowbridge Road East, Canon, Cardiff, CF5 1GW	0.0%	0	0.0%	0	0.0%	0	0.0%	0	0.0%	0	0.0%	0	
In Stitches, New Road, Porthcawl, CF36 5DL	0.0%	0	0.0%	0	0.0%	0	0.0%	0	0.0%	0	0.0%	0	
Kenfig Hill Village Centre, CF33 6DL	0.0%	0	0.0%	0	0.0%	0	0.0%	0	0.0%	0	0.0%	0	
Kingston upon Thames Town Centre, KT1 1QY	0.0%	0	0.0%	0	0.0%	0	0.0%	0	0.0%	0	0.0%	0	
Lidl, Colchester Avenue, Cardiff, CF23 9AN	0.0%	0	0.0%	0	0.0%	0	0.0%	0	0.0%	0	0.0%	0	
Lidl, Cowbridge Road West, Cardiff, CF5 5TD Lidl, Station Road, Cardiff,	0.0%	0	0.0%	0	0.0%	0	0.0%	0	0.0%	0	0.0%	0	
Liui, Statioli Koau, Carulli,	0.0%	U	0.0%	U	0.0%	U	0.0%	U	0.0%	U	0.0%	U	

Weighted:					for	Ne	exus P	lar	nning			February 2023
	Total		Zone 1		Zone 2		Zone 3		Zone 4		Zone 5	
CF14 2FB												
Llandaff North Local Centre, Cardiff, CF14 2LU	0.0%	0	0.0%	0	0.0%	0	0.0%	0	0.0%	0	0.0%	0
Lloyds Pharmacy, Pisgah Street, Kenfig Hill, CF33 6BY	0.0%	0	0.0%	0	0.0%	0	0.0%	0	0.0%	0	0.0%	0
Lloys Pharmacy, Ton-Y-Felin Road,	0.0%	0	0.0%	0	0.0%	0	0.0%	0	0.0%	0	0.0%	0
Caerphilly, CF83 1PA Lowestoft Town Centre, NR32 1JB	0.0%	0	0.0%	0	0.0%	0	0.0%	0	0.0%	0	0.0%	0
Marks and Spencer (M&S), Avenue Retail Park, Rhymney River Bridge	0.0%	0	0.0%	0	0.0%	0	0.0%	0	0.0%	0	0.0%	0
Road, Cardiff, CF23 9AF Merthyr Tydfil Town Centre, CF47 8AP	0.7%	2	0.0%	0	4.7%	2	0.0%	0	0.0%	0	0.0%	0
Mind, Cowbridge Road East, Cardiff, CF5 1HD	0.0%	0	0.0%	0	0.0%	0	0.0%	0	0.0%	0	0.0%	0
Morrisons Superstore, Castle Court, Caerphilly, CF83 1XP	0.0%	0	0.0%	0	0.0%	0	0.0%	0	0.0%	0	0.0%	0
Morrisons Superstore, Newport Road, Pen-y-lan, Cardiff, CF23 9UF	0.0%	0	0.0%	0	0.0%	0	0.0%	0	0.0%	0	0.0%	0
Morrisons Superstore, Ty-Glas Road, Llanishen, Cardiff, CF14 5EP	0.0%	0	0.0%	0	0.0%	0	0.0%	0	0.0%	0	0.0%	0
Neath Town Centre	0.0%	0	0.0%	0	0.0%	0	0.0%	0	0.0%	0	0.0%	0
Nottage Village Centre	0.0%	0	0.0%	0	0.0%	0	0.0%	0	0.0%	0	0.0%	0
Oxford City Centre, OX1 3JE	0.0%	0	0.0%	0	0.0%	0	0.0%	0	0.0%	0	0.0%	0
Pembroke Dock Town Centre	0.0%	0	0.0%	0	0.0%	0	0.0%	0	0.0%	0	0.0%	0
Pontardawe Town Centre, SA8 4EB	0.0%	0	0.0%	0	0.0%	0	0.0%	0	0.0%	0	0.0%	0
Pontycymmer Village Centre, CF32 8NW Pontypridd Town Centre	0.0% 1.6%	0	0.0%	0	0.0%	0	0.0% 2.5%	0	0.0%	0	0.0%	0
Port Talbot Town Centre	0.0%	0	0.0%	0	0.0%	0	0.0%	0	0.0%	0	0.0%	0
Porth Town Centre, CF39 9PU	0.0%	0	0.0%	0	0.0%	0	0.0%	0	0.0%	0	0.0%	0
Porthcawl Town Centre Portsmouth City Centre, PO1	0.0% 0.0%	0	0.0% 0.0%	0	0.0% 0.0%	0	0.0% 0.0%	0	0.0% 0.0%	0	0.0% 0.0%	0
4RL Pyle Garden Centre, Heol Mostyn, Pyle, Bridgend,	0.0%	0	0.0%	0	0.0%	0	0.0%	0	0.0%	0	0.0%	0
CF33 6BJ Raglan Garden Centre, Abergavenny Road,	0.0%	0	0.0%	0	0.0%	0	0.0%	0	0.0%	0	0.0%	0
Raglan, Usk, NP15 2BH												
Ross on Wye Town Centre Sainsbury's Superstore,	0.0% 0.0%	0	0.0% 0.0%	0	0.0% 0.0%	0	0.0% 0.0%	0	0.0% 0.0%	0	0.0% 0.0%	0
Brown Lennox Retail Park, Pontypridd, CF37 4DA	0.070	O	0.070	U	0.070	U	0.070	Ü	0.070	O	0.070	
Sainsbury's Superstore, Colchester Avenue, Penylan, Cardiff, CF23	0.0%	0	0.0%	0	0.0%	0	0.0%	0	0.0%	0	0.0%	0
9XN Sainsbury's Superstore, District Shopping Centre, Excalibur Drive, Thornhill, Llanishen, Cardiff, CF14 9BB	1.8%	4	0.0%	0	0.0%	0	2.9%	4	0.0%	0	0.0%	0
Seager Retail Park, Newport Road, Cardiff, CF23 9AA	0.0%	0	0.0%	0	0.0%	0	0.0%	0	0.0%	0	0.0%	0
SofaSofa, Viaduct Works, Crumlin, Newport, NP11 3PL	0.0%	0	0.0%	0	0.0%	0	0.0%	0	0.0%	0	0.0%	0
Sunnyside Nursery, Chepstow Road,	0.0%	0	0.0%	0	0.0%	0	0.0%	0	0.0%	0	0.0%	0
Langstone, NP18 2JN Swansea City Centre	0.0%	0	0.0%	0	0.0%	0	0.0%	0	0.0%	0	0.0%	0

Vale of Glamorgan Household Survey for Nexus Planning

									0					•
	Total	l	Zone 1	L	Zone 2		Zone 3	3	Zone 4		Zone 5			
Swansea Enterprise Park, Llansamlet, Swansea, SA7 9RG	0.0%	0	0.0%	0	0.0%	0	0.0%	0	0.0%	0	0.0%	0		
Tesco Extra, Excelsior Road, Cardiff, CF14 3AT	0.0%	0	0.0%	0	0.0%	0	0.0%	0	0.0%	0	0.0%	0		
Tesco Superstore, Crickhowell Road, St. Mellons, Cardiff, CF3 0EF	0.0%	0	0.0%	0	0.0%	0	0.0%	0	0.0%	0	0.0%	0		
Tesco Superstore, Crossways Retail Park, Parc Pontypandy, Caerphilly, CF83 3NL	0.0%	0	0.0%	0	0.0%	0	0.0%	0	0.0%	0	0.0%	0		
Tesco Superstore, Depot Road, Aberdare, CF44 8DL	0.0%	0	0.0%	0	0.0%	0	0.0%	0	0.0%	0	0.0%	0		
The Avenue Retail Park, Newport Road, Cardiff, CF23 9AE	0.0%	0	0.0%	0	0.0%	0	0.0%	0	0.0%	0	0.0%	0		
Trago Mills, Swansea Road, Merthyr Tydfil, CF48 1HT	0.0%	0	0.0%	0	0.0%	0	0.0%	0	0.0%	0	0.0%	0		
Tredz Bikes, Enterprise Park, Castell Close, Llansamlet, Swansea, SA7 9FH	0.0%	0	0.0%	0	0.0%	0	0.0%	0	0.0%	0	0.0%	0		
Waitrose, Croescadarn Close, Pontprennau, Cardiff, CF23 8AN	0.0%	0	0.0%	0	0.0%	0	0.0%	0	0.0%	0	0.0%	0		
Wickes, Dragon Retail Park, Newport Road, Cardiff, CF23 9AD	0.0%	0	0.0%	0	0.0%	0	0.0%	0	0.0%	0	0.0%	0		
Wilko, Colchester Avenue, Pen-y-lan, Cardiff, CF23 9AN	0.9%	2	0.0%	0	0.0%	0	1.5%	2	0.0%	0	0.0%	0		
Others														
Other	0.0%	0	0.0%	0	0.0%	0	0.0%	0	0.0%	0	0.0%	0		
Abroad	0.0%	0	0.0%	0	0.0%	0	0.0%	0	0.0%	0	0.0%	0		
Internet / delivery (Don't do this type of shopping)	0.0% 0.0%	0	0.0% 0.0%	0	0.0% 0.0%	0	0.0% 0.0%	0	0.0% 0.0%	0	0.0% 0.0%	0		
(Don't know / can't remember)	0.0%	0	0.0%	0	0.0%	0	0.0%	0	0.0%	0	0.0%	0		
Weighted base:		246		28		36		153		12		19		
Sample:		211		40		38		47		44		42		

Total Zone 1 Zone 2 Zone 3 Zone 4 Zone 5

Q13	Where did you last buy goods such as toys, games, bicycles and recreational goods?
	E1 M11. 0 CET

Zone 1	0.00/	0	0.00/	0	0.00/	0	0.00/	0	0.00/	0	0.00/	0
Aldi, Brooklands Retail Park, Culverhouse Cross, Cardiff, CF5 6XW	0.0%	0	0.0%	0	0.0%	0	0.0%	0	0.0%	0	0.0%	0
Asda, Ffordd Y Mileniwm, Barry, CF62 5AT	0.5%	1	1.9%	0	0.0%	0	0.0%	0	13.8%	0	0.0%	0
B&M, Port Road, Culverhouse Cross,	0.0%	0	0.0%	0	0.0%	0	0.0%	0	0.0%	0	0.0%	0
Cardiff, CF5 6XW B&M, Waterfront Retail Park, Barry, CF63 4BA	1.1%	2	10.2%	2	0.0%	0	0.0%	0	0.0%	0	0.0%	0
Barry Town Centre	1.1%	2	9.2%	1	0.0%	0	0.0%	0	0.0%	0	1.7%	0
Boots, Holton Road, Barry, CF63 4SW	0.0%	0	0.0%	0	0.0%	0	0.0%	0	0.0%	0	0.0%	0
Briscombe Retail Park, Barry, CF63 2QW	0.0%	0	0.0%	0	0.0%	0	0.0%	0	0.0%	0	0.0%	0
BUYology, Ty Verlon Industrial Estate, Cardiff Road, Barry, CF63 2BE	0.0%	0	0.0%	0	0.0%	0	0.0%	0	0.0%	0	0.0%	0
Culverhouse Cross / Brooklands Retail Park, Cardiff, CF5 6YZ	0.2%	0	1.9%	0	0.0%	0	0.0%	0	0.0%	0	0.0%	0
Daniel Street Local Centre, Barry, CF63 1QW	0.2%	0	1.9%	0	0.0%	0	0.0%	0	0.0%	0	0.0%	0
Evans Pharmacy, Park Cresent, Barry, CF62 6HD	0.0%	0	0.0%	0	0.0%	0	0.0%	0	0.0%	0	0.0%	0
Halfords, Heol Ceiniog, Barry, CF63 4BA	0.1%	0	0.0%	0	0.0%	0	0.0%	0	0.0%	0	1.7%	0
Holton Road Local Centre, Barry, CF63 4SW	0.0%	0	0.0%	0	0.0%	0	0.0%	0	0.0%	0	0.0%	0
Home Bargains, Palmerston Road, Barry, CF63 2PE	0.7%	1	6.8%	1	0.0%	0	0.0%	0	0.0%	0	0.0%	0
Home Bargains, Thompson Street, Barry, CF63 4JN	0.2%	0	1.9%	0	0.0%	0	0.0%	0	0.0%	0	0.0%	0
Howdens, Cardiff Road, Barry, CF63 2PQ	0.0%	0	0.0%	0	0.0%	0	0.0%	0	0.0%	0	0.0%	0
Iceland, Holton Road, Barry, CF63 4HP	0.0%	0	0.0%	0	0.0%	0	0.0%	0	0.0%	0	0.0%	0
Iceland, Palmerston Road, Barry, CF63 2PE	0.0%	0	0.0%	0	0.0%	0	0.0%	0	0.0%	0	0.0%	0
Lidl, Cennin Pedr, Barry, CF63 1BP	0.0%	0	0.0%	0	0.0%	0	0.0%	0	0.0%	0	0.0%	0
Marks and Spencer (M&S), Copthorne Way, Culverhouse Cross, Cardiff, CF5 6YZ	0.0%	0	0.0%	0	0.0%	0	0.0%	0	0.0%	0	0.0%	0
Morrisons Superstore, Penny Way, Barry, CF63 4BA	0.0%	0	0.0%	0	0.0%	0	0.0%	0	0.0%	0	0.0%	0
MW Phillips Chemists, Barry Road, Barry, CF63 1BA	0.0%	0	0.0%	0	0.0%	0	0.0%	0	0.0%	0	0.0%	0
Pughs Garden Village, Port Road, Wenvoe, Cardiff, CF5 6AD	0.4%	1	3.9%	1	0.0%	0	0.0%	0	0.0%	0	0.0%	0
Rhoose Pharmacy, Fontygary Road, Rhoose, CF62 3DT	0.0%	0	0.0%	0	0.0%	0	0.0%	0	0.0%	0	0.0%	0
Rhoose Village Centre Screwfix, LDS House, TY Verlon Industrial Estate, Barry, CF63 2BE	0.0% 0.0%	0										
St. Brides Pharmacy, Ramsey Road, Barry, CF62 9DN	0.0%	0	0.0%	0	0.0%	0	0.0%	0	0.0%	0	0.0%	0
Tesco Extra, Culverhouse Cross, Cardiff, CF5 6XQ	1.1%	2	0.0%	0	0.0%	0	1.4%	1	9.2%	0	0.0%	0
Tesco Superstore, Stirling Road, Colcot, Barry, CF62 8NX	0.0%	0	0.0%	0	0.0%	0	0.0%	0	0.0%	0	0.0%	0
Toolstation, Ty Verlon Industrial Estate, Cardiff	0.0%	0	0.0%	0	0.0%	0	0.0%	0	0.0%	0	0.0%	0

Weighted:					ior	Ne	xus P	lan	ınıng			
	Total		Zone 1		Zone 2		Zone 3		Zone 4		Zone 5	
Road, Barry, CF63 2BE												
Ty Verlon Industrial Estate, Cardiff Road, Barry, CF63 2BE	0.0%	0	0.0%	0	0.0%	0	0.0%	0	0.0%	0	0.0%	0
Valegate Retail Park, Copthorne Way, Culverhouse Cross,	0.0%	0	0.0%	0	0.0%	0	0.0%	0	0.0%	0	0.0%	0
Cardiff, CF5 6EH Waterfront Retail Park, Heol	0.5%	1	1.9%	0	0.0%	0	0.0%	0	9.2%	0	1.7%	0
Ceiniog, Barry, CF63 4BA West Quay Medical Centre, Hood Road, Barry, CF62 5QN	0.0%	0	0.0%	0	0.0%	0	0.0%	0	0.0%	0	0.0%	0
Zone 2 Aberkenfig Village Centre,	0.0%	0	0.0%	0	0.0%	0	0.0%	0	0.0%	0	0.0%	0
CF32 9BA Aldi, Brackla Street,	0.0%	0	0.0%	0	0.0%	0	0.0%	0	0.0%	0	0.0%	0
Bridgend, CF31 1BZ Asda, Coychurch Road,	0.1%	0	0.0%	0	0.0%	0	0.0%	0	2.6%	0	0.0%	0
Bridgend, CF31 3AG B&M, York Place, Retail Development, Bridgend,	0.1%	0	0.0%	0	0.0%	0	0.0%	0	2.6%	0	0.0%	0
CF31 3XX B&Q, Waterton Retail Park, Royal London Park,	0.0%	0	0.0%	0	0.0%	0	0.0%	0	0.0%	0	0.0%	0
Bridgend, CF31 3TN Bridgend Designer Outlet, Derwen, Bridgend, CF32	0.4%	1	3.4%	1	0.0%	0	0.0%	0	2.6%	0	0.0%	0
9SU Bridgend Retail Park, Cowbridge Road, Pridgend CE21 2XX	0.0%	0	0.0%	0	0.0%	0	0.0%	0	0.0%	0	0.0%	0
Bridgend, CF31 3XX Bridgend Town Centre	1.2%	2	0.0%	0	7.1%	2	0.0%	0	0.0%	0	0.0%	0
Brynmenyn Village Centre, CF32 9LL	0.0%	0	0.0%	0	0.0%	0	0.0%	0	0.0%	0	0.0%	0
Coedcae Lane Industrial Estate, Coedcae Lane, Pontyclun, CF72 9HG	0.0%	0	0.0%	0	0.0%	0	0.0%	0	0.0%	0	0.0%	0
Ounelm, Waterton Road, Bridgend, CF31 3XX	0.0%	0	0.0%	0	0.0%	0	0.0%	0	0.0%	0	0.0%	0
Ewenny Garden Centre, Wick Road, Ewenny, Bridgend, CF35 5AX	0.0%	0	0.0%	0	0.0%	0	0.0%	0	0.0%	0	0.0%	0
Ewenny Village Centre	0.0%	0	0.0%	0	0.0%	0	0.0%	0	0.0%	0	0.0%	0
armfoods, Pentre Felin Retail Park, Tondu, CF32 9GP	0.0%	0	0.0%	0	0.0%	0	0.0%	0	0.0%	0	0.0%	0
Gilfach Goch Village Centre, CF39 8SP	0.0%	0	0.0%	0	0.0%	0	0.0%	0	0.0%	0	0.0%	0
Cowbridge Road, Picton Gardens, Bridgend, CF31	0.0%	0	0.0%	0	0.0%	0	0.0%	0	0.0%	0	0.0%	0
Home Bargains, Bridgend Retail Park, Retail Park, Bypass Road, Picton Close, Bridgend, CF31 3XX	0.0%	0	0.0%	0	0.0%	0	0.0%	0	0.0%	0	0.0%	0
Home Bargains, Bypass Road, Picton Close, Bridgend, CF31 3XX	0.0%	0	0.0%	0	0.0%	0	0.0%	0	0.0%	0	0.0%	0
Iome Bargains, Market Street, Bridgend, CF31 1LL	0.0%	0	0.0%	0	0.0%	0	0.0%	0	0.0%	0	0.0%	0
Home Bargains, Pentre Felin Retail Park, Maesteg Road, Bridgend, CF32 9GP	1.7%	2	0.0%	0	10.1%	2	0.0%	0	0.0%	0	0.0%	0
Homebase, Bridgend Retail Park, Cowbridge Road, Bridgend, CF31 3XX	0.0%	0	0.0%	0	0.0%	0	0.0%	0	0.0%	0	0.0%	0
Howdens, Bridgend Industrial Estate, Western Avenue, Bridgend, CF31	0.0%	0	0.0%	0	0.0%	0	0.0%	0	0.0%	0	0.0%	0

Weighted:					for	Ne	xus P	lan	ning			
	Total		Zone 1		Zone 2		Zone 3		Zone 4		Zone 5	
3RT												
Iceland, Brackla Street Centre, Bridgend, CF31 1DD	0.0%	0	0.0%	0	0.0%	0	0.0%	0	0.0%	0	0.0%	0
Laleston Gardening Club, Parkfields, Pen-y-fai, Bridgend, CF31 4NQ	0.0%	0	0.0%	0	0.0%	0	0.0%	0	0.0%	0	0.0%	0
Lidl, Bridgend Retail Park, Llys Tre Dwr, Bridgend,	0.0%	0	0.0%	0	0.0%	0	0.0%	0	0.0%	0	0.0%	0
CF31 3LG Lidl, Maesteg Road, Tondu, CF32 9DF	0.0%	0	0.0%	0	0.0%	0	0.0%	0	0.0%	0	0.0%	0
Llanharan Village Centre, CF72 9NR	0.0%	0	0.0%	0	0.0%	0	0.0%	0	0.0%	0	0.0%	0
M&S, London Road,	0.0%	0	0.0%	0	0.0%	0	0.0%	0	0.0%	0	0.0%	0
Bridgend, CF32 9SU Marie Curie Charity Shop, The Triangle, Brackla Way, Brackla, Bridgend, CF31 2LL	0.0%	0	0.0%	0	0.0%	0	0.0%	0	0.0%	0	0.0%	0
Parc Plaza Retail Park, Waterton Road, Bridgend, CF31 3XX	0.0%	0	0.0%	0	0.0%	0	0.0%	0	0.0%	0	0.0%	0
Paul Rogers Flooring, Dunraven Business Park, Coychurch Road,	0.0%	0	0.0%	0	0.0%	0	0.0%	0	0.0%	0	0.0%	0
Bridgend, CF31 3AP Pentre Felin Retail Park, Maesteg Road, Bridgend, CF32 9GP	0.0%	0	0.0%	0	0.0%	0	0.0%	0	0.0%	0	0.0%	0
Pencoed Town Centre Picton Court Retail Park,	0.0% 0.0%	0	0.0% 0.0%	0	0.0% 0.0%	0	0.0% 0.0%	0	0.0% 0.0%	0	0.0% 0.0%	0
Bridgend, CF31 3XX												
Pontyclun Town Centre Sainsbury's Superstore, The Derwen, Bridgend, CF32 9ST	0.0% 0.0%	0	0.0% 0.0%	0	0.0% 0.0%	0	0.0% 0.0%	0	0.0% 0.0%	0	0.0% 0.0%	0
Samantha B, Wick Road, Ewenny, Bridgend, CF35 5BL	0.0%	0	0.0%	0	0.0%	0	0.0%	0	0.0%	0	0.0%	0
Sarn Village Centre, CF32 9NU	0.0%	0	0.0%	0	0.0%	0	0.0%	0	0.0%	0	0.0%	0
Screwfix, Bridgend Industrial Estate,	0.0%	0	0.0%	0	0.0%	0	0.0%	0	0.0%	0	0.0%	0
Bridgend, CF31 3TB Screwfix, Coedcae Lane Industrial Estate, Coedcae Lane, Pontyclun, CF72 9HG	0.0%	0	0.0%	0	0.0%	0	0.0%	0	0.0%	0	0.0%	0
Spar, Ewenny Road,	0.0%	0	0.0%	0	0.0%	0	0.0%	0	0.0%	0	0.0%	0
Bridgend, CF31 3HP Tesco Express, Cowbridge Road, Pontyclun, CF72	0.0%	0	0.0%	0	0.0%	0	0.0%	0	0.0%	0	0.0%	0
9EE Tesco Express, Coychurch Road, Pencoed, Bridgend,	0.0%	0	0.0%	0	0.0%	0	0.0%	0	0.0%	0	0.0%	0
CF35 5NG Tesco Extra, Cowbridge Road, Bridgend, CF31 3SQ	0.0%	0	0.0%	0	0.0%	0	0.0%	0	0.0%	0	0.0%	0
Tesco Superstore, Brewery Lane, Bridgend, CF31 4AP	0.0%	0	0.0%	0	0.0%	0	0.0%	0	0.0%	0	0.0%	0
Tonyrefail Village Centre, CF39 8EN	0.0%	0	0.0%	0	0.0%	0	0.0%	0	0.0%	0	0.0%	0
Toolstation, Raven Close, Bridgend Industrial Estate,	0.0%	0	0.0%	0	0.0%	0	0.0%	0	0.0%	0	0.0%	0
Bridgend, CF31 3RJ Waterton Retail Park, Waterton Road, Bridgend,	0.0%	0	0.0%	0	0.0%	0	0.0%	0	0.0%	0	0.0%	0
CF31 3TN Well Pharmacy, Park Lane, Mill Street, Tonyrefail, CF39 8AF	0.0%	0	0.0%	0	0.0%	0	0.0%	0	0.0%	0	0.0%	0

Weighted:					for	Ne	exus l	Plar	ning				
	Total		Zone 1		Zone 2	,	Zone	3	Zone 4	ļ	Zone 5	;	
Well Pharmacy, The Triangle, Brackla,	0.0%	0	0.0%	0	0.0%	0	0.0%	0	0.0%	0	0.0%	0	
Bridgend, CF31 2LL Wickes, Crowbridge Road, Waterton Link Centre, Waterton Road, CF31 3XX	0.0%	0	0.0%	0	0.0%	0	0.0%	0	0.0%	0	0.0%	0	
Zone 3 3D Flooring Supplies, Llandough Trading Estate, Penarth Road, Llandough,	0.0%	0	0.0%	0	0.0%	0	0.0%	0	0.0%	0	0.0%	0	
Cardiff, CF11 8RR Aldi, City Link Retail Park, Cardiff, CF24 1PQ	0.0%	0	0.0%	0	0.0%	0	0.0%	0	0.0%	0	0.0%	0	
Aldi, Ferry Road, Cardiff, CF11 0JR	0.0%	0	0.0%	0	0.0%	0	0.0%	0	0.0%	0	0.0%	0	
Aldi, Glamorgan Vale Retail Park, Talbot Green,	0.6%	1	0.0%	0	3.3%	1	0.0%	0	0.0%	0	0.0%	0	
Pontyclun, CF72 8RP Aldi, Midway Retail Park,	0.0%	0	0.0%	0	0.0%	0	0.0%	0	0.0%	0	0.0%	0	
Pontypridd, CF37 5BL Arthur Llewellyn Jenkins, Mwyndy Cross, Mwyndy, Cross, Pontyclun, CF72	0.0%	0	0.0%	0	0.0%	0	0.0%	0	0.0%	0	0.0%	0	
8PN Asda, Capital Retail Park, Leckwith Road, Cardiff, CF11 8AZ	0.1%	0	0.0%	0	0.0%	0	0.0%	0	0.0%	0	1.7%	0	
Asda, Cardiff Bay Retail Park, Ferry Road, Cardiff, CF11 0JR	0.0%	0	0.0%	0	0.0%	0	0.0%	0	0.0%	0	0.0%	0	
Asda, Glamorgan Vale Retail Park, Llantrisant, CF72 8RP	3.2%	4	0.0%	0	0.0%	0	5.0%	4	0.0%	0	0.0%	0	
Asda, Longwood Drive, Coryton Roundabout, Cardiff, CF14 7EW	0.0%	0	0.0%	0	0.0%	0	0.0%	0	0.0%	0	0.0%	0	
B&M, Capital Retail Park, Cardiff, CF11 8AZ	0.0%	0	0.0%	0	0.0%	0	0.0%	0	0.0%	0	0.0%	0	
B&M, Cardiff Bay Retail Park, Ferry Road, Cardiff,	0.2%	0	0.0%	0	0.0%	0	0.0%	0	0.0%	0	3.0%	0	
CF11 0JR Caerphilly Garden Centre, Old Nantgarw Road, Nantgarw, Cardiff, CF15 7UN	0.0%	0	0.0%	0	0.0%	0	0.0%	0	0.0%	0	0.0%	0	
Capital Retail Park, Leckwith Road, Cardiff, CF11 8AU	14.3%	20	7.8%	1	16.7%	4	12.7%	11	18.3%	1	32.6%	3	
Cardiff Bay Local Centre, Cardiff, CF10 5BZ	0.0%	0	0.0%	0	0.0%	0	0.0%	0	0.0%	0	0.0%	0	
Cardiff Bay Retail Park, Cardiff, CF11 0JR	2.9%	4	12.1%	2	0.0%	0	1.4%	1	0.0%	0	11.3%	1	
Cardiff City Centre Cardiff Trade Park, Hadfield	37.9% 0.0%	54 0	19.4% 0.0%	3	18.5% 0.0%	5 0	47.2% 0.0%	43 0	24.1% 0.0%	1 0	33.1% 0.0%	3 0	
Road, Cardiff, CF11 8AQ Church Village Centre, CF38 1PY	0.0%	0	0.0%	0	0.0%	0	0.0%	0	0.0%	0	0.0%	0	
City Link Retail Park, Cardiff, CF24 1PQ	0.0%	0	0.0%	0	0.0%	0	0.0%	0	0.0%	0	0.0%	0	
Clifton Pharmacy, Clifton Street, Cardiff, CF24 1PW	0.0%	0	0.0%	0	0.0%	0	0.0%	0	0.0%	0	0.0%	0	
Co-Op Food, Cardiff Road, Creigiau, Cardiff, CF15 9NL	0.0%	0	0.0%	0	0.0%	0	0.0%	0	0.0%	0	0.0%	0	
Costco, Capital Retail Park, Leckwith Road, Cardiff, CF11 8EG	0.3%	0	1.9%	0	0.0%	0	0.0%	0	0.0%	0	1.7%	0	
Dunelm, Cardiff Road, Upper Boat Road, Pontypridd, CF37 5BP	0.0%	0	0.0%	0	0.0%	0	0.0%	0	0.0%	0	0.0%	0	
Farmfoods, Midway Retail Park, Pontypridd, CF37 5BL	0.0%	0	0.0%	0	0.0%	0	0.0%	0	0.0%	0	0.0%	0	

Weighted:					for	Ne	xus P	lar	ning			
	Total		Zone 1		Zone 2		Zone 3		Zone 4		Zone 5	
FW Homestores, Hadfield	0.0%	0	0.0%	0	0.0%	0	0.0%	0	0.0%	0	0.0%	0
Road, Cardiff, CF11 8AQ Glamorgan Vale Retail Park,	1.2%	2	0.0%	0	6.7%	2	0.0%	0	0.0%	0	0.0%	0
Llantrisant, CF72 8RP Grangetown Local Centre, Cardiff, CF11 8NN	0.0%	0	0.0%	0	0.0%	0	0.0%	0	0.0%	0	0.0%	0
Home Bargains, Cardiff Bay Retail Park, Ferry Road, Cardiff, CF11 0JR	0.4%	1	0.0%	0	0.0%	0	0.0%	0	0.0%	0	6.1%	1
Home Bargains, Cowbridge Road East, Canton, Cardiff, CF11 9AH (Near Boots and Greggs)	0.9%	1	0.0%	0	0.0%	0	1.4%	1	0.0%	0	0.0%	0
Iceland, Cardiff Bay Retail Park, Ferry Road, Cardiff, CF11 0JR	0.0%	0	0.0%	0	0.0%	0	0.0%	0	0.0%	0	0.0%	0
IKEA, Ferry Road, Cardiff, CF11 0XR	0.0%	0	0.0%	0	0.0%	0	0.0%	0	0.0%	0	0.0%	0
Leckwith Village Centre, CF11 8AZ	0.1%	0	0.0%	0	0.0%	0	0.0%	0	0.0%	0	1.7%	0
Leekes, Cowbridge Road, Talbot Green, Pontyclun, CF72 8XU	1.8%	3	0.0%	0	10.5%	3	0.0%	0	0.0%	0	0.0%	0
Lidl, Cardiff Bay Retail Park, Ferry Road, Cardiff, CF11 0JR	0.0%	0	0.0%	0	0.0%	0	0.0%	0	0.0%	0	0.0%	0
Lidl, Leckwith Road, Cardiff, CF11 8AZ	0.0%	0	0.0%	0	0.0%	0	0.0%	0	0.0%	0	0.0%	0
Llantrisant Town Centre	0.0%	0	0.0%	0	0.0%	0	0.0%	0	0.0%	0	0.0%	0
Lord & Butler, The Old Warehouse, Cardiff, CF11 8TT	0.7%	1	6.8%	1	0.0%	0	0.0%	0	0.0%	0	0.0%	0
Market, Portmanmoor Road, Cardiff, CF24 5HB	0.0%	0	0.0%	0	0.0%	0	0.0%	0	0.0%	0	0.0%	0
Marks and Spencer (M&S), Queen Street, St Davids Centre, Cardiff, CF10 2XG	0.0%	0	0.0%	0	0.0%	0	0.0%	0	0.0%	0	0.0%	0
Marks and Spencer (M&S), Talbot Green Shopping Park, Talbot Green, CF72 8RB	0.0%	0	0.0%	0	0.0%	0	0.0%	0	0.0%	0	0.0%	0
Midway Retail Park, Pontypridd, CF37 5BL	0.0%	0	0.0%	0	0.0%	0	0.0%	0	0.0%	0	0.0%	0
Morganstown Village Centre, CF15 8LE	0.0%	0	0.0%	0	0.0%	0	0.0%	0	0.0%	0	0.0%	0
Morrisons Superstore, Cardiff Bay, Cardiff, CF11 0JP	0.0%	0	0.0%	0	0.0%	0	0.0%	0	0.0%	0	0.0%	0
Ninian Park Local Centre, Cardiff, CF11 8ES	0.6%	1	0.0%	0	3.3%	1	0.0%	0	0.0%	0	0.0%	0
Peacocks, Albany Road, Cardiff, CF24 3LL	0.0%	0	0.0%	0	0.0%	0	0.0%	0	0.0%	0	0.0%	0
Pontcanna Local Centre, Cardiff, CF11 9ND	0.0%	0	0.0%	0	0.0%	0	0.0%	0	0.0%	0	0.0%	0
Radyr Local Centre, Cardiff Sainsbury's Superstore, Queen Street, Cardiff,	0.0% 0.0%	0	0.0% 0.0%	0	0.0% 0.0%	0	0.0% 0.0%	0	0.0% 0.0%	0	0.0% 0.0%	0
CF10 2BJ Savers, Albany Road,	0.0%	0	0.0%	0	0.0%	0	0.0%	0	0.0%	0	0.0%	0
Cardiff, CF24 3LH Screwfix, Main Avenue,	0.0%	0	0.0%	0	0.0%	0	0.0%	0	0.0%	0	0.0%	0
Pontypridd, CF37 5UD Screwfix, Penarth Road, Cardiff, CF11 8TU	0.0%	0	0.0%	0	0.0%	0	0.0%	0	0.0%	0	0.0%	0
Selco Builders Warehouse, Glynstell Close, Hadfield	0.0%	0	0.0%	0	0.0%	0	0.0%	0	0.0%	0	0.0%	0
Road, Cardiff, CF11 8EY Sheppards Pharmacy, Commercial Street, Beddau, Pontypridd, CF38	0.0%	0	0.0%	0	0.0%	0	0.0%	0	0.0%	0	0.0%	0
2DB Sheppards Pharmacy, Dyffryn Road, Rhydyfelin,	0.0%	0	0.0%	0	0.0%	0	0.0%	0	0.0%	0	0.0%	0

Weighted:					for	Ne	exus P	lan	ning				Febru
	Total		Zone 1		Zone 2	;	Zone 3		Zone 4		Zone 5		
Pontypridd, CF37 5RW													
Talbot Green Shopping Park, Talbot Green, Pontyclun, CF72 8LW	1.5%	2	0.0%	0	8.6%	2	0.0%	0	0.0%	0	0.0%	0	
Talbot Green Town Centre	0.0%	0	0.0%	0	0.0%	0	0.0%	0	0.0%	0	0.0%	0	
Tesco Extra, Gelli-Hirion Industrial Estate, Pontypridd, CF37 5SN	4.7%	7	0.0%	0	0.0%	0	7.5%	7	0.0%	0	0.0%	0	
Tesco Extra, Green Park, Talbot Green, Pontyclun, CF72 8RB	1.2%	2	0.0%	0	6.7%	2	0.0%	0	0.0%	0	0.0%	0	
The Pumping Station, Penarth Road, Cardiff, CF11 8TT	0.0%	0	0.0%	0	0.0%	0	0.0%	0	0.0%	0	0.0%	0	
Tongwynlais Pharmacy, Merthyr Road, Cardiff, CF15 7LF	0.0%	0	0.0%	0	0.0%	0	0.0%	0	0.0%	0	0.0%	0	
Toolstation, Sloper Road, Cardiff, CF11 8AB	0.0%	0	0.0%	0	0.0%	0	0.0%	0	0.0%	0	0.0%	0	
Treforest Village Centre, CF37 1SN	0.0%	0	0.0%	0	0.0%	0	0.0%	0	0.0%	0	0.0%	0	
Vale Retail Park, A473, Pontyclun, CF72 8PZ	0.0%	0	0.0%	0	0.0%	0	0.0%	0	0.0%	0	0.0%	0	
Well Pharmacy, Church Road, Tonteg, CF38 1EG	0.0%	0	0.0%	0	0.0%	0	0.0%	0	0.0%	0	0.0%	0	
Well Pharmacy, Station Road, Radyr, Cardiff, CF15 8AA	0.0%	0	0.0%	0	0.0%	0	0.0%	0	0.0%	0	0.0%	0	
Whitchurch Local Centre, Cardiff, CF14 1DA	0.0%	0	0.0%	0	0.0%	0	0.0%	0	0.0%	0	0.0%	0	
Woodland Walk, Heol Creigiau, Pontypridd, CF38 1BG	0.0%	0	0.0%	0	0.0%	0	0.0%	0	0.0%	0	0.0%	0	
Zone 4													
Chase Living, A48, Cowbridge, CF71 7DT	0.0%	0	0.0%	0	0.0%	0	0.0%	0	0.0%	0	0.0%	0	
Co-Op Food, Boverton Road, Llantwit Major, CF61 1XA	0.0%	0	0.0%	0	0.0%	0	0.0%	0	0.0%	0	0.0%	0	
Co-Op Food, Gileston Road, St. Athan, Barry, CF62 4PZ	0.0%	0	0.0%	0	0.0%	0	0.0%	0	0.0%	0	0.0%	0	
Cowbridge Town Centre	0.4%	1	3.4%	1	0.0%	0	0.0%	0	2.6%	0	0.0%	0	
Cross Farm Nursery, Cowbridge, CF71 7RN	0.0%	0	0.0%	0	0.0%	0	0.0%	0	0.0%	0	0.0%	0	
Llandow Trading Estate, Llandow, Cowbridge, CF71 7PB	0.0%	0	0.0%	0	0.0%	0	0.0%	0	0.0%	0	0.0%	0	
Llantwit Major Town Centre Londis, Rectory Road, St	0.8% 0.0%	1 0	0.0% 0.0%	0	3.3% 0.0%	1 0	0.0% 0.0%	0	9.8% 0.0%	0	0.0% 0.0%	0	
Athan, CF62 4PF	0.00/	0	0.00/		0.00/	0	0.00/	0	0.00/	0	0.00/	0	
St Athan Village Centre The Place for Homes Furniture Store, Sutton Road, Llandow, CF71	0.0% 0.0%	0	0.0% 0.0%	0	0.0% 0.0%	0	0.0% 0.0%	0	0.0% 0.0%	0	0.0% 0.0%	0	
7PA Waitrose, Birds Lane, Cowbridge, CF71 7AG	0.0%	0	0.0%	0	0.0%	0	0.0%	0	0.0%	0	0.0%	0	
Zone 5 Brynawel Fuchsia & Garden Centre, Sully Road, Dinas	0.0%	0	0.0%	0	0.0%	0	0.0%	0	0.0%	0	0.0%	0	
Powys, Penarth, CF64 2TR Cogan Local Centre,	0.0%	0	0.0%	0	0.0%	0	0.0%	0	0.0%	0	0.0%	0	
Penarth, CF64 2LD													
Dinas Powys Town Centre, CF64 4AA	0.1%	0	0.0%	0	0.0%	0	0.0%	0	0.0%	0	1.7%	0	
Ivor Owen Pharmacy, Cornerswell Road, Penarth, CF64 2UW	0.0%	0	0.0%	0	0.0%	0	0.0%	0	0.0%	0	0.0%	0	
Penarth Town Centre Stanwell Road Local Centre,	0.5% 0.0%	1	3.4% 0.0%	1	0.0% 0.0%	0	0.0% 0.0%	0	0.0% 0.0%	0	1.7% 0.0%	0 0	
Penarth, CF64 3LQ Sully Village Centre, CF64	0.0%	0	0.0%	0	0.0%	0	0.0%	0	0.0%	0	0.0%	0	
-													

Weighted:					for	Ne	xus P	lar	ning			
	Total		Zone 1		Zone 2		Zone 3		Zone 4		Zone 5	;
5SL												
Tesco Superstore, Terra Nova Way, Penarth, CF64 1SA	0.0%	0	0.0%	0	0.0%	0	0.0%	0	0.0%	0	0.0%	0
Outside Survey Area Abergavenny Town Centre, NP7 5SD	0.0%	0	0.0%	0	0.0%	0	0.0%	0	0.0%	0	0.0%	0
Aldi, Batchelor Road, Gabalfa, Cardiff, CF14 3AX	0.0%	0	0.0%	0	0.0%	0	0.0%	0	0.0%	0	0.0%	0
Aldi, Caerphilly Road, Cardiff, CF14 4QF	0.0%	0	0.0%	0	0.0%	0	0.0%	0	0.0%	0	0.0%	0
Aldi, Dartington Drive, Pontprennau, Cardiff, CF23 8SQ	0.0%	0	0.0%	0	0.0%	0	0.0%	0	0.0%	0	0.0%	0
Aldi, Treseder Way, Cardiff, CF5 5NU	0.0%	0	0.0%	0	0.0%	0	0.0%	0	0.0%	0	0.0%	0
Argos, Colchester Avenue, Pen-y-lan, Cardiff, CF23 9XN	0.0%	0	0.0%	0	0.0%	0	0.0%	0	0.0%	0	0.0%	0
Argos, Ynysangharad Road, Pontypridd, CF37 4DA	0.0%	0	0.0%	0	0.0%	0	0.0%	0	0.0%	0	0.0%	0
Asda, Castle Street, Maesteg, CF34 9UN	0.0%	0	0.0%	0	0.0%	0	0.0%	0	0.0%	0	0.0%	0
Asda, Dering Road, Pontprennau, Cardiff, CF23 8NL	0.0%	0	0.0%	0	0.0%	0	0.0%	0	0.0%	0	0.0%	0
Asda, Pontygwindy Road, Caerphilly, CF83 3SX	0.0%	0	0.0%	0	0.0%	0	0.0%	0	0.0%	0	0.0%	0
Asda, Pyle Industrial Estate, Pyle, Bridgend, CF33 6BU	0.0%	0	0.0%	0	0.0%	0	0.0%	0	0.0%	0	0.0%	0
Asda, Riverside Retail Park, Aberdare, CF44 0AH	0.0%	0	0.0%	0	0.0%	0	0.0%	0	0.0%	0	0.0%	0
B&M, Ashbourn Way, Llanishen, Cardiff, CF14 5EB	0.0%	0	0.0%	0	0.0%	0	0.0%	0	0.0%	0	0.0%	0
B&M, John Street, Porthcawl, CF36 3BA	0.0%	0	0.0%	0	0.0%	0	0.0%	0	0.0%	0	0.0%	0
B&M, Western Avenue Retail Park, Cardiff, CF14 3AT	0.0%	0	0.0%	0	0.0%	0	0.0%	0	0.0%	0	0.0%	0
B&Q, Cowbridge Road West, Culverhouse Cross, Cardiff, CF5 5TG	0.0%	0	0.0%	0	0.0%	0	0.0%	0	0.0%	0	0.0%	0
B&Q, Dering Road, Pontprennau, Cardiff, CF23 8NL	0.0%	0	0.0%	0	0.0%	0	0.0%	0	0.0%	0	0.0%	0
B&Q, Gallagher Retail Park, Caerphilly, CF83 3NL	0.0%	0	0.0%	0	0.0%	0	0.0%	0	0.0%	0	0.0%	0
B&Q, Ynysangharad Road, Pontypridd, CF37 4DA	0.0%	0	0.0%	0	0.0%	0	0.0%	0	0.0%	0	0.0%	0
Barnstaple Town Centre, EX31 1HG	0.9%	1	0.0%	0	0.0%	0	1.4%	1	0.0%	0	0.0%	0
Bath City Centre, BA1 1UG Boots, Heath Park Way,	0.0% 0.0%	0	0.0% 0.0%	0	0.0% 0.0%	0	0.0% 0.0%	0	0.0% 0.0%	0	0.0% 0.0%	0
Cardiff, CF14 4XW Bristol City Centre, BS1	0.0%	0	0.0%	0	0.0%	0	0.0%	0	0.0%	0	0.0%	0
1QW British Heart Foundation	0.0%	0	0.0%	0	0.0%	0	0.0%	0	0.0%	0	0.0%	0
Furniture & Electrical, Wimborne Road, Bournemouth, BH9 2EY												
Brown Lennox Retail Park, Ynysangharad Road, Pontypridd, CF37 4DA	0.0%	0	0.0%	0	0.0%	0	0.0%	0	0.0%	0	0.0%	0
Caerphilly Town Centre Canton Local Centre,	0.9% 0.0%	1	0.0% 0.0%	0	0.0% 0.0%	0	1.4% 0.0%	1	0.0% 0.0%	0	0.0% 0.0%	0
Cardiff, CF5 1QY Cardiff Garden Centre,	0.0%	0	0.0%	0	0.0%	0	0.0%	0	0.0%	0	0.0%	0
Newport Road, St. Mellons, Cardiff, CF3 2WJ	0.070	U	0.070	U	0.070	U	0.070	U	0.070	U	0.070	U
Cardiff Gate Retail Park, Dering Road,	0.0%	0	0.0%	0	0.0%	0	0.0%	0	0.0%	0	0.0%	0

Weighted:					for	Ne	xus P	lan	ning			
	Total		Zone 1		Zone 2		Zone 3		Zone 4		Zone 5	
Pontprennau, Cardiff,												
CF23 8NL Cardiff Lifestyle Shopping Park, Llanishen, Cardiff,	0.9%	1	0.0%	0	0.0%	0	1.4%	1	0.0%	0	0.0%	0
CF14 5DY Carpet Castle, Nantgarw Road, Caerphilly, CF83	0.0%	0	0.0%	0	0.0%	0	0.0%	0	0.0%	0	0.0%	0
1BW Central London / West End, WC2E 9JT	0.0%	0	0.0%	0	0.0%	0	0.0%	0	0.0%	0	0.0%	0
Cirencester Town Centre, GL7 1QA	0.0%	0	0.0%	0	0.0%	0	0.0%	0	0.0%	0	0.0%	0
Cribbs Causeway, Kessels Road, Patchway, Bristol, BS34 5DG	0.0%	0	0.0%	0	0.0%	0	0.0%	0	0.0%	0	0.0%	0
Currys, Newport Road, Cardiff, CF23 9AD	0.0%	0	0.0%	0	0.0%	0	0.0%	0	0.0%	0	0.0%	0
Cwmbran Town Centre, NP44 1PL	0.0%	0	0.0%	0	0.0%	0	0.0%	0	0.0%	0	0.0%	0
Cyfarthfa Retail Park, Merthyr Tydfil, CF48 1HY	0.0%	0	0.0%	0	0.0%	0	0.0%	0	0.0%	0	0.0%	0
District Shopping Centre, Excalibur Drive, Llanishen, Cardiff, CF14	0.0%	0	0.0%	0	0.0%	0	0.0%	0	0.0%	0	0.0%	0
9BB Dobbies Garden Centre, Siemens Way, Bon-y-maen, Swansea,	0.0%	0	0.0%	0	0.0%	0	0.0%	0	0.0%	0	0.0%	0
SA7 9FT Dragon Retail Park, Newport	0.0%	0	0.0%	0	0.0%	0	0.0%	0	0.0%	0	0.0%	0
Road, Cardiff, CF23 9AD Dunelm, Spytty Road,	0.0%	0	0.0%	0	0.0%	0	0.0%	0	0.0%	0	0.0%	0
Newport, NP19 4QT Ely Local Centre, Cardiff,	0.0%	0	0.0%	0	0.0%	0	0.0%	0	0.0%	0	0.0%	0
CF5 4LL Farmfoods, Cymmer Road, Porth, CF39 9BL	0.0%	0	0.0%	0	0.0%	0	0.0%	0	0.0%	0	0.0%	0
Farmfoods, Pentwyn Road, Cardiff, CF23 7XH	0.0%	0	0.0%	0	0.0%	0	0.0%	0	0.0%	0	0.0%	0
Farmfoods, Treseder Way, Ely, Cardiff, CF5 5NU	0.0%	0	0.0%	0	0.0%	0	0.0%	0	0.0%	0	0.0%	0
Fforestfach Retail Park, Pontardulais Road, Cadle, Fforest-fach, Swansea,	0.0%	0	0.0%	0	0.0%	0	0.0%	0	0.0%	0	0.0%	0
SA5 4BA Gallagher Retail Park, Parc Pontypandy, Caerphilly, CF83 3GX	4.9%	7	0.0%	0	0.0%	0	7.8%	7	0.0%	0	0.0%	0
Go Outdoors, Newport Road, Cardiff, CF23 9AE	0.0%	0	0.0%	0	0.0%	0	0.0%	0	0.0%	0	0.0%	0
Heathrow Airport, Longford, London, TW6 1AH	0.0%	0	0.0%	0	0.0%	0	0.0%	0	0.0%	0	0.0%	0
Home Bargains, Cowbridge Road West, Cardiff, CF5 5TD (Near Fitspace Gym	4.7%	7	0.0%	0	0.0%	0	7.5%	7	0.0%	0	0.0%	0
abnd Domino's Pizza) Home Bargains, Pontygwindy Road, Caerphilly, CF83 3HF	0.0%	0	0.0%	0	0.0%	0	0.0%	0	0.0%	0	0.0%	0
Iceland, Cowbridge Road East, Canon, Cardiff, CF5 1GW	0.0%	0	0.0%	0	0.0%	0	0.0%	0	0.0%	0	0.0%	0
In Stitches, New Road, Porthcawl, CF36 5DL	0.0%	0	0.0%	0	0.0%	0	0.0%	0	0.0%	0	0.0%	0
Kenfig Hill Village Centre, CF33 6DL	0.0%	0	0.0%	0	0.0%	0	0.0%	0	0.0%	0	0.0%	0
Kingston upon Thames Town Centre, KT1 1QY	0.0%	0	0.0%	0	0.0%	0	0.0%	0	0.0%	0	0.0%	0
Lidl, Colchester Avenue, Cardiff, CF23 9AN	0.0%	0	0.0%	0	0.0%	0	0.0%	0	0.0%	0	0.0%	0
Lidl, Cowbridge Road West, Cardiff, CF5 5TD	0.0%	0	0.0%	0	0.0%	0	0.0%	0	0.0%	0	0.0%	0
Lidl, Station Road, Cardiff,	0.0%	0	0.0%	0	0.0%	0	0.0%	0	0.0%	0	0.0%	0

Weighted:					for	Ne	exus P	lar	ınıng			February 2023
	Total		Zone 1		Zone 2		Zone 3		Zone 4		Zone 5	
CF14 2FB												
Llandaff North Local Centre, Cardiff, CF14 2LU	0.0%	0	0.0%	0	0.0%	0	0.0%	0	0.0%	0	0.0%	0
Lloyds Pharmacy, Pisgah Street, Kenfig Hill, CF33 6BY	0.0%	0	0.0%	0	0.0%	0	0.0%	0	0.0%	0	0.0%	0
Lloys Pharmacy, Ton-Y-Felin Road,	0.0%	0	0.0%	0	0.0%	0	0.0%	0	0.0%	0	0.0%	0
Caerphilly, CF83 1PA Lowestoft Town Centre, NR32 1JB	0.3%	0	0.0%	0	1.9%	0	0.0%	0	0.0%	0	0.0%	0
Marks and Spencer (M&S), Avenue Retail Park, Rhymney River Bridge	0.0%	0	0.0%	0	0.0%	0	0.0%	0	0.0%	0	0.0%	0
Road, Cardiff, CF23 9AF Merthyr Tydfil Town Centre, CF47 8AP	0.0%	0	0.0%	0	0.0%	0	0.0%	0	0.0%	0	0.0%	0
Mind, Cowbridge Road East, Cardiff, CF5 1HD	0.0%	0	0.0%	0	0.0%	0	0.0%	0	0.0%	0	0.0%	0
Morrisons Superstore, Castle Court, Caerphilly, CF83 1XP	0.0%	0	0.0%	0	0.0%	0	0.0%	0	0.0%	0	0.0%	0
Morrisons Superstore, Newport Road, Pen-y-lan, Cardiff, CF23 9UF	0.0%	0	0.0%	0	0.0%	0	0.0%	0	0.0%	0	0.0%	0
Morrisons Superstore, Ty-Glas Road, Llanishen, Cardiff, CF14 5EP	0.0%	0	0.0%	0	0.0%	0	0.0%	0	0.0%	0	0.0%	0
Neath Town Centre	0.0%	0	0.0%	0	0.0%	0	0.0%	0	0.0%	0	0.0%	0
Nottage Village Centre	0.0%	0	0.0%	0	0.0%	0	0.0%	0	0.0%	0	0.0%	0
Oxford City Centre, OX1 3JE	0.0%	0	0.0%	0	0.0%	0	0.0%	0	0.0%	0	0.0%	0
Pembroke Dock Town Centre	0.0%	0	0.0%	0	0.0%	0	0.0%	0	0.0%	0	0.0%	0
Pontardawe Town Centre, SA8 4EB	0.0%	0	0.0%	0	0.0%	0	0.0%	0	0.0%	0	0.0%	0
Pontycymmer Village Centre, CF32 8NW Pontypridd Town Centre	0.0% 2.5%	0	0.0%	0	0.0%	0	0.0%	0	0.0%	0	0.0%	0
Port Talbot Town Centre	0.0%	ó	0.0%	0	0.0%	0	0.0%	0	0.0%	0	0.0%	0
Porth Town Centre, CF39 9PU	0.0%	0	0.0%	0	0.0%	0	0.0%	0	0.0%	0	0.0%	0
Porthcawl Town Centre Portsmouth City Centre, PO1 4RL	0.1% 0.0%	0	0.0% 0.0%	0	0.0% 0.0%	0	0.0% 0.0%	0	2.6% 0.0%	0	0.0% 0.0%	0
Pyle Garden Centre, Heol Mostyn, Pyle, Bridgend,	0.1%	0	0.0%	0	0.0%	0	0.0%	0	2.6%	0	0.0%	0
CF33 6BJ Raglan Garden Centre, Abergavenny Road,	0.0%	0	0.0%	0	0.0%	0	0.0%	0	0.0%	0	0.0%	0
Raglan, Usk, NP15 2BH	0.004		0.00/		0.004		0.004		0.004		0.004	
Ross on Wye Town Centre Sainsbury's Superstore,	0.0% 0.0%	0	0.0% 0.0%	0	0.0% 0.0%	0	0.0% 0.0%	0	0.0% 0.0%	0	0.0% 0.0%	0
Brown Lennox Retail Park, Pontypridd, CF37 4DA	0.070	Ü	0.070		0.070	Ü	0.070		0.070	Ü	0.070	
Sainsbury's Superstore, Colchester Avenue, Penylan, Cardiff, CF23	0.0%	0	0.0%	0	0.0%	0	0.0%	0	0.0%	0	0.0%	0
9XN Sainsbury's Superstore, District Shopping Centre, Excalibur Drive, Thornhill, Llanishen, Cardiff, CF14 9BB	0.0%	0	0.0%	0	0.0%	0	0.0%	0	0.0%	0	0.0%	0
Seager Retail Park, Newport Road, Cardiff, CF23 9AA	0.0%	0	0.0%	0	0.0%	0	0.0%	0	0.0%	0	0.0%	0
SofaSofa, Viaduct Works, Crumlin, Newport, NP11 3PL	0.0%	0	0.0%	0	0.0%	0	0.0%	0	0.0%	0	0.0%	0
Sunnyside Nursery, Chepstow Road,	0.0%	0	0.0%	0	0.0%	0	0.0%	0	0.0%	0	0.0%	0
Langstone, NP18 2JN Swansea City Centre	0.0%	0	0.0%	0	0.0%	0	0.0%	0	0.0%	0	0.0%	0

Vale of Glamorgan Household Survey for Nexus Planning

,, eighteu.					101	_ , _			8				1 coruc	-0- 0
	Total		Zone 1		Zone 2		Zone 3		Zone 4		Zone 5			
Swansea Enterprise Park, Llansamlet, Swansea, SA7 9RG	0.0%	0	0.0%	0	0.0%	0	0.0%	0	0.0%	0	0.0%	0		
Tesco Extra, Excelsior Road, Cardiff, CF14 3AT	0.0%	0	0.0%	0	0.0%	0	0.0%	0	0.0%	0	0.0%	0		
Tesco Superstore, Crickhowell Road, St. Mellons, Cardiff, CF3 0EF	0.2%	0	1.9%	0	0.0%	0	0.0%	0	0.0%	0	0.0%	0		
Tesco Superstore, Crossways Retail Park, Parc Pontypandy, Caerphilly, CF83 3NL	0.0%	0	0.0%	0	0.0%	0	0.0%	0	0.0%	0	0.0%	0		
Tesco Superstore, Depot Road, Aberdare, CF44 8DL	0.0%	0	0.0%	0	0.0%	0	0.0%	0	0.0%	0	0.0%	0		
The Avenue Retail Park, Newport Road, Cardiff, CF23 9AE	0.0%	0	0.0%	0	0.0%	0	0.0%	0	0.0%	0	0.0%	0		
Trago Mills, Swansea Road, Merthyr Tydfil, CF48 1HT	0.0%	0	0.0%	0	0.0%	0	0.0%	0	0.0%	0	0.0%	0		
Tredz Bikes, Enterprise Park, Castell Close, Llansamlet, Swansea, SA7 9FH	0.6%	1	0.0%	0	3.3%	1	0.0%	0	0.0%	0	0.0%	0		
Waitrose, Croescadarn Close, Pontprennau, Cardiff, CF23 8AN	0.0%	0	0.0%	0	0.0%	0	0.0%	0	0.0%	0	0.0%	0		
Wickes, Dragon Retail Park, Newport Road, Cardiff, CF23 9AD	0.0%	0	0.0%	0	0.0%	0	0.0%	0	0.0%	0	0.0%	0		
Wilko, Colchester Avenue, Pen-y-lan, Cardiff, CF23 9AN	0.0%	0	0.0%	0	0.0%	0	0.0%	0	0.0%	0	0.0%	0		
Others														
Other	0.0%	0	0.0%	0	0.0%	0	0.0%	0	0.0%	0	0.0%	0		
Abroad	0.0%	0	0.0%	0	0.0%	0	0.0%	0	0.0%	0	0.0%	0		
Internet / delivery (Don't do this type of shopping)	0.0% 0.0%	0	0.0% 0.0%	0	0.0% 0.0%	0	0.0% 0.0%	0	0.0% 0.0%	0	0.0% 0.0%	0		
(Don't know / can't remember)	0.0%	0	0.0%	0	0.0%	0	0.0%	0	0.0%	0	0.0%	0		
Weighted base:		143		15		25		90		3		9		
Sample:		124		29		22		25		18		30		

Zone 2 Zone 3 Zone 4 Total Zone 1 Zone 5

Q14	Where did you last buy chemist goods, including health and beauty produ	ıcts?
	Excl. Nulls & SFT	

Zone 1	0.007		0.007	_	0.007	^	0.007	^	0.007	^	0.007	_
Aldi, Brooklands Retail Park, Culverhouse Cross, Cardiff, CF5 6XW	0.0%	0	0.0%	0	0.0%	0	0.0%	0	0.0%	0	0.0%	0
Asda, Ffordd Y Mileniwm, Barry, CF62 5AT	1.2%	5	7.6%	4	0.0%	0	0.0%	0	4.2%	1	0.0%	0
B&M, Port Road, Culverhouse Cross,	0.0%	0	0.0%	0	0.0%	0	0.0%	0	0.0%	0	0.0%	0
Cardiff, CF5 6XW B&M, Waterfront Retail Park, Barry, CF63 4BA	0.4%	2	2.8%	2	0.0%	0	0.0%	0	0.0%	0	0.0%	0
Barry Town Centre	5.5%	23	39.1%	22	0.0%	0	0.0%	0	2.5%	0	1.9%	1
Boots, Holton Road, Barry, CF63 4SW	0.1%	0	0.5%	0	0.0%	0	0.0%	0	0.0%	0	0.0%	0
Briscombe Retail Park, Barry, CF63 2QW	0.0%	0	0.0%	0	0.0%	0	0.0%	0	0.0%	0	0.0%	0
BUYology, Ty Verlon Industrial Estate, Cardiff Road, Barry, CF63 2BE	0.0%	0	0.0%	0	0.0%	0	0.0%	0	0.0%	0	0.0%	0
Culverhouse Cross / Brooklands Retail Park, Cardiff, CF5 6YZ	0.6%	2	0.0%	0	0.0%	0	1.0%	2	0.0%	0	0.5%	0
Daniel Street Local Centre, Barry, CF63 1QW	0.0%	0	0.0%	0	0.0%	0	0.0%	0	0.0%	0	0.0%	0
Evans Pharmacy, Park Cresent, Barry, CF62 6HD	0.1%	0	0.5%	0	0.0%	0	0.0%	0	0.0%	0	0.0%	0
Halfords, Heol Ceiniog, Barry, CF63 4BA	0.0%	0	0.0%	0	0.0%	0	0.0%	0	0.0%	0	0.0%	0
Holton Road Local Centre, Barry, CF63 4SW	0.1%	1	0.9%	1	0.0%	0	0.0%	0	0.0%	0	0.0%	0
Home Bargains, Palmerston Road, Barry, CF63 2PE	0.1%	1	0.9%	1	0.0%	0	0.0%	0	0.0%	0	0.0%	0
Home Bargains, Thompson Street, Barry, CF63 4JN	0.1%	0	0.5%	0	0.0%	0	0.0%	0	0.5%	0	0.0%	0
Howdens, Cardiff Road, Barry, CF63 2PQ	0.0%	0	0.0%	0	0.0%	0	0.0%	0	0.0%	0	0.0%	0
Iceland, Holton Road, Barry, CF63 4HP	0.0%	0	0.0%	0	0.0%	0	0.0%	0	0.0%	0	0.0%	0
Iceland, Palmerston Road, Barry, CF63 2PE	0.0%	0	0.0%	0	0.0%	0	0.0%	0	0.0%	0	0.0%	0
Lidl, Cennin Pedr, Barry, CF63 1BP	0.2%	1	0.0%	0	0.0%	0	0.0%	0	0.0%	0	2.3%	1
Marks and Spencer (M&S), Copthorne Way, Culverhouse Cross, Cardiff, CF5 6YZ	0.9%	4	0.0%	0	0.0%	0	0.0%	0	0.0%	0	11.2%	4
Morrisons Superstore, Penny Way, Barry, CF63 4BA	1.4%	6	6.6%	4	0.0%	0	0.0%	0	0.0%	0	6.9%	2
MW Phillips Chemists, Barry Road, Barry, CF63 1BA	0.2%	1	1.4%	1	0.0%	0	0.0%	0	0.0%	0	0.0%	0
Pughs Garden Village, Port Road, Wenvoe, Cardiff, CF5 6AD	0.0%	0	0.0%	0	0.0%	0	0.0%	0	0.0%	0	0.0%	0
Rhoose Pharmacy, Fontygary Road, Rhoose, CF62 3DT	0.4%	2	2.8%	2	0.0%	0	0.0%	0	0.0%	0	0.0%	0
Rhoose Village Centre	1.1%	5	8.2%	5	0.0%	0	0.0%	0	0.0%	0	0.0%	0
Screwfix, LDS House, TY Verlon Industrial Estate, Barry, CF63 2BE	0.0%	0	0.0%	0	0.0%	0	0.0%	0	0.0%	0	0.0%	0
St. Brides Pharmacy, Ramsey Road, Barry, CF62 9DN	0.1%	0	0.5%	0	0.0%	0	0.0%	0	0.0%	0	0.0%	0
Tesco Extra, Culverhouse Cross, Cardiff, CF5 6XQ	2.3%	9	6.0%	3	0.0%	0	2.1%	5	0.8%	0	3.9%	1
Tesco Superstore, Stirling Road, Colcot, Barry, CF62 8NX	0.2%	1	1.4%	1	0.0%	0	0.0%	0	0.5%	0	0.0%	0
Toolstation, Ty Verlon Industrial Estate, Cardiff	0.0%	0	0.0%	0	0.0%	0	0.0%	0	0.0%	0	0.0%	0

Weighted:	for Nexus Planning												
	Total		Zone 1	Zone 2			Zone 3		Zone 4		Zone 5		
Road, Barry, CF63 2BE													
Ty Verlon Industrial Estate, Cardiff Road, Barry, CF63 2BE	0.0%	0	0.0%	0	0.0%	0	0.0%	0	0.0%	0	0.0%	0	
Valegate Retail Park, Copthorne Way, Culverhouse Cross,	0.0%	0	0.0%	0	0.0%	0	0.0%	0	0.0%	0	0.0%	0	
Cardiff, CF5 6EH Waterfront Retail Park, Heol Ceiniog, Barry, CF63 4BA	0.0%	0	0.0%	0	0.0%	0	0.0%	0	0.0%	0	0.0%	0	
West Quay Medical Centre, Hood Road, Barry, CF62 5QN	0.2%	1	1.8%	1	0.0%	0	0.0%	0	0.0%	0	0.0%	0	
Zone 2	0.0%	0	0.0%	0	0.0%	0	0.0%	0	0.0%	0	0.0%	0	
Aberkenfig Village Centre, CF32 9BA													
Aldi, Brackla Street, Bridgend, CF31 1BZ	0.6%	2	0.0%	0	3.0%	2	0.0%	0	0.0%	0	0.0%	0	
Asda, Coychurch Road, Bridgend, CF31 3AG	1.8%	7	0.0%	0	7.9%	7	0.0%	0	4.2%	1	0.0%	0	
B&M, York Place, Retail Development, Bridgend, CF31 3XX	0.0%	0	0.0%	0	0.0%	0	0.0%	0	0.0%	0	0.0%	0	
B&Q, Waterton Retail Park, Royal London Park, Bridgend, CF31 3TN	0.0%	0	0.0%	0	0.0%	0	0.0%	0	0.0%	0	0.0%	0	
Bridgend Designer Outlet, Derwen, Bridgend, CF32 9SU	0.1%	1	0.9%	1	0.0%	0	0.0%	0	0.0%	0	0.0%	0	
Bridgend Retail Park, Cowbridge Road, Bridgend, CF31 3XX	0.0%	0	0.0%	0	0.0%	0	0.0%	0	0.0%	0	0.0%	0	
Bridgend Town Centre	2.7%	11	0.0%	0	12.6%	11	0.0%	0	2.1%	0	0.0%	0	
Brynmenyn Village Centre, CF32 9LL	0.0%	0	0.0%	0	0.0%	0	0.0%	0	0.0%	0	0.0%	0	
Coedcae Lane Industrial Estate, Coedcae Lane, Pontyclun, CF72 9HG	0.0%	0	0.0%	0	0.0%	0	0.0%	0	0.0%	0	0.0%	0	
Dunelm, Waterton Road,	0.0%	0	0.0%	0	0.0%	0	0.0%	0	0.0%	0	0.0%	0	
Bridgend, CF31 3XX Ewenny Garden Centre, Wick Road, Ewenny, Bridgend, CF35 5AX	0.0%	0	0.0%	0	0.0%	0	0.0%	0	0.0%	0	0.0%	0	
Ewenny Village Centre	0.0%	0	0.0%	0	0.0%	0	0.0%	0	0.0%	0	0.0%	0	
Farmfoods, Pentre Felin Retail Park, Tondu, CF32 9GP	0.0%	0	0.0%	0	0.0%	0	0.0%	0	0.0%	0	0.0%	0	
Gilfach Goch Village Centre, CF39 8SP	0.1%	0	0.0%	0	0.6%	0	0.0%	0	0.0%	0	0.0%	0	
Hernston Retail Park, Cowbridge Road, Picton Gardens, Bridgend, CF31 3XX	0.0%	0	0.0%	0	0.0%	0	0.0%	0	0.0%	0	0.0%	0	
Home Bargains, Bridgend Retail Park, Retail Park, Bypass Road, Picton Close, Bridgend, CF31 3XX	0.2%	1	0.0%	0	0.6%	0	0.0%	0	0.8%	0	0.0%	0	
Home Bargains, Bypass Road, Picton Close, Bridgend, CF31 3XX	0.0%	0	0.0%	0	0.0%	0	0.0%	0	0.0%	0	0.0%	0	
Home Bargains, Market Street, Bridgend, CF31 1LL	0.3%	1	0.0%	0	1.5%	1	0.0%	0	0.0%	0	0.0%	0	
Home Bargains, Pentre Felin Retail Park, Maesteg Road, Bridgend, CF32 9GP	0.1%	0	0.0%	0	0.0%	0	0.0%	0	2.6%	0	0.0%	0	
Homebase, Bridgend Retail Park, Cowbridge Road, Bridgend, CF31 3XX	0.0%	0	0.0%	0	0.0%	0	0.0%	0	0.0%	0	0.0%	0	
Howdens, Bridgend Industrial Estate, Western Avenue, Bridgend, CF31	0.0%	0	0.0%	0	0.0%	0	0.0%	0	0.0%	0	0.0%	0	

Weighted:					for	Ne	xus P	lar	ning			
	Total		Zone 1		Zone 2		Zone 3		Zone 4	ļ	Zone 5	5
3RT												
Iceland, Brackla Street Centre, Bridgend, CF31 1DD	0.0%	0	0.0%	0	0.0%	0	0.0%	0	0.0%	0	0.0%	0
Laleston Gardening Club, Parkfields, Pen-y-fai, Bridgend, CF31 4NQ	0.0%	0	0.0%	0	0.0%	0	0.0%	0	0.0%	0	0.0%	0
Lidl, Bridgend Retail Park, Llys Tre Dwr, Bridgend, CF31 3LG	0.6%	3	0.0%	0	3.0%	2	0.0%	0	0.9%	0	0.0%	0
Lidl, Maesteg Road, Tondu, CF32 9DF	0.0%	0	0.0%	0	0.0%	0	0.0%	0	0.0%	0	0.0%	0
Llanharan Village Centre, CF72 9NR	0.1%	0	0.0%	0	0.6%	0	0.0%	0	0.0%	0	0.0%	0
M&S, London Road, Bridgend, CF32 9SU	0.0%	0	0.0%	0	0.0%	0	0.0%	0	0.0%	0	0.0%	0
Marie Curie Charity Shop, The Triangle, Brackla Way, Brackla, Bridgend, CF31 2LL	0.0%	0	0.0%	0	0.0%	0	0.0%	0	0.0%	0	0.0%	0
Parc Plaza Retail Park, Waterton Road, Bridgend, CF31 3XX	0.0%	0	0.0%	0	0.0%	0	0.0%	0	0.0%	0	0.0%	0
Paul Rogers Flooring, Dunraven Business Park, Coychurch Road, Bridgend, CF31 3AP	0.0%	0	0.0%	0	0.0%	0	0.0%	0	0.0%	0	0.0%	0
Pentre Felin Retail Park, Maesteg Road, Bridgend, CF32 9GP	0.6%	2	0.0%	0	3.0%	2	0.0%	0	0.0%	0	0.0%	0
Pencoed Town Centre Picton Court Retail Park, Bridgend, CF31 3XX	0.9% 0.0%	4	0.0% 0.0%	0	4.2% 0.0%	4 0	0.0% 0.0%	0	0.0% 0.0%	0	0.0% 0.0%	0
Pontyclun Town Centre Sainsbury's Superstore, The Derwen, Bridgend, CF32 9ST	0.9% 0.7%	4 3	0.0% 0.0%	0	4.5% 2.7%	4 2	0.0% 0.0%	0	0.0% 2.6%	0	0.0% 0.0%	0
Samantha B, Wick Road, Ewenny, Bridgend, CF35 5BL	0.0%	0	0.0%	0	0.0%	0	0.0%	0	0.0%	0	0.0%	0
Sarn Village Centre, CF32 9NU	0.1%	0	0.0%	0	0.6%	0	0.0%	0	0.0%	0	0.0%	0
Screwfix, Bridgend Industrial Estate, Bridgend, CF31 3TB	0.0%	0	0.0%	0	0.0%	0	0.0%	0	0.0%	0	0.0%	0
Screwfix, Coedcae Lane Industrial Estate, Coedcae Lane, Pontyclun, CF72 9HG	0.0%	0	0.0%	0	0.0%	0	0.0%	0	0.0%	0	0.0%	0
Spar, Ewenny Road, Bridgend, CF31 3HP	0.0%	0	0.0%	0	0.0%	0	0.0%	0	0.0%	0	0.0%	0
Tesco Express, Cowbridge Road, Pontyclun, CF72 9EE	0.0%	0	0.0%	0	0.0%	0	0.0%	0	0.0%	0	0.0%	0
Tesco Express, Coychurch Road, Pencoed, Bridgend, CF35 5NG	0.6%	2	0.0%	0	3.0%	2	0.0%	0	0.0%	0	0.0%	0
Tesco Extra, Cowbridge Road, Bridgend, CF31 3SQ	2.1%	9	0.0%	0	10.0%	8	0.0%	0	0.9%	0	0.0%	0
Tesco Superstore, Brewery Lane, Bridgend, CF31 4AP	1.1%	5	2.8%	2	3.7%	3	0.0%	0	0.0%	0	0.0%	0
Tonyrefail Village Centre, CF39 8EN	0.4%	2	0.0%	0	2.0%	2	0.0%	0	0.0%	0	0.0%	0
Toolstation, Raven Close, Bridgend Industrial Estate, Bridgend, CF31 3RJ	0.0%	0	0.0%	0	0.0%	0	0.0%	0	0.0%	0	0.0%	0
Waterton Retail Park, Waterton Road, Bridgend, CF31 3TN	0.0%	0	0.0%	0	0.0%	0	0.0%	0	0.0%	0	0.0%	0
Well Pharmacy, Park Lane, Mill Street, Tonyrefail, CF39 8AF	0.1%	0	0.0%	0	0.6%	0	0.0%	0	0.0%	0	0.0%	0

Weighted:					for	Ne	exus I	Plan	ning				
	Total		Zone 1		Zone 2		Zone 3	3	Zone 4		Zone 5		
Well Pharmacy, The Triangle, Brackla,	1.0%	4	0.0%	0	4.9%	4	0.0%	0	0.0%	0	0.0%	0	
Bridgend, CF31 2LL Wickes, Crowbridge Road, Waterton Link Centre, Waterton Road, CF31 3XX	0.0%	0	0.0%	0	0.0%	0	0.0%	0	0.0%	0	0.0%	0	
Zone 3 3D Flooring Supplies, Llandough Trading Estate, Penarth Road, Llandough, Cardiff, CF11 8RR	0.0%	0	0.0%	0	0.0%	0	0.0%	0	0.0%	0	0.0%	0	
Aldi, City Link Retail Park, Cardiff, CF24 1PQ	0.0%	0	0.0%	0	0.0%	0	0.0%	0	0.0%	0	0.0%	0	
Aldi, Ferry Road, Cardiff, CF11 0JR	0.0%	0	0.0%	0	0.0%	0	0.0%	0	0.0%	0	0.0%	0	
Aldi, Glamorgan Vale Retail Park, Talbot Green, Pontyclun, CF72 8RP	0.0%	0	0.0%	0	0.0%	0	0.0%	0	0.0%	0	0.0%	0	
Aldi, Midway Retail Park, Pontypridd, CF37 5BL	1.1%	4	0.0%	0	0.0%	0	2.0%	4	0.0%	0	0.0%	0	
Arthur Llewellyn Jenkins, Mwyndy Cross, Mwyndy, Cross, Pontyclun, CF72 8PN	0.0%	0	0.0%	0	0.0%	0	0.0%	0	0.0%	0	0.0%	0	
Asda, Capital Retail Park, Leckwith Road, Cardiff,	0.0%	0	0.0%	0	0.0%	0	0.0%	0	0.0%	0	0.0%	0	
CF11 8AZ Asda, Cardiff Bay Retail Park, Ferry Road, Cardiff, CF11 0JR	0.1%	0	0.0%	0	0.0%	0	0.0%	0	0.0%	0	1.4%	0	
Asda, Glamorgan Vale Retail Park, Llantrisant, CF72 8RP	0.0%	0	0.0%	0	0.0%	0	0.0%	0	0.0%	0	0.0%	0	
Asda, Longwood Drive, Coryton Roundabout, Cardiff, CF14 7EW	4.1%	17	0.0%	0	0.6%	0	7.3%	16	0.0%	0	0.0%	0	
B&M, Capital Retail Park, Cardiff, CF11 8AZ	0.0%	0	0.0%	0	0.0%	0	0.0%	0	0.0%	0	0.0%	0	
B&M, Cardiff Bay Retail Park, Ferry Road, Cardiff, CF11 0JR	0.2%	1	0.0%	0	0.0%	0	0.0%	0	0.0%	0	2.8%	1	
Caerphilly Garden Centre, Old Nantgarw Road, Nantgarw, Cardiff, CF15 7UN	0.0%	0	0.0%	0	0.0%	0	0.0%	0	0.0%	0	0.0%	0	
Capital Retail Park, Leckwith Road, Cardiff, CF11 8AU	0.0%	0	0.0%	0	0.0%	0	0.0%	0	0.0%	0	0.0%	0	
Cardiff Bay Local Centre, Cardiff, CF10 5BZ	0.3%	1	0.0%	0	0.0%	0	0.6%	1	0.0%	0	0.0%	0	
Cardiff Bay Retail Park, Cardiff, CF11 0JR	3.9%	16	3.3%	2	0.0%	0	6.2%	14	0.0%	0	1.9%	1	
Cardiff City Centre Cardiff Trade Park, Hadfield Road, Cardiff, CF11 8AQ	12.2% 0.0%	50 0	3.8% 0.0%	2 0	2.0% 0.0%	2 0	20.1% 0.0%	45 0	1.7% 0.0%	0	4.5% 0.0%	1	
Church Village Centre, CF38	0.6%	3	0.0%	0	0.0%	0	1.1%	3	0.0%	0	0.0%	0	
City Link Retail Park, Cardiff, CF24 1PQ	0.0%	0	0.0%	0	0.0%	0	0.0%	0	0.0%	0	0.0%	0	
Clifton Pharmacy, Clifton Street, Cardiff, CF24 1PW	0.5%	2	0.0%	0	0.0%	0	1.0%	2	0.0%	0	0.0%	0	
Co-Op Food, Cardiff Road, Creigiau, Cardiff, CF15 9NL	0.1%	0	0.0%	0	0.6%	0	0.0%	0	0.0%	0	0.0%	0	
Costco, Capital Retail Park, Leckwith Road, Cardiff, CF11 8EG	0.0%	0	0.0%	0	0.0%	0	0.0%	0	0.0%	0	0.0%	0	
Dunelm, Cardiff Road, Upper Boat Road, Pontypridd, CF37 5BP	0.0%	0	0.0%	0	0.0%	0	0.0%	0	0.0%	0	0.0%	0	
Farmfoods, Midway Retail Park, Pontypridd, CF37 5BL	0.0%	0	0.0%	0	0.0%	0	0.0%	0	0.0%	0	0.0%	0	

Weighted:					for	Ne	xus P	lar	ning			
	Total		Zone 1		Zone 2		Zone 3		Zone 4		Zone 5	
FW Homestores, Hadfield	0.0%	0	0.0%	0	0.0%	0	0.0%	0	0.0%	0	0.0%	0
Road, Cardiff, CF11 8AQ Glamorgan Vale Retail Park, Llantrisant, CF72 8RP	0.0%	0	0.0%	0	0.0%	0	0.0%	0	0.0%	0	0.0%	0
Grangetown Local Centre, Cardiff, CF11 8NN	0.0%	0	0.0%	0	0.0%	0	0.0%	0	0.0%	0	0.0%	0
Home Bargains, Cardiff Bay Retail Park, Ferry Road, Cardiff, CF11 0JR	1.9%	8	0.0%	0	0.0%	0	3.2%	7	0.0%	0	2.3%	1
Home Bargains, Cowbridge Road East, Canton, Cardiff, CF11 9AH (Near	0.9%	4	0.0%	0	3.1%	3	0.6%	1	0.0%	0	0.0%	0
Boots and Greggs) Iceland, Cardiff Bay Retail Park, Ferry Road, Cardiff, CF11 0JR	0.0%	0	0.0%	0	0.0%	0	0.0%	0	0.0%	0	0.0%	0
IKEA, Ferry Road, Cardiff, CF11 0XR	0.0%	0	0.0%	0	0.0%	0	0.0%	0	0.0%	0	0.0%	0
Leckwith Village Centre, CF11 8AZ	0.0%	0	0.0%	0	0.0%	0	0.0%	0	0.0%	0	0.0%	0
Leekes, Cowbridge Road, Talbot Green, Pontyclun, CF72 8XU	0.0%	0	0.0%	0	0.0%	0	0.0%	0	0.0%	0	0.0%	0
Lidl, Cardiff Bay Retail Park, Ferry Road, Cardiff, CF11 0JR	0.0%	0	0.0%	0	0.0%	0	0.0%	0	0.0%	0	0.0%	0
Lidl, Leckwith Road, Cardiff, CF11 8AZ	0.0%	0	0.0%	0	0.0%	0	0.0%	0	0.0%	0	0.0%	0
Llantrisant Town Centre Lord & Butler, The Old Warehouse, Cardiff, CF11 8TT	0.0% 0.0%	0	0.0% 0.0%	0	0.0% 0.0%	0	0.0% 0.0%	0	0.5% 0.0%	0	0.0% 0.0%	0
Market, Portmanmoor Road, Cardiff, CF24 5HB	0.0%	0	0.0%	0	0.0%	0	0.0%	0	0.0%	0	0.0%	0
Marks and Spencer (M&S), Queen Street, St Davids Centre, Cardiff, CF10 2XG	0.0%	0	0.0%	0	0.0%	0	0.0%	0	0.0%	0	0.0%	0
Marks and Spencer (M&S), Talbot Green Shopping Park, Talbot Green, CF72 8RB	0.0%	0	0.0%	0	0.0%	0	0.0%	0	0.0%	0	0.0%	0
Midway Retail Park, Pontypridd, CF37 5BL	0.3%	1	0.0%	0	0.0%	0	0.6%	1	0.0%	0	0.0%	0
Morganstown Village Centre, CF15 8LE	0.0%	0	0.0%	0	0.0%	0	0.0%	0	0.0%	0	0.0%	0
Morrisons Superstore, Cardiff Bay, Cardiff, CF11 0JP	1.9%	8	0.0%	0	0.0%	0	3.2%	7	0.0%	0	2.3%	1
Ninian Park Local Centre, Cardiff, CF11 8ES	0.0%	0	0.0%	0	0.0%	0	0.0%	0	0.0%	0	0.0%	0
Peacocks, Albany Road, Cardiff, CF24 3LL	0.0%	0	0.0%	0	0.0%	0	0.0%	0	0.0%	0	0.0%	0
Pontcanna Local Centre, Cardiff, CF11 9ND	1.1%	4	0.0%	0	0.0%	0	2.0%	4	0.0%	0	0.0%	0
Radyr Local Centre, Cardiff Sainsbury's Superstore, Queen Street, Cardiff, CF10 2BJ	0.0% 0.0%	0	0.0% 0.0%	0	0.0% 0.0%	0	0.0% 0.0%	0	0.0% 0.0%	0	0.0% 0.0%	0
Savers, Albany Road, Cardiff, CF24 3LH	0.5%	2	0.0%	0	0.0%	0	1.0%	2	0.0%	0	0.0%	0
Screwfix, Main Avenue, Pontypridd, CF37 5UD	0.0%	0	0.0%	0	0.0%	0	0.0%	0	0.0%	0	0.0%	0
Screwfix, Penarth Road, Cardiff, CF11 8TU	0.0%	0	0.0%	0	0.0%	0	0.0%	0	0.0%	0	0.0%	0
Selco Builders Warehouse, Glynstell Close, Hadfield Road, Cardiff, CF11 8EY	0.0%	0	0.0%	0	0.0%	0	0.0%	0	0.0%	0	0.0%	0
Sheppards Pharmacy, Commercial Street, Beddau, Pontypridd, CF38	0.3%	1	0.0%	0	0.0%	0	0.6%	1	0.0%	0	0.0%	0
2DB Sheppards Pharmacy, Dyffryn Road, Rhydyfelin,	0.3%	1	0.0%	0	0.0%	0	0.6%	1	0.0%	0	0.0%	0

Weighted:					for	Ne	xus I	Plar	ning				
	Total		Zone 1		Zone 2	;	Zone 3	3	Zone 4		Zone	5	
Pontypridd, CF37 5RW													
Talbot Green Shopping Park, Talbot Green, Pontyclun, CF72 8LW	2.7%	11	0.0%	0	8.5%	7	1.7%	4	0.0%	0	0.0%	0	
Talbot Green Town Centre	1.2%	5	0.0%	0	0.6%	0	2.0%	4	0.5%	0	0.0%	0	
Tesco Extra, Gelli-Hirion Industrial Estate, Pontypridd, CF37 5SN	3.7%	15	0.0%	0	0.0%	0	6.8%	15	0.0%	0	0.0%	0	
Tesco Extra, Green Park, Talbot Green, Pontyclun, CF72 8RB	3.0%	12	0.0%	0	10.1%	8	1.7%	4	0.0%	0	0.0%	0	
The Pumping Station, Penarth Road, Cardiff, CF11 8TT	0.0%	0	0.0%	0	0.0%	0	0.0%	0	0.0%	0	0.0%	0	
Tongwynlais Pharmacy, Merthyr Road, Cardiff, CF15 7LF	0.5%	2	0.0%	0	0.0%	0	1.0%	2	0.0%	0	0.0%	0	
Toolstation, Sloper Road, Cardiff, CF11 8AB	0.0%	0	0.0%	0	0.0%	0	0.0%	0	0.0%	0	0.0%	0	
Treforest Village Centre, CF37 1SN	0.3%	1	0.0%	0	0.0%	0	0.6%	1	0.0%	0	0.0%	0	
Vale Retail Park, A473, Pontyclun, CF72 8PZ	0.0%	0	0.0%	0	0.0%	0	0.0%	0	0.0%	0	0.0%	0	
Well Pharmacy, Church Road, Tonteg, CF38 1EG	0.5%	2	0.0%	0	0.0%	0	1.0%	2	0.0%	0	0.0%	0	
Well Pharmacy, Station Road, Radyr, Cardiff, CF15 8AA	1.6%	7	0.0%	0	0.0%	0	3.0%	7	0.0%	0	0.0%	0	
Whitchurch Local Centre, Cardiff, CF14 1DA	0.6%	3	0.0%	0	0.0%	0	1.1%	3	0.0%	0	0.0%	0	
Woodland Walk, Heol Creigiau, Pontypridd, CF38 1BG	0.0%	0	0.0%	0	0.0%	0	0.0%	0	0.0%	0	0.0%	0	
Zone 4													
Chase Living, A48, Cowbridge, CF71 7DT	0.0%	0	0.0%	0	0.0%	0	0.0%	0	0.0%	0	0.0%	0	
Co-Op Food, Boverton Road, Llantwit Major, CF61 1XA	0.1%	0	0.0%	0	0.0%	0	0.0%	0	2.5%	0	0.0%	0	
Co-Op Food, Gileston Road, St. Athan, Barry, CF62 4PZ	0.3%	1	0.0%	0	0.0%	0	0.0%	0	2.5%	0	2.7%	1	
Cowbridge Town Centre Cross Farm Nursery,	1.8% 0.0%	7 0	6.2% 0.0%	3	0.0% 0.0%	0	0.0% 0.0%	0	22.0% 0.0%	4 0	0.0% 0.0%	0	
Cowbridge, CF71 7RN Llandow Trading Estate, Llandow, Cowbridge,	0.0%	0	0.0%	0	0.0%	0	0.0%	0	0.0%	0	0.0%	0	
CF71 7PB	2.10/	0	0.00/	0	0.00/	0	0.60/		20.00/	7	0.00/	0	
Llantwit Major Town Centre Londis, Rectory Road, St Athan, CF62 4PF	2.1% 0.0%	9	0.0% 0.0%	0	0.0% 0.0%	0	0.6% 0.0%	1	39.0% 0.0%	7 0	0.0% 0.0%	0	
St Athan Village Centre The Place for Homes Furniture Store, Sutton Road, Llandow, CF71 7PA	0.0% 0.0%	0	0.0% 0.0%	0	0.0% 0.0%	0	0.0% 0.0%	0	0.0% 0.0%	0	0.0% 0.0%	0	
Waitrose, Birds Lane, Cowbridge, CF71 7AG	0.5%	2	0.0%	0	0.0%	0	0.0%	0	5.7%	1	2.7%	1	
Zone 5 Brynawel Fuchsia & Garden Centre, Sully Road, Dinas Powys, Penarth, CF64 2TR	0.0%	0	0.0%	0	0.0%	0	0.0%	0	0.0%	0	0.0%	0	
Cogan Local Centre, Penarth, CF64 2LD	0.0%	0	0.0%	0	0.0%	0	0.0%	0	0.0%	0	0.0%	0	
Dinas Powys Town Centre, CF64 4AA	0.5%	2	0.0%	0	0.0%	0	0.0%	0	0.0%	0	7.1%	2	
Ivor Owen Pharmacy, Cornerswell Road, Penarth, CF64 2UW	0.1%	0	0.0%	0	0.0%	0	0.0%	0	0.0%	0	1.0%	0	
Penarth Town Centre Stanwell Road Local Centre,	3.4% 0.0%	14 0	0.5% 0.0%	0	0.0% 0.0%	0	1.1% 0.0%	3 0	0.0% 0.0%	0	35.6% 0.5%	11 0	
Penarth, CF64 3LQ Sully Village Centre, CF64	0.0%	0	0.0%	0	0.0%	0	0.0%	0	0.0%	0	0.5%	0	

Weighted:					for	Ne	exus P	lar	ning			
	Total		Zone 1		Zone 2		Zone 3		Zone 4		Zone 5	;
5SL												
Tesco Superstore, Terra Nova Way, Penarth, CF64 1SA	0.6%	2	0.0%	0	0.0%	0	0.0%	0	0.0%	0	7.6%	2
Outside Survey Area Abergavenny Town Centre, NP7 5SD	0.0%	0	0.0%	0	0.0%	0	0.0%	0	0.0%	0	0.0%	0
Aldi, Batchelor Road, Gabalfa, Cardiff, CF14	0.0%	0	0.0%	0	0.0%	0	0.0%	0	0.0%	0	0.0%	0
3AX Aldi, Caerphilly Road, Cardiff, CF14 4QF	0.9%	4	0.0%	0	0.0%	0	1.6%	4	0.0%	0	0.0%	0
Aldi, Dartington Drive, Pontprennau, Cardiff, CF23 8SQ	0.0%	0	0.0%	0	0.0%	0	0.0%	0	0.0%	0	0.0%	0
Aldi, Treseder Way, Cardiff, CF5 5NU	0.0%	0	0.0%	0	0.0%	0	0.0%	0	0.0%	0	0.0%	0
Argos, Colchester Avenue, Pen-y-lan, Cardiff, CF23 9XN	0.0%	0	0.0%	0	0.0%	0	0.0%	0	0.0%	0	0.0%	0
Argos, Ynysangharad Road, Pontypridd, CF37 4DA	0.0%	0	0.0%	0	0.0%	0	0.0%	0	0.0%	0	0.0%	0
Asda, Castle Street, Maesteg, CF34 9UN	0.0%	0	0.0%	0	0.0%	0	0.0%	0	0.0%	0	0.0%	0
Asda, Dering Road, Pontprennau, Cardiff, CF23 8NL	0.0%	0	0.0%	0	0.0%	0	0.0%	0	0.0%	0	0.0%	0
Asda, Pontygwindy Road, Caerphilly, CF83 3SX	0.3%	1	0.0%	0	0.0%	0	0.6%	1	0.0%	0	0.0%	0
Asda, Pyle Industrial Estate, Pyle, Bridgend, CF33 6BU	0.0%	0	0.0%	0	0.0%	0	0.0%	0	0.0%	0	0.0%	0
Asda, Riverside Retail Park, Aberdare, CF44 0AH	0.0%	0	0.0%	0	0.0%	0	0.0%	0	0.0%	0	0.0%	0
B&M, Ashbourn Way, Llanishen, Cardiff, CF14 5EB	0.0%	0	0.0%	0	0.0%	0	0.0%	0	0.0%	0	0.0%	0
B&M, John Street, Porthcawl, CF36 3BA	0.0%	0	0.0%	0	0.0%	0	0.0%	0	0.0%	0	0.0%	0
B&M, Western Avenue Retail Park, Cardiff, CF14 3AT	0.0%	0	0.0%	0	0.0%	0	0.0%	0	0.0%	0	0.0%	0
B&Q, Cowbridge Road West, Culverhouse Cross, Cardiff, CF5 5TG	0.0%	0	0.0%	0	0.0%	0	0.0%	0	0.0%	0	0.0%	0
B&Q, Dering Road, Pontprennau, Cardiff,	0.0%	0	0.0%	0	0.0%	0	0.0%	0	0.0%	0	0.0%	0
CF23 8NL B&Q, Gallagher Retail Park,	0.0%	0	0.0%	0	0.0%	0	0.0%	0	0.0%	0	0.0%	0
Caerphilly, CF83 3NL B&Q, Ynysangharad Road, Pontypridd, CF37 4DA	0.0%	0	0.0%	0	0.0%	0	0.0%	0	0.0%	0	0.0%	0
Barnstaple Town Centre, EX31 1HG	0.0%	0	0.0%	0	0.0%	0	0.0%	0	0.0%	0	0.0%	0
Bath City Centre, BA1 1UG Boots, Heath Park Way,	0.0% 1.1%	0 4	0.0% 0.0%	0	0.0% 0.0%	0	0.0% 2.0%	0 4	0.0% 0.0%	0	0.0% 0.0%	0
Cardiff, CF14 4XW Bristol City Centre, BS1 1QW	0.0%	0	0.0%	0	0.0%	0	0.0%	0	0.0%	0	0.0%	0
British Heart Foundation Furniture & Electrical, Wimborne Road,	0.0%	0	0.0%	0	0.0%	0	0.0%	0	0.0%	0	0.0%	0
Bournemouth, BH9 2EY Brown Lennox Retail Park, Ynysangharad Road, Pontypridd, CF37 4DA	0.0%	0	0.0%	0	0.0%	0	0.0%	0	0.0%	0	0.0%	0
Caerphilly Town Centre Canton Local Centre,	0.5% 0.0%	2 0	0.0% 0.0%	0	0.0% 0.0%	0	1.0% 0.0%	2	0.0% 0.0%	0	0.0% 0.0%	0
Cardiff, CF5 1QY Cardiff Garden Centre, Newport Road, St. Mellons, Cardiff, CF3	0.0%	0	0.0%	0	0.0%	0	0.0%	0	0.0%	0	0.0%	0
2WJ Cardiff Gate Retail Park, Dering Road,	0.0%	0	0.0%	0	0.0%	0	0.0%	0	0.0%	0	0.0%	0

Weighted:					for	Ne	exus P	lar	ning				Februar
	Total		Zone 1		Zone 2		Zone 3		Zone 4		Zone 5		
Pontprennau, Cardiff,													
CF23 8NL Cardiff Lifestyle Shopping Park, Llanishen, Cardiff,	1.6%	7	0.0%	0	0.0%	0	3.0%	7	0.0%	0	0.0%	0	
CF14 5DY Carpet Castle, Nantgarw Road, Caerphilly, CF83	0.0%	0	0.0%	0	0.0%	0	0.0%	0	0.0%	0	0.0%	0	
1BW Central London / West End, WC2E 9JT	0.0%	0	0.0%	0	0.0%	0	0.0%	0	0.0%	0	0.0%	0	
Cirencester Town Centre, GL7 1QA	0.0%	0	0.0%	0	0.0%	0	0.0%	0	0.0%	0	0.0%	0	
Cribbs Causeway, Kessels Road, Patchway, Bristol, BS34 5DG	0.0%	0	0.0%	0	0.0%	0	0.0%	0	0.0%	0	0.0%	0	
Currys, Newport Road, Cardiff, CF23 9AD	0.0%	0	0.0%	0	0.0%	0	0.0%	0	0.0%	0	0.0%	0	
Cwmbran Town Centre, NP44 1PL	0.0%	0	0.0%	0	0.0%	0	0.0%	0	0.0%	0	0.0%	0	
Cyfarthfa Retail Park, Merthyr Tydfil, CF48 1HY	0.0%	0	0.0%	0	0.0%	0	0.0%	0	0.0%	0	0.0%	0	
District Shopping Centre, Excalibur Drive, Llanishen, Cardiff, CF14 9BB	0.3%	1	0.0%	0	0.0%	0	0.6%	1	0.0%	0	0.0%	0	
Dobbies Garden Centre, Siemens Way, Bon-y-maen, Swansea,	0.0%	0	0.0%	0	0.0%	0	0.0%	0	0.0%	0	0.0%	0	
SA7 9FT	0.00/	0	0.00/	0	0.00/	0	0.00/	0	0.00/	0	0.00/	0	
Dragon Retail Park, Newport Road, Cardiff, CF23 9AD Dunelm, Spytty Road,	0.0%	0	0.0%	0	0.0%	0	0.0%	0	0.0%	0	0.0%	0	
Newport, NP19 4QT Ely Local Centre, Cardiff,	0.0%	1	0.0%	1	0.0%	0	0.0%	0	0.0%	0	0.0%	0	
CF5 4LL Farmfoods, Cymmer Road,	0.1%	0	0.9%	0	0.0%	0	0.0%	0	0.0%	0	0.0%	0	
Porth, CF39 9BL Farmfoods, Pentwyn Road,	0.0%	0	0.0%	0	0.0%	0	0.0%	0	0.0%	0	0.0%	0	
Cardiff, CF23 7XH Farmfoods, Treseder Way,	0.0%	0	0.0%	0	0.0%	0	0.0%	0	0.0%	0	0.0%	0	
Ely, Cardiff, CF5 5NU													
Fforestfach Retail Park, Pontardulais Road, Cadle, Fforest-fach, Swansea, SA5 4BA	0.0%	0	0.0%	0	0.0%	0	0.0%	0	0.0%	0	0.0%	0	
Gallagher Retail Park, Parc Pontypandy, Caerphilly, CF83 3GX	0.0%	0	0.0%	0	0.0%	0	0.0%	0	0.0%	0	0.0%	0	
Go Outdoors, Newport Road, Cardiff, CF23 9AE	0.0%	0	0.0%	0	0.0%	0	0.0%	0	0.0%	0	0.0%	0	
Heathrow Airport, Longford, London, TW6 1AH	0.0%	0	0.0%	0	0.0%	0	0.0%	0	0.0%	0	0.0%	0	
Home Bargains, Cowbridge Road West, Cardiff, CF5 5TD (Near Fitspace Gym	1.6%	7	0.0%	0	0.0%	0	3.0%	7	0.0%	0	0.0%	0	
abnd Domino's Pizza) Home Bargains, Pontygwindy Road,	0.1%	0	0.0%	0	0.0%	0	0.0%	0	2.6%	0	0.0%	0	
Caerphilly, CF83 3HF Iceland, Cowbridge Road East, Canon, Cardiff, CF5 1GW	0.0%	0	0.0%	0	0.0%	0	0.0%	0	0.0%	0	0.0%	0	
In Stitches, New Road, Porthcawl, CF36 5DL	0.0%	0	0.0%	0	0.0%	0	0.0%	0	0.0%	0	0.0%	0	
Kenfig Hill Village Centre, CF33 6DL	0.6%	2	0.0%	0	3.0%	2	0.0%	0	0.0%	0	0.0%	0	
Kingston upon Thames Town Centre, KT1 1QY	0.0%	0	0.0%	0	0.0%	0	0.0%	0	0.0%	0	0.0%	0	
Lidl, Colchester Avenue, Cardiff, CF23 9AN	0.0%	0	0.0%	0	0.0%	0	0.0%	0	0.0%	0	0.0%	0	
Lidl, Cowbridge Road West, Cardiff, CF5 5TD	0.0%	0	0.0%	0	0.0%	0	0.0%	0	0.0%	0	0.0%	0	
Lidl, Station Road, Cardiff,	0.0%	0	0.0%	0	0.0%	0	0.0%	0	0.0%	0	0.0%	0	

Weighted:					for	Ne	exus P	lar	nning			Feb	ruary 2023
	Total		Zone 1		Zone 2		Zone 3		Zone 4		Zone 5		
CF14 2FB													
Llandaff North Local Centre, Cardiff, CF14 2LU	0.3%	1	0.0%	0	0.0%	0	0.6%	1	0.0%	0	0.0%	0	
Lloyds Pharmacy, Pisgah Street, Kenfig Hill, CF33 6BY	0.1%	0	0.0%	0	0.6%	0	0.0%	0	0.0%	0	0.0%	0	
Lloys Pharmacy, Ton-Y-Felin Road,	0.3%	1	0.0%	0	0.0%	0	0.6%	1	0.0%	0	0.0%	0	
Caerphilly, CF83 1PA Lowestoft Town Centre, NR32 1JB	0.0%	0	0.0%	0	0.0%	0	0.0%	0	0.0%	0	0.0%	0	
Marks and Spencer (M&S), Avenue Retail Park, Rhymney River Bridge	0.0%	0	0.0%	0	0.0%	0	0.0%	0	0.0%	0	0.0%	0	
Road, Cardiff, CF23 9AF Merthyr Tydfil Town Centre,	0.0%	0	0.0%	0	0.0%	0	0.0%	0	0.0%	0	0.0%	0	
CF47 8AP Mind, Cowbridge Road East, Cardiff, CF5 1HD	0.0%	0	0.0%	0	0.0%	0	0.0%	0	0.0%	0	0.0%	0	
Morrisons Superstore, Castle Court, Caerphilly, CF83 1XP	0.0%	0	0.0%	0	0.0%	0	0.0%	0	0.0%	0	0.0%	0	
Morrisons Superstore, Newport Road, Pen-y-lan,	0.0%	0	0.0%	0	0.0%	0	0.0%	0	0.0%	0	0.0%	0	
Cardiff, CF23 9UF Morrisons Superstore, Ty-Glas Road, Llanishen, Cardiff, CF14 5EP	0.0%	0	0.0%	0	0.0%	0	0.0%	0	0.0%	0	0.0%	0	
Neath Town Centre	0.0%	0	0.0%	0	0.0%	0	0.0%	0	0.0%	0	0.0%	0	
Nottage Village Centre	0.0%	0	0.0%	0	0.0%	0	0.0%	0	0.0%	0	0.0%	0	
Oxford City Centre, OX1	0.0%	0	0.0%	0	0.0%	0	0.0%	0	0.0%	0	0.0%	0	
3JE Pembroke Dock Town Centre	0.0%	0	0.0%	0	0.0%	0	0.0%	0	0.0%	0	0.0%	0	
Pontardawe Town Centre, SA8 4EB	0.0%	0	0.0%	0	0.0%	0	0.0%	0	0.0%	0	0.0%	0	
Pontycymmer Village Centre, CF32 8NW Pontypridd Town Centre	0.0% 1.5%	0	0.0%	0	0.0%	0	0.0% 2.7%	0	0.0%	0	0.0%	0	
Pontypridd Town Centre Port Talbot Town Centre	0.0%	6 0	0.0% 0.0%	0	0.0%	0	0.0%	6 0	0.5%	0	0.0%	0	
Porth Town Centre, CF39 9PU	0.0%	Ö	0.0%	0	0.0%	0	0.0%	Ö	0.0%	0	0.0%	0	
Porthcawl Town Centre Portsmouth City Centre, PO1 4RL	0.5% 0.0%	2 0	0.0% 0.0%	0	2.5% 0.0%	2	0.0% 0.0%	0	0.0% 0.0%	0	0.0% 0.0%	0	
Pyle Garden Centre, Heol Mostyn, Pyle, Bridgend,	0.0%	0	0.0%	0	0.0%	0	0.0%	0	0.0%	0	0.0%	0	
CF33 6BJ Raglan Garden Centre, Abergavenny Road,	0.0%	0	0.0%	0	0.0%	0	0.0%	0	0.0%	0	0.0%	0	
Raglan, Usk, NP15 2BH Ross on Wye Town Centre	0.0%	0	0.0%	0	0.0%	0	0.0%	0	0.0%	0	0.0%	0	
Sainsbury's Superstore, Brown Lennox Retail Park, Pontypridd, CF37	1.7%	7	0.0%	0	0.0%	0	3.2%	7	0.0%	0	0.0%	0	
4DA Sainsbury's Superstore, Colchester Avenue, Penylan, Cardiff, CF23	0.5%	2	0.0%	0	0.0%	0	1.0%	2	0.0%	0	0.0%	0	
9XN Sainsbury's Superstore, District Shopping Centre, Excalibur Drive, Thornhill, Llanishen,	0.0%	0	0.0%	0	0.0%	0	0.0%	0	0.0%	0	0.0%	0	
Cardiff, CF14 9BB Seager Retail Park, Newport	0.0%	0	0.0%	0	0.0%	0	0.0%	0	0.0%	0	0.0%	0	
Road, Cardiff, CF23 9AA SofaSofa, Viaduct Works, Crumlin, Newport, NP11 3PL	0.0%	0	0.0%	0	0.0%	0	0.0%	0	0.0%	0	0.0%	0	
Sunnyside Nursery, Chepstow Road,	0.0%	0	0.0%	0	0.0%	0	0.0%	0	0.0%	0	0.0%	0	
Langstone, NP18 2JN Swansea City Centre	0.0%	0	0.0%	0	0.0%	0	0.0%	0	0.0%	0	0.0%	0	

									- 0			<u> </u>
	Total	l	Zone 1		Zone 2		Zone 3	•	Zone 4		Zone 5	
Swansea Enterprise Park, Llansamlet, Swansea, SA7 9RG	0.0%	0	0.0%	0	0.0%	0	0.0%	0	0.0%	0	0.0%	0
Tesco Extra, Excelsior Road, Cardiff, CF14 3AT	1.8%	7	0.0%	0	0.0%	0	3.3%	7	0.0%	0	0.0%	0
Tesco Superstore, Crickhowell Road, St. Mellons, Cardiff, CF3 0EF	0.0%	0	0.0%	0	0.0%	0	0.0%	0	0.0%	0	0.0%	0
Tesco Superstore, Crossways Retail Park, Parc Pontypandy, Caerphilly, CF83 3NL	1.7%	7	0.0%	0	0.0%	0	3.2%	7	0.0%	0	0.0%	0
Tesco Superstore, Depot Road, Aberdare, CF44 8DL	0.0%	0	0.0%	0	0.0%	0	0.0%	0	0.0%	0	0.0%	0
The Avenue Retail Park, Newport Road, Cardiff, CF23 9AE	0.0%	0	0.0%	0	0.0%	0	0.0%	0	0.0%	0	0.0%	0
Trago Mills, Swansea Road, Merthyr Tydfil, CF48 1HT	0.0%	0	0.0%	0	0.0%	0	0.0%	0	0.0%	0	0.0%	0
Tredz Bikes, Enterprise Park, Castell Close, Llansamlet, Swansea, SA7 9FH	0.0%	0	0.0%	0	0.0%	0	0.0%	0	0.0%	0	0.0%	0
Waitrose, Croescadarn Close, Pontprennau, Cardiff, CF23 8AN	0.0%	0	0.0%	0	0.0%	0	0.0%	0	0.0%	0	0.0%	0
Wickes, Dragon Retail Park, Newport Road, Cardiff, CF23 9AD	0.0%	0	0.0%	0	0.0%	0	0.0%	0	0.0%	0	0.0%	0
Wilko, Colchester Avenue, Pen-y-lan, Cardiff, CF23 9AN	0.0%	0	0.0%	0	0.0%	0	0.0%	0	0.0%	0	0.0%	0
Others												
Other	0.0%	0	0.0%	0	0.0%	0	0.0%	0	0.0%	0	0.0%	0
Abroad	0.0%	0	0.0%	0	0.0%	0	0.0%	0	0.0%	0	0.0%	0
Internet / delivery	0.0%	0	0.0%	0	0.0%	0	0.0%	0	0.0%	0	0.0%	0
(Don't do this type of shopping)	0.0%	0	0.0%	0	0.0%	0	0.0%	0	0.0%	0	0.0%	0
(Don't know / can't remember)	0.0%	0	0.0%	0	0.0%	0	0.0%	0	0.0%	0	0.0%	0
Weighted base:		412		55		84		223		19		31
Sample:		410		85		81		78		79		87

Total Zone 1 Zone 2 Zone 3 Zone 4 Zone 5

Q15 Where did you last buy electrical items, such as televisions, washing machines and computers?

0.0%	~										
0.0%	~										
	0	0.0%	0	0.0%	0	0.0%	0	0.0%	0	0.0%	0
0.9%	2	7.0%	2	0.0%	0	0.0%	0	4.2%	0	0.0%	0
0.0%	0	0.0%	0	0.0%	0	0.0%	0	0.0%	0	0.0%	0
0.2%	1	1.9%	1	0.0%	0	0.0%	0	0.0%	0	0.0%	0
1.5% 0.0%	4	11.0% 0.0%	3	0.0% 0.0%	0	0.0% 0.0%	0	0.0% 0.0%	0	3.6% 0.0%	1
0.0%	0	0.0%	0	0.0%	0	0.0%	0	0.0%	0	0.0%	0
0.0%	0	0.0%	0	0.0%	0	0.0%	0	0.0%	0	0.0%	0
13.6%	31	37.7%	10	6.1%	2	6.8%	10	17.2%	1	49.6%	8
0.0%	0	0.0%	0	0.0%	0	0.0%	0	0.0%	0	0.0%	0
0.0%	0	0.0%	0	0.0%	0	0.0%	0	0.0%	0	0.0%	0
0.0%	0	0.0%	0	0.0%	0	0.0%	0	0.0%	0	0.0%	0
											0
											0
											0
											0
											0
											0
											0
		0.07.0				****			_		
0.1%	0	1.1%	0	0.0%	0	0.0%	0	0.0%	0	0.0%	0
0.0%	0	0.0%	0	0.0%	0	0.0%	0	0.0%	0	0.0%	0
0.0%	0	0.0%	0	0.0%	0	0.0%	0	0.0%	0	0.0%	0
0.0%	0	0.0%	0	0.0%	0	0.0%	0	0.0%	0	0.0%	0
0.0% 0.4%	0 1	0.0% 3.8%	0 1	0.0% 0.0%	0	0.0% 0.0%	0	0.0% 0.0%	0	0.0% 0.0%	0
0.0%	0	0.0%	0	0.0%	0	0.0%	0	0.0%	0	0.0%	0
2.0%	5	0.0%	0	0.0%	0	3.2%	4	0.0%	0	1.0%	0
0.2%	1	1.9%	1	0.0%	0	0.0%	0	0.0%	0	0.0%	0
0.0%	0	0.0%	0	0.0%	0	0.0%	0	0.0%	0	0.0%	0
	0.9% 0.0% 0.2% 1.5% 0.0% 0.0% 0.0% 0.0% 0.0% 0.0% 0.0% 0	0.9% 2 0.0% 0 0.2% 1 1.5% 4 0.0% 0 0	0.9% 2 7.0% 0.0% 0 0.0% 0.2% 1 1.9% 1.5% 4 11.0% 0.0% 0 0.0% 0.0% 0 0.0% 0.0% 0 0.0% 0.0% 0 0.0% 0.0% 0 0.0% 0.0% 0 0.0% 0.0% 0 0.0% 0.0% 0 0.0% 0.0% 0 0.0% 0.1% 0 1.1% 0.0% 0 0.0% 0.0% 0 0.0% 0.0% 0 0.0% 0.0% 0 0.0% 0.0% 0 0.0% 0.0% 0 0.0% 0.0% 0 0.0% 0.0% 0 0.0% 0.0% 0 0.0% 0.0% 0 0.0% 0.0% 0 0.0% 0.0% 0 0.0% 0.0% 0 0	0.9% 2 7.0% 2 0.0% 0 0.0% 0 0.2% 1 1.9% 1 1.5% 4 11.0% 3 0.0% 0 0.0% 0 0.0% 0 0.0% 0 0.0% 0 0.0% 0 0.0% 0 0.0% 0 0.0% 0 0.0% 0 0.0% 0 0.0% 0 0.0% 0 0.0% 0 0.0% 0 0.0% 0 0.0% 0 0.0% 0 0.0% 0 0.0% 0 0.0% 0 0.0% 0 0.0% 0 0.0% 0 0.0% 0 0.0% 0 0.0% 0 0.0% 0 0.0% 0 0.0% 0 0.0% 0 0.0% 0 0.0% 0 0.0% 0 0.0% 0 0.0% 0 <td>0.9% 2 7.0% 2 0.0% 0.0% 0 0.0% 0 0.0% 0.2% 1 1.9% 1 0.0% 1.5% 4 11.0% 3 0.0% 0.0% 0 0.0% 0 0.0% 0.0% 0 0.0% 0 0.0% 0.0% 0 0.0% 0 0.0% 0.0% 0 0.0% 0 0.0% 0.0% 0 0.0% 0 0.0% 0.0% 0 0.0% 0 0.0% 0.0% 0 0.0% 0 0.0% 0.0% 0 0.0% 0 0.0% 0.0% 0 0.0% 0 0.0% 0.0% 0 0.0% 0 0.0% 0.0% 0 0.0% 0 0.0% 0.0% 0 0.0% 0 0.0% 0.0% 0 0.0% 0 0.0% 0.0% 0 0.0% 0 0.0%</td> <td>0.9% 2 7.0% 2 0.0% 0 0.0% 0 0.0% 0 0.0% 0 0.2% 1 1.9% 1 0.0% 0 1.5% 4 11.0% 3 0.0% 0 0.0% 0 0.0% 0 0.0% 0 0.0% 0 0.0% 0 0.0% 0 0.0% 0 0.0% 0 0.0% 0 0.0% 0 0.0% 0 0.0% 0 0.0% 0 0.0% 0 0.0% 0 0.0% 0 0.0% 0 0.0% 0 0.0% 0 0.0% 0 0.0% 0 0.0% 0 0.0% 0 0.0% 0 0.0% 0 0.0% 0 0.0% 0 0.0% 0 0.0% 0 0.0% 0 0.0% 0</td> <td>0.9% 2 7.0% 2 0.0% 0 0.0% 0.0% 0 0.0% 0 0.0% 0 0.0% 0.2% 1 1.9% 1 0.0% 0 0.0% 1.5% 4 11.0% 3 0.0% 0 0.0% 0.0% 0 0.0% 0 0.0% 0 0.0% 0.0% 0 0.0% 0 0.0% 0 0.0% 0.0% 0 0.0% 0 0.0% 0 0.0% 0.0% 0 0.0% 0 0.0% 0 0.0% 0.0% 0 0.0% 0 0.0% 0 0.0% 0.0% 0 0.0% 0 0.0% 0 0.0% 0.0% 0 0.0% 0 0.0% 0 0.0% 0.0% 0 0.0% 0 0.0% 0 0.0% 0.0% 0 0.0%</td> <td>0.9% 2 7.0% 2 0.0% 0 0.0% 0 0.0% 0 0.0% 0 0.0% 0 0.0% 0 0.2% 1 1.9% 1 0.0% 0 0.0% 0 1.5% 4 11.0% 3 0.0% 0 0.0% 0 0.0% 0 0.0% 0 0.0% 0 0.0% 0 0.0% 0 0.0% 0 0.0% 0 0.0% 0 0.0% 0 0.0% 0 0.0% 0 0.0% 0 0.0% 0 0.0% 0 0.0% 0 0.0% 0 0.0% 0 0.0% 0 0.0% 0 0.0% 0 0.0% 0 0.0% 0 0.0% 0 0.0% 0 0.0% 0 0.0% 0 0.0% 0 0.0% 0 0.0%</td> <td>0.9% 2 7.0% 2 0.0% 0 0.0% 0 4.2% 0.0% 0 0.0% 0 0.0% 0 0.0% 0 0.0% 0.2% 1 1.9% 1 0.0% 0 0.0% 0 0.0% 1.5% 4 11.0% 3 0.0% 0 0.0% 0 0.0% 0.0% 0 0.0% 0 0.0% 0 0.0% 0 0.0% 0.0% 0 0.0% 0 0.0% 0 0.0% 0 0.0% 0.0% 0 0.0% 0 0.0% 0 0.0% 0 0.0% 0.0% 0 0.0% 0 0.0% 0 0.0% 0 0.0% 0.0% 0 0.0% 0 0.0% 0 0.0% 0 0.0% 0.0% 0 0.0% 0 0.0% 0 0.0% 0 0.0%</td> <td>0.9% 2 7.0% 2 0.0% 0 0.0% 0 4.2% 0 0.0% 0 0.0% 0 0.0% 0 0.0% 0 0.0% 0 0.2% 1 1.9% 1 0.0% 0 0.0% 0 0.0% 0 0.0% 0 0.0% 0 0.0% 0 0.0% 0 0.0% 0 0.0% 0 0.0% 0 0.0% 0 0.0% 0 0.0% 0 0.0% 0 0</td> <td> 0.9% 2 7.0% 2 0.0% 0 0.0% 0 4.2% 0 0.0% 0.0% 0 0.0% 0 0.0% 0 0.0% 0 0.0% 0 0.0% 0.2% 1 1.9% 1 0.0% 0 0.0% 0 0.0% 0 0.0% 0.5% 4 11.0% 3 0.0% 0 0.0% 0 0.0% 0 0.0% 0.0% 0 0.0% 0 0.0% 0 0.0% 0 0.0% 0 0.0%</td>	0.9% 2 7.0% 2 0.0% 0.0% 0 0.0% 0 0.0% 0.2% 1 1.9% 1 0.0% 1.5% 4 11.0% 3 0.0% 0.0% 0 0.0% 0 0.0% 0.0% 0 0.0% 0 0.0% 0.0% 0 0.0% 0 0.0% 0.0% 0 0.0% 0 0.0% 0.0% 0 0.0% 0 0.0% 0.0% 0 0.0% 0 0.0% 0.0% 0 0.0% 0 0.0% 0.0% 0 0.0% 0 0.0% 0.0% 0 0.0% 0 0.0% 0.0% 0 0.0% 0 0.0% 0.0% 0 0.0% 0 0.0% 0.0% 0 0.0% 0 0.0% 0.0% 0 0.0% 0 0.0% 0.0% 0 0.0% 0 0.0%	0.9% 2 7.0% 2 0.0% 0 0.0% 0 0.0% 0 0.0% 0 0.2% 1 1.9% 1 0.0% 0 1.5% 4 11.0% 3 0.0% 0 0.0% 0 0.0% 0 0.0% 0 0.0% 0 0.0% 0 0.0% 0 0.0% 0 0.0% 0 0.0% 0 0.0% 0 0.0% 0 0.0% 0 0.0% 0 0.0% 0 0.0% 0 0.0% 0 0.0% 0 0.0% 0 0.0% 0 0.0% 0 0.0% 0 0.0% 0 0.0% 0 0.0% 0 0.0% 0 0.0% 0 0.0% 0 0.0% 0 0.0% 0 0.0% 0 0.0% 0	0.9% 2 7.0% 2 0.0% 0 0.0% 0.0% 0 0.0% 0 0.0% 0 0.0% 0.2% 1 1.9% 1 0.0% 0 0.0% 1.5% 4 11.0% 3 0.0% 0 0.0% 0.0% 0 0.0% 0 0.0% 0 0.0% 0.0% 0 0.0% 0 0.0% 0 0.0% 0.0% 0 0.0% 0 0.0% 0 0.0% 0.0% 0 0.0% 0 0.0% 0 0.0% 0.0% 0 0.0% 0 0.0% 0 0.0% 0.0% 0 0.0% 0 0.0% 0 0.0% 0.0% 0 0.0% 0 0.0% 0 0.0% 0.0% 0 0.0% 0 0.0% 0 0.0% 0.0% 0 0.0%	0.9% 2 7.0% 2 0.0% 0 0.0% 0 0.0% 0 0.0% 0 0.0% 0 0.0% 0 0.2% 1 1.9% 1 0.0% 0 0.0% 0 1.5% 4 11.0% 3 0.0% 0 0.0% 0 0.0% 0 0.0% 0 0.0% 0 0.0% 0 0.0% 0 0.0% 0 0.0% 0 0.0% 0 0.0% 0 0.0% 0 0.0% 0 0.0% 0 0.0% 0 0.0% 0 0.0% 0 0.0% 0 0.0% 0 0.0% 0 0.0% 0 0.0% 0 0.0% 0 0.0% 0 0.0% 0 0.0% 0 0.0% 0 0.0% 0 0.0% 0 0.0% 0 0.0%	0.9% 2 7.0% 2 0.0% 0 0.0% 0 4.2% 0.0% 0 0.0% 0 0.0% 0 0.0% 0 0.0% 0.2% 1 1.9% 1 0.0% 0 0.0% 0 0.0% 1.5% 4 11.0% 3 0.0% 0 0.0% 0 0.0% 0.0% 0 0.0% 0 0.0% 0 0.0% 0 0.0% 0.0% 0 0.0% 0 0.0% 0 0.0% 0 0.0% 0.0% 0 0.0% 0 0.0% 0 0.0% 0 0.0% 0.0% 0 0.0% 0 0.0% 0 0.0% 0 0.0% 0.0% 0 0.0% 0 0.0% 0 0.0% 0 0.0% 0.0% 0 0.0% 0 0.0% 0 0.0% 0 0.0%	0.9% 2 7.0% 2 0.0% 0 0.0% 0 4.2% 0 0.0% 0 0.0% 0 0.0% 0 0.0% 0 0.0% 0 0.2% 1 1.9% 1 0.0% 0 0.0% 0 0.0% 0 0.0% 0 0.0% 0 0.0% 0 0.0% 0 0.0% 0 0.0% 0 0.0% 0 0.0% 0 0.0% 0 0.0% 0 0.0% 0 0	0.9% 2 7.0% 2 0.0% 0 0.0% 0 4.2% 0 0.0% 0.0% 0 0.0% 0 0.0% 0 0.0% 0 0.0% 0 0.0% 0.2% 1 1.9% 1 0.0% 0 0.0% 0 0.0% 0 0.0% 0.5% 4 11.0% 3 0.0% 0 0.0% 0 0.0% 0 0.0% 0.0% 0 0.0% 0 0.0% 0 0.0% 0 0.0% 0 0.0%

Weighted:					for	Ne	xus F	Plar	nning			
	Total		Zone 1		Zone 2	;	Zone 3	3	Zone 4		Zone 5	;
Road, Barry, CF63 2BE												
Ty Verlon Industrial Estate, Cardiff Road, Barry, CF63 2BE	0.0%	0	0.0%	0	0.0%	0	0.0%	0	0.0%	0	0.0%	0
Valegate Retail Park, Copthorne Way, Culverhouse Cross,	0.0%	0	0.0%	0	0.0%	0	0.0%	0	0.0%	0	0.0%	0
Cardiff, CF5 6EH Waterfront Retail Park, Heol Ceiniog, Barry, CF63 4BA	1.0%	2	7.8%	2	0.0%	0	0.0%	0	1.2%	0	1.0%	0
West Quay Medical Centre, Hood Road, Barry, CF62 5QN	0.0%	0	0.0%	0	0.0%	0	0.0%	0	0.0%	0	0.0%	0
Zone 2 Aberkenfig Village Centre, CF32 9BA	0.2%	0	0.0%	0	1.2%	0	0.0%	0	0.0%	0	0.0%	0
Aldi, Brackla Street, Bridgend, CF31 1BZ	0.0%	0	0.0%	0	0.0%	0	0.0%	0	0.0%	0	0.0%	0
Asda, Coychurch Road, Bridgend, CF31 3AG	0.2%	0	0.0%	0	1.2%	0	0.0%	0	0.0%	0	0.0%	0
B&M, York Place, Retail Development, Bridgend, CF31 3XX	0.0%	0	0.0%	0	0.0%	0	0.0%	0	0.0%	0	0.0%	0
B&Q, Waterton Retail Park, Royal London Park, Bridgend, CF31 3TN	0.2%	0	0.0%	0	1.2%	0	0.0%	0	0.0%	0	0.0%	0
Bridgend Designer Outlet, Derwen, Bridgend, CF32 9SU	0.0%	0	0.0%	0	0.0%	0	0.0%	0	0.0%	0	0.0%	0
Bridgend Retail Park, Cowbridge Road, Bridgend, CF31 3XX	9.5%	22	0.0%	0	33.9%	14	4.8%	7	21.7%	2	0.0%	0
Bridgend Town Centre	0.2%	1	0.0%	0	1.2%	0	0.0%	0	1.2%	0	0.0%	0
Brynmenyn Village Centre, CF32 9LL	0.0%	0	0.0%	0	0.0%	0	0.0%	0	0.0%	0	0.0%	0
Coedcae Lane Industrial Estate, Coedcae Lane, Pontyclun, CF72 9HG	0.0%	0	0.0%	0	0.0%	0	0.0%	0	0.0%	0	0.0%	0
Dunelm, Waterton Road, Bridgend, CF31 3XX	0.0%	0	0.0%	0	0.0%	0	0.0%	0	1.2%	0	0.0%	0
Ewenny Garden Centre, Wick Road, Ewenny, Bridgend, CF35 5AX	0.0%	0	0.0%	0	0.0%	0	0.0%	0	0.0%	0	0.0%	0
Ewenny Village Centre	0.0%	0	0.0%	0	0.0%	0	0.0%	0	0.0%	0	0.0%	0
Farmfoods, Pentre Felin Retail Park, Tondu, CF32 9GP	0.0%	0	0.0%	0	0.0%	0	0.0%	0	0.0%	0	0.0%	0
Gilfach Goch Village Centre, CF39 8SP	0.0%	0	0.0%	0	0.0%	0	0.0%	0	0.0%	0	0.0%	0
Hernston Retail Park, Cowbridge Road, Picton Gardens, Bridgend, CF31 3XX	0.0%	0	0.0%	0	0.0%	0	0.0%	0	0.0%	0	0.0%	0
Home Bargains, Bridgend Retail Park, Retail Park, Bypass Road, Picton Close, Bridgend, CF31 3XX	0.0%	0	0.0%	0	0.0%	0	0.0%	0	0.0%	0	0.0%	0
Home Bargains, Bypass Road, Picton Close, Bridgend, CF31 3XX	0.0%	0	0.0%	0	0.0%	0	0.0%	0	0.0%	0	0.0%	0
Home Bargains, Market Street, Bridgend, CF31 1LL	0.0%	0	0.0%	0	0.0%	0	0.0%	0	0.0%	0	0.0%	0
Retail Park, Maesteg Road, Bridgend, CF32 9GP	0.0%	0	0.0%	0	0.0%	0	0.0%	0	0.0%	0	0.0%	0
Homebase, Bridgend Retail Park, Cowbridge Road, Bridgend, CF31 3XX	0.0%	0	0.0%	0	0.0%	0	0.0%	0	0.0%	0	0.0%	0
Howdens, Bridgend Industrial Estate, Western Avenue, Bridgend, CF31	0.0%	0	0.0%	0	0.0%	0	0.0%	0	0.0%	0	0.0%	0

Weighted:					for	Ne	xus P	lar	ning			
	Total		Zone 1		Zone 2	;	Zone 3		Zone 4		Zone 5	
3RT												
Iceland, Brackla Street Centre, Bridgend, CF31 1DD	0.0%	0	0.0%	0	0.0%	0	0.0%	0	0.0%	0	0.0%	0
Laleston Gardening Club, Parkfields, Pen-y-fai, Bridgend, CF31 4NQ	0.0%	0	0.0%	0	0.0%	0	0.0%	0	0.0%	0	0.0%	0
Lidl, Bridgend Retail Park, Llys Tre Dwr, Bridgend, CF31 3LG	0.0%	0	0.0%	0	0.0%	0	0.0%	0	0.0%	0	0.0%	0
Lidl, Maesteg Road, Tondu, CF32 9DF	0.4%	1	0.0%	0	2.0%	1	0.0%	0	0.0%	0	0.0%	0
Llanharan Village Centre, CF72 9NR	0.0%	0	0.0%	0	0.0%	0	0.0%	0	0.0%	0	0.0%	0
M&S, London Road, Bridgend, CF32 9SU	0.0%	0	0.0%	0	0.0%	0	0.0%	0	0.0%	0	0.0%	0
Marie Curie Charity Shop, The Triangle, Brackla Way, Brackla, Bridgend, CF31 2LL	0.0%	0	0.0%	0	0.0%	0	0.0%	0	0.0%	0	0.0%	0
Parc Plaza Retail Park, Waterton Road, Bridgend, CF31 3XX	0.3%	1	0.0%	0	1.2%	0	0.0%	0	2.4%	0	0.0%	0
Paul Rogers Flooring, Dunraven Business Park, Coychurch Road, Bridgend, CF31 3AP	0.0%	0	0.0%	0	0.0%	0	0.0%	0	0.0%	0	0.0%	0
Pentre Felin Retail Park, Maesteg Road, Bridgend, CF32 9GP	0.0%	0	0.0%	0	0.0%	0	0.0%	0	0.0%	0	0.0%	0
Pencoed Town Centre Picton Court Retail Park, Bridgend, CF31 3XX	0.0% 0.4%	0	0.0% 0.0%	0	0.0% 2.0%	0	0.0% 0.0%	0	0.0% 0.0%	0	0.0% 0.0%	0
Pontyclun Town Centre Sainsbury's Superstore, The Derwen, Bridgend, CF32 9ST	0.0% 0.4%	0	0.0% 0.0%	0	0.0% 2.0%	0	0.0% 0.0%	0	0.0% 0.0%	0	0.0% 0.0%	0
Samantha B, Wick Road, Ewenny, Bridgend, CF35 5BL	0.0%	0	0.0%	0	0.0%	0	0.0%	0	0.0%	0	0.0%	0
Sarn Village Centre, CF32 9NU	0.0%	0	0.0%	0	0.0%	0	0.0%	0	0.0%	0	0.0%	0
Screwfix, Bridgend Industrial Estate, Bridgend, CF31 3TB	0.2%	0	0.0%	0	1.2%	0	0.0%	0	0.0%	0	0.0%	0
Screwfix, Coedcae Lane Industrial Estate, Coedcae Lane, Pontyclun, CF72 9HG	0.0%	0	0.0%	0	0.0%	0	0.0%	0	0.0%	0	0.0%	0
Spar, Ewenny Road, Bridgend, CF31 3HP	0.0%	0	0.0%	0	0.0%	0	0.0%	0	0.0%	0	0.0%	0
Tesco Express, Cowbridge Road, Pontyclun, CF72 9EE	0.0%	0	0.0%	0	0.0%	0	0.0%	0	0.0%	0	0.0%	0
Fesco Express, Coychurch Road, Pencoed, Bridgend, CF35 5NG	0.0%	0	0.0%	0	0.0%	0	0.0%	0	0.0%	0	0.0%	0
Fesco Extra, Cowbridge Road, Bridgend, CF31 3SO	0.0%	0	0.0%	0	0.0%	0	0.0%	0	1.2%	0	0.0%	0
Fesco Superstore, Brewery Lane, Bridgend, CF31 4AP	0.9%	2	5.9%	2	1.2%	0	0.0%	0	0.0%	0	0.0%	0
Fonyrefail Village Centre, CF39 8EN	0.0%	0	0.0%	0	0.0%	0	0.0%	0	0.0%	0	0.0%	0
Foolstation, Raven Close, Bridgend Industrial Estate, Bridgend, CF31 3RJ	0.0%	0	0.0%	0	0.0%	0	0.0%	0	0.0%	0	0.0%	0
Waterton Retail Park, Waterton Road, Bridgend, CF31 3TN	3.6%	8	0.0%	0	17.8%	7	0.0%	0	15.1%	1	0.0%	0
Well Pharmacy, Park Lane, Mill Street, Tonyrefail, CF39 8AF	0.0%	0	0.0%	0	0.0%	0	0.0%	0	0.0%	0	0.0%	0

Weighted:					for	Ne	exus F	Plar	ning				Febru
	Total		Zone 1		Zone 2		Zone 3	3	Zone 4	ļ	Zone 5		
Well Pharmacy, The Triangle, Brackla, Bridgend, CF31 2LL	0.0%	0	0.0%	0	0.0%	0	0.0%	0	0.0%	0	0.0%	0	
Wickes, Crowbridge Road, Waterton Link Centre, Waterton Road, CF31 3XX Zone 3	0.0%	0	0.0%	0	0.0%	0	0.0%	0	0.0%	0	0.0%	0	
3D Flooring Supplies, Llandough Trading Estate, Penarth Road, Llandough, Cardiff, CF11 8RR	0.0%	0	0.0%	0	0.0%	0	0.0%	0	0.0%	0	0.0%	0	
Aldi, City Link Retail Park,	0.0%	0	0.0%	0	0.0%	0	0.0%	0	0.0%	0	0.0%	0	
Cardiff, CF24 1PQ Aldi, Ferry Road, Cardiff,	0.0%	0	0.0%	0	0.0%	0	0.0%	0	0.0%	0	0.0%	0	
CF11 0JR Aldi, Glamorgan Vale Retail	0.0%	0	0.0%	0	0.0%	0	0.0%	0	0.0%	0	0.0%	0	
Park, Talbot Green, Pontyclun, CF72 8RP Aldi, Midway Retail Park,	0.0%	0	0.0%	0	0.0%	0	0.0%	0	0.0%	0	0.0%	0	
Pontypridd, CF37 5BL Arthur Llewellyn Jenkins, Mwyndy Cross, Mwyndy, Cross, Pontyclun, CF72	0.0%	0	0.0%	0	0.0%	0	0.0%	0	0.0%	0	0.0%	0	
8PN Asda, Capital Retail Park, Leckwith Road, Cardiff, CF11 8AZ	0.6%	1	0.0%	0	0.0%	0	0.9%	1	0.0%	0	0.0%	0	
Asda, Cardiff Bay Retail Park, Ferry Road, Cardiff, CF11 0JR	0.4%	1	0.0%	0	0.0%	0	0.0%	0	0.0%	0	5.4%	1	
Asda, Glamorgan Vale Retail Park, Llantrisant, CF72 8RP	0.7%	2	0.0%	0	4.1%	2	0.0%	0	0.0%	0	0.0%	0	
Asda, Longwood Drive, Coryton Roundabout, Cardiff, CF14 7EW	1.0%	2	0.0%	0	0.0%	0	1.6%	2	0.0%	0	0.0%	0	
B&M, Capital Retail Park, Cardiff, CF11 8AZ	0.0%	0	0.0%	0	0.0%	0	0.0%	0	0.0%	0	0.0%	0	
B&M, Cardiff Bay Retail Park, Ferry Road, Cardiff, CF11 0JR	0.0%	0	0.0%	0	0.0%	0	0.0%	0	0.0%	0	0.0%	0	
Caerphilly Garden Centre, Old Nantgarw Road, Nantgarw, Cardiff, CF15 7UN	0.0%	0	0.0%	0	0.0%	0	0.0%	0	0.0%	0	0.0%	0	
Capital Retail Park, Leckwith Road, Cardiff, CF11 8AU	0.7%	2	0.0%	0	0.0%	0	0.9%	1	0.0%	0	1.8%	0	
Cardiff Bay Local Centre, Cardiff, CF10 5BZ	0.0%	0	0.0%	0	0.0%	0	0.0%	0	0.0%	0	0.0%	0	
Cardiff Bay Retail Park, Cardiff, CF11 0JR	3.1%	7	0.0%	0	0.0%	0	5.0%	7	0.0%	0	1.0%	0	
Cardiff City Centre Cardiff Trade Park, Hadfield	23.9% 0.0%	55 0	5.9% 0.0%	2	10.5% 0.0%	4 0	31.8% 0.0%	45 0	14.5% 0.0%	1 0	23.2% 0.0%	4 0	
Road, Cardiff, CF11 8AQ Church Village Centre, CF38	0.0%	0	0.0%	0	0.0%	0	0.0%	0	0.0%	0	0.0%	0	
1PY City Link Retail Park,	0.0%	0	0.0%	0	0.0%	0	0.0%	0	0.0%	0	0.0%	0	
Cardiff, CF24 1PQ Clifton Pharmacy, Clifton	0.0%	0	0.0%	0	0.0%	0	0.0%	0	0.0%	0	0.0%	0	
Street, Cardiff, CF24 1PW Co-Op Food, Cardiff Road, Creigiau, Cardiff, CF15	0.0%	0	0.0%	0	0.0%	0	0.0%	0	0.0%	0	0.0%	0	
9NL Costco, Capital Retail Park, Leckwith Road, Cardiff, CF11 8EG	1.4%	3	1.9%	1	0.0%	0	0.9%	1	6.6%	0	6.4%	1	
Dunelm, Cardiff Road, Upper Boat Road,	0.0%	0	0.0%	0	0.0%	0	0.0%	0	0.0%	0	0.0%	0	
Pontypridd, CF37 5BP Farmfoods, Midway Retail Park, Pontypridd, CF37 5BL	0.0%	0	0.0%	0	0.0%	0	0.0%	0	0.0%	0	0.0%	0	

Weighted:					for	Ne	xus P	lar	nning			
	Total		Zone 1		Zone 2		Zone 3		Zone 4		Zone 5	j
FW Homestores, Hadfield	0.0%	0	0.0%	0	0.0%	0	0.0%	0	0.0%	0	0.0%	0
Road, Cardiff, CF11 8AQ Glamorgan Vale Retail Park, Llantrisant, CF72 8RP	2.0%	4	0.0%	0	0.0%	0	3.2%	4	0.0%	0	0.0%	0
Grangetown Local Centre, Cardiff, CF11 8NN	0.0%	0	0.0%	0	0.0%	0	0.0%	0	0.0%	0	0.0%	0
Home Bargains, Cardiff Bay Retail Park, Ferry Road, Cardiff, CF11 0JR	0.0%	0	0.0%	0	0.0%	0	0.0%	0	0.0%	0	0.0%	0
Home Bargains, Cowbridge Road East, Canton, Cardiff, CF11 9AH (Near Boots and Greggs)	0.0%	0	0.0%	0	0.0%	0	0.0%	0	0.0%	0	0.0%	0
Iceland, Cardiff Bay Retail Park, Ferry Road, Cardiff, CF11 0JR	0.0%	0	0.0%	0	0.0%	0	0.0%	0	0.0%	0	0.0%	0
IKEA, Ferry Road, Cardiff, CF11 0XR	0.0%	0	0.0%	0	0.0%	0	0.0%	0	0.0%	0	0.0%	0
Leckwith Village Centre, CF11 8AZ	0.0%	0	0.0%	0	0.0%	0	0.0%	0	0.0%	0	0.0%	0
Leekes, Cowbridge Road, Talbot Green, Pontyclun, CF72 8XU	1.3%	3	0.0%	0	6.4%	3	0.0%	0	6.6%	0	0.0%	0
Lidl, Cardiff Bay Retail Park, Ferry Road, Cardiff, CF11 0JR	0.0%	0	0.0%	0	0.0%	0	0.0%	0	0.0%	0	0.0%	0
Lidl, Leckwith Road, Cardiff, CF11 8AZ	0.0%	0	0.0%	0	0.0%	0	0.0%	0	0.0%	0	0.0%	0
Llantrisant Town Centre Lord & Butler, The Old Warehouse, Cardiff, CF11 8TT	0.4% 0.0%	1 0	0.0% 0.0%	0	2.0% 0.0%	1 0	0.0% 0.0%	0	0.0% 0.0%	0	0.0% 0.0%	0
Market, Portmanmoor Road, Cardiff, CF24 5HB	0.0%	0	0.0%	0	0.0%	0	0.0%	0	0.0%	0	0.0%	0
Marks and Spencer (M&S), Queen Street, St Davids Centre, Cardiff, CF10 2XG	0.0%	0	0.0%	0	0.0%	0	0.0%	0	0.0%	0	0.0%	0
Marks and Spencer (M&S), Talbot Green Shopping Park, Talbot Green, CF72 8RB	0.0%	0	0.0%	0	0.0%	0	0.0%	0	0.0%	0	0.0%	0
Midway Retail Park, Pontypridd, CF37 5BL	0.6%	1	0.0%	0	0.0%	0	0.9%	1	0.0%	0	0.0%	0
Morganstown Village Centre, CF15 8LE	0.0%	0	0.0%	0	0.0%	0	0.0%	0	0.0%	0	0.0%	0
Morrisons Superstore, Cardiff Bay, Cardiff, CF11 0JP	0.0%	0	0.0%	0	0.0%	0	0.0%	0	0.0%	0	0.0%	0
Ninian Park Local Centre, Cardiff, CF11 8ES	0.0%	0	0.0%	0	0.0%	0	0.0%	0	0.0%	0	0.0%	0
Peacocks, Albany Road, Cardiff, CF24 3LL	0.0%	0	0.0%	0	0.0%	0	0.0%	0	0.0%	0	0.0%	0
Pontcanna Local Centre, Cardiff, CF11 9ND	0.0%	0	0.0%	0	0.0%	0	0.0%	0	0.0%	0	0.0%	0
Radyr Local Centre, Cardiff Sainsbury's Superstore, Queen Street, Cardiff,	0.0% 0.0%	0	0.0% 0.0%	0	0.0% 0.0%	0	0.0% 0.0%	0	0.0% 0.0%	0	0.0% 0.0%	0
CF10 2BJ Savers, Albany Road, Cardiff, CF24 3LH	0.0%	0	0.0%	0	0.0%	0	0.0%	0	0.0%	0	0.0%	0
Screwfix, Main Avenue, Pontypridd, CF37 5UD	0.0%	0	0.0%	0	0.0%	0	0.0%	0	0.0%	0	0.0%	0
Screwfix, Penarth Road, Cardiff, CF11 8TU	0.0%	0	0.0%	0	0.0%	0	0.0%	0	0.0%	0	0.0%	0
Selco Builders Warehouse, Glynstell Close, Hadfield Road, Cardiff, CF11 8EY	0.0%	0	0.0%	0	0.0%	0	0.0%	0	0.0%	0	0.0%	0
Sheppards Pharmacy, Commercial Street, Beddau, Pontypridd, CF38 2DB	0.0%	0	0.0%	0	0.0%	0	0.0%	0	0.0%	0	0.0%	0
Sheppards Pharmacy, Dyffryn Road, Rhydyfelin,	0.0%	0	0.0%	0	0.0%	0	0.0%	0	0.0%	0	0.0%	0

Weighted:					for	Ne	exus P	lar	ning				February 202
	Total		Zone 1		Zone 2		Zone 3		Zone 4		Zone 5		
Pontypridd, CF37 5RW													
Talbot Green Shopping Park, Talbot Green, Pontyclun, CF72 8LW	1.0%	2	0.0%	0	2.3%	1	0.9%	1	1.2%	0	0.0%	0	
Talbot Green Town Centre	0.6%	1	0.0%	0	0.0%	0	0.9%	1	0.0%	0	0.0%	0	
Tesco Extra, Gelli-Hirion Industrial Estate, Pontypridd, CF37 5SN	0.0%	0	0.0%	0	0.0%	0	0.0%	0	0.0%	0	0.0%	0	
Tesco Extra, Green Park, Talbot Green, Pontyclun, CF72 8RB	0.0%	0	0.0%	0	0.0%	0	0.0%	0	0.0%	0	0.0%	0	
The Pumping Station, Penarth Road, Cardiff, CF11 8TT	0.0%	0	0.0%	0	0.0%	0	0.0%	0	0.0%	0	0.0%	0	
Tongwynlais Pharmacy, Merthyr Road, Cardiff, CF15 7LF	0.0%	0	0.0%	0	0.0%	0	0.0%	0	0.0%	0	0.0%	0	
Toolstation, Sloper Road, Cardiff, CF11 8AB	0.0%	0	0.0%	0	0.0%	0	0.0%	0	0.0%	0	0.0%	0	
Treforest Village Centre, CF37 1SN	0.0%	0	0.0%	0	0.0%	0	0.0%	0	0.0%	0	0.0%	0	
Vale Retail Park, A473, Pontyclun, CF72 8PZ	0.0%	0	0.0%	0	0.0%	0	0.0%	0	0.0%	0	0.0%	0	
Well Pharmacy, Church Road, Tonteg, CF38 1EG	0.0%	0	0.0%	0	0.0%	0	0.0%	0	0.0%	0	0.0%	0	
Well Pharmacy, Station Road, Radyr, Cardiff, CF15 8AA	0.0%	0	0.0%	0	0.0%	0	0.0%	0	0.0%	0	0.0%	0	
Whitchurch Local Centre, Cardiff, CF14 1DA	0.0%	0	0.0%	0	0.0%	0	0.0%	0	0.0%	0	0.0%	0	
Woodland Walk, Heol Creigiau, Pontypridd, CF38 1BG	0.0%	0	0.0%	0	0.0%	0	0.0%	0	0.0%	0	0.0%	0	
Zone 4 Chase Living, A48,	0.0%	0	0.0%	0	0.0%	0	0.0%	0	0.0%	0	0.0%	0	
Cowbridge, CF71 7DT Co-Op Food, Boverton Road, Llantwit Major,	0.0%	0	0.0%	0	0.0%	0	0.0%	0	0.0%	0	0.0%	0	
CF61 1XA Co-Op Food, Gileston Road, St. Athan, Barry, CF62	0.0%	0	0.0%	0	0.0%	0	0.0%	0	0.0%	0	0.0%	0	
4PZ Cowbridge Town Centre	0.0%	0	0.0%	0	0.0%	0	0.0%	0	0.0%	0	0.0%	0	
Cross Farm Nursery, Cowbridge, CF71 7RN	0.0%	0	0.0%	0	0.0%	0	0.0%	0	0.0%	0	0.0%	0	
Llandow Trading Estate, Llandow, Cowbridge, CF71 7PB	0.0%	0	0.0%	0	0.0%	0	0.0%	0	0.0%	0	0.0%	0	
Llantwit Major Town Centre	0.2%	0	0.0%	0	0.0%	0	0.0%	0	5.5%	0	0.0%	0	
Londis, Rectory Road, St Athan, CF62 4PF	0.0%	0	0.0%	0	0.0%	0	0.0%	0	0.0%	0	0.0%	0	
St Athan Village Centre The Place for Homes Furniture Store, Sutton	0.0% 0.0%	0	0.0% 0.0%	0	0.0% 0.0%	0	0.0% 0.0%	0	0.0% 0.0%	0	0.0% 0.0%	0	
Road, Llandow, CF71 7PA Waitrose, Birds Lane,	0.0%	0	0.0%	0	0.0%	0	0.0%	0	0.0%	0	0.0%	0	
Cowbridge, CF71 7AG Zone 5													
Brynawel Fuchsia & Garden Centre, Sully Road, Dinas Powys, Penarth, CF64	0.0%	0	0.0%	0	0.0%	0	0.0%	0	0.0%	0	0.0%	0	
2TR Cogan Local Centre, Penarth, CF64 2LD	0.0%	0	0.0%	0	0.0%	0	0.0%	0	0.0%	0	0.0%	0	
Dinas Powys Town Centre, CF64 4AA	0.0%	0	0.0%	0	0.0%	0	0.0%	0	0.0%	0	0.0%	0	
Ivor Owen Pharmacy, Cornerswell Road, Penarth, CF64 2UW	0.0%	0	0.0%	0	0.0%	0	0.0%	0	0.0%	0	0.0%	0	
Penarth Town Centre	1.0%	2	5.9%	2	0.0%	0	0.0%	0	0.0%	0	5.1%	1	
Stanwell Road Local Centre, Penarth, CF64 3LQ	0.0%	0	0.0%	0	0.0%	0	0.0%	0	0.0%	0	0.0%	0	
Sully Village Centre, CF64	0.0%	0	0.0%	0	0.0%	0	0.0%	0	0.0%	0	0.0%	0	

Weighted:					for	Ne	xus I	Plan	ning			
	Total		Zone 1		Zone 2	2	Zone 3	3	Zone 4		Zone 5	5
5SL												
Tesco Superstore, Terra Nova Way, Penarth, CF64 1SA	0.0%	0	0.0%	0	0.0%	0	0.0%	0	0.0%	0	0.0%	0
Outside Survey Area Abergavenny Town Centre, NP7 5SD	0.0%	0	0.0%	0	0.0%	0	0.0%	0	0.0%	0	0.0%	0
Aldi, Batchelor Road, Gabalfa, Cardiff, CF14	0.0%	0	0.0%	0	0.0%	0	0.0%	0	0.0%	0	0.0%	0
Aldi, Caerphilly Road, Cardiff, CF14 4QF	0.0%	0	0.0%	0	0.0%	0	0.0%	0	0.0%	0	0.0%	0
Aldi, Dartington Drive, Pontprennau, Cardiff,	0.0%	0	0.0%	0	0.0%	0	0.0%	0	0.0%	0	0.0%	0
CF23 8SQ Aldi, Treseder Way, Cardiff, CF5 5NU	0.0%	0	0.0%	0	0.0%	0	0.0%	0	0.0%	0	0.0%	0
Argos, Colchester Avenue, Pen-y-lan, Cardiff, CF23 9XN	2.9%	7	0.0%	0	0.0%	0	4.8%	7	0.0%	0	0.0%	0
Argos, Ynysangharad Road, Pontypridd, CF37 4DA	0.0%	0	0.0%	0	0.0%	0	0.0%	0	0.0%	0	0.0%	0
Asda, Castle Street, Maesteg, CF34 9UN	0.0%	0	0.0%	0	0.0%	0	0.0%	0	0.0%	0	0.0%	0
Asda, Dering Road, Pontprennau, Cardiff, CF23 8NL	0.0%	0	0.0%	0	0.0%	0	0.0%	0	0.0%	0	0.0%	0
Asda, Pontygwindy Road, Caerphilly, CF83 3SX	0.0%	0	0.0%	0	0.0%	0	0.0%	0	0.0%	0	0.0%	0
Asda, Pyle Industrial Estate, Pyle, Bridgend, CF33 6BU	0.0%	0	0.0%	0	0.0%	0	0.0%	0	0.0%	0	0.0%	0
Asda, Riverside Retail Park, Aberdare, CF44 0AH	0.0%	0	0.0%	0	0.0%	0	0.0%	0	0.0%	0	0.0%	0
B&M, Ashbourn Way, Llanishen, Cardiff, CF14 5EB	0.0%	0	0.0%	0	0.0%	0	0.0%	0	0.0%	0	0.0%	0
B&M, John Street, Porthcawl, CF36 3BA	0.0%	0	0.0%	0	0.0%	0	0.0%	0	0.0%	0	0.0%	0
B&M, Western Avenue Retail Park, Cardiff, CF14 3AT	0.0%	0	0.0%	0	0.0%	0	0.0%	0	0.0%	0	0.0%	0
B&Q, Cowbridge Road West, Culverhouse Cross, Cardiff, CF5 5TG	0.0%	0	0.0%	0	0.0%	0	0.0%	0	0.0%	0	0.0%	0
B&Q, Dering Road, Pontprennau, Cardiff, CF23 8NL	0.0%	0	0.0%	0	0.0%	0	0.0%	0	0.0%	0	0.0%	0
B&Q, Gallagher Retail Park, Caerphilly, CF83 3NL	0.0%	0	0.0%	0	0.0%	0	0.0%	0	0.0%	0	0.0%	0
B&Q, Ynysangharad Road, Pontypridd, CF37 4DA	0.0%	0	0.0%	0	0.0%	0	0.0%	0	0.0%	0	0.0%	0
Barnstaple Town Centre, EX31 1HG	0.0%	0	0.0%	0	0.0%	0	0.0%	0	0.0%	0	0.0%	0
Bath City Centre, BA1 1UG Boots, Heath Park Way,	0.0% 0.0%	0	0.0% 0.0%	0	0.0% 0.0%	0	0.0% 0.0%	0	0.0% 0.0%	0	0.0% 0.0%	0
Cardiff, CF14 4XW Bristol City Centre, BS1	0.0%	0	0.0%	0	0.0%	0	0.0%	0	0.0%	0	0.0%	0
1QW British Heart Foundation Furniture & Electrical,	0.0%	0	0.0%	0	0.0%	0	0.0%	0	0.0%	0	0.0%	0
Wimborne Road, Bournemouth, BH9 2EY Brown Lennox Retail Park, Ynysangharad Road, Pontypridd, CF37 4DA	5.1%	12	0.0%	0	2.3%	1	7.7%	11	0.0%	0	0.0%	0
Caerphilly Town Centre Canton Local Centre,	0.0% 0.6%	0 1	0.0% 0.0%	0	0.0% 0.0%	0	0.0% 0.9%	0 1	0.0% 0.0%	0	0.0% 0.0%	0
Cardiff, CF5 1QY												
Cardiff Garden Centre, Newport Road, St. Mellons, Cardiff, CF3 2WJ	0.0%	0	0.0%	0	0.0%	0	0.0%	0	0.0%	0	0.0%	0
Cardiff Gate Retail Park, Dering Road,	0.0%	0	0.0%	0	0.0%	0	0.0%	0	0.0%	0	0.0%	0

Weighted:					for	Ne	exus I	Plan	ning				Fe
	Total		Zone 1		Zone 2		Zone 3	3	Zone 4	4	Zone 5		
Pontprennau, Cardiff, CF23 8NL													
Cardiff Lifestyle Shopping Park, Llanishen, Cardiff, CF14 5DY	0.0%	0	0.0%	0	0.0%	0	0.0%	0	0.0%	0	0.0%	0	
Carpet Castle, Nantgarw Road, Caerphilly, CF83 1BW	0.0%	0	0.0%	0	0.0%	0	0.0%	0	0.0%	0	0.0%	0	
Central London / West End, WC2E 9JT	0.0%	0	0.0%	0	0.0%	0	0.0%	0	0.0%	0	0.0%	0	
Cirencester Town Centre, GL7 1QA	0.0%	0	0.0%	0	0.0%	0	0.0%	0	0.0%	0	0.0%	0	
Cribbs Causeway, Kessels Road, Patchway, Bristol, BS34 5DG	0.0%	0	0.0%	0	0.0%	0	0.0%	0	0.0%	0	0.0%	0	
Currys, Newport Road,	6.0%	14	0.0%	0	0.0%	0	9.8%	14	0.0%	0	0.0%	0	
Cardiff, CF23 9AD Cwmbran Town Centre, NP44 1PL	0.0%	0	0.0%	0	0.0%	0	0.0%	0	0.0%	0	0.0%	0	
Cyfarthfa Retail Park, Merthyr Tydfil, CF48 1HY	0.7%	2	5.9%	2	0.0%	0	0.0%	0	0.0%	0	0.0%	0	
District Shopping Centre, Excalibur Drive, Llanishen, Cardiff, CF14	0.0%	0	0.0%	0	0.0%	0	0.0%	0	0.0%	0	0.0%	0	
9BB Dobbies Garden Centre, Siemens Way,	0.0%	0	0.0%	0	0.0%	0	0.0%	0	0.0%	0	0.0%	0	
Bon-y-maen, Swansea, SA7 9FT													
Dragon Retail Park, Newport Road, Cardiff, CF23 9AD	0.0%	0	0.0%	0	0.0%	0	0.0%	0	0.0%	0	0.0%	0	
Dunelm, Spytty Road, Newport, NP19 4QT	0.0%	0	0.0%	0	0.0%	0	0.0%	0	0.0%	0	0.0%	0	
Ely Local Centre, Cardiff, CF5 4LL	0.0%	0	0.0%	0	0.0%	0	0.0%	0	0.0%	0	0.0%	0	
Farmfoods, Cymmer Road, Porth, CF39 9BL	0.0%	0	0.0%	0	0.0%	0	0.0%	0	0.0%	0	0.0%	0	
Farmfoods, Pentwyn Road, Cardiff, CF23 7XH	0.0%	0	0.0%	0	0.0%	0	0.0%	0	0.0%	0	0.0%	0	
Farmfoods, Treseder Way, Ely, Cardiff, CF5 5NU	0.0%	0	0.0%	0	0.0%	0	0.0%	0	0.0%	0	0.0%	0	
Fforestfach Retail Park, Pontardulais Road, Cadle, Fforest-fach, Swansea,	0.0%	0	0.0%	0	0.0%	0	0.0%	0	0.0%	0	0.0%	0	
SA5 4BA Gallagher Retail Park, Parc Pontypandy, Caerphilly,	4.0%	9	0.0%	0	0.0%	0	6.6%	9	0.0%	0	0.0%	0	
CF83 3GX Go Outdoors, Newport Road, Cardiff, CF23 9AE	0.0%	0	0.0%	0	0.0%	0	0.0%	0	0.0%	0	0.0%	0	
Heathrow Airport, Longford, London, TW6 1AH	0.0%	0	0.0%	0	0.0%	0	0.0%	0	0.0%	0	0.0%	0	
Home Bargains, Cowbridge Road West, Cardiff, CF5 5TD (Near Fitspace Gym	0.0%	0	0.0%	0	0.0%	0	0.0%	0	0.0%	0	0.0%	0	
abnd Domino's Pizza) Home Bargains, Pontygwindy Road,	0.0%	0	0.0%	0	0.0%	0	0.0%	0	0.0%	0	0.0%	0	
Caerphilly, CF83 3HF Iceland, Cowbridge Road East, Canon, Cardiff, CF5 1GW	0.0%	0	0.0%	0	0.0%	0	0.0%	0	0.0%	0	0.0%	0	
In Stitches, New Road, Porthcawl, CF36 5DL	0.0%	0	0.0%	0	0.0%	0	0.0%	0	0.0%	0	0.0%	0	
Kenfig Hill Village Centre, CF33 6DL	0.0%	0	0.0%	0	0.0%	0	0.0%	0	0.0%	0	0.0%	0	
Kingston upon Thames Town Centre, KT1 1QY	0.0%	0	0.0%	0	0.0%	0	0.0%	0	0.0%	0	0.0%	0	
Lidl, Colchester Avenue, Cardiff, CF23 9AN	0.0%	0	0.0%	0	0.0%	0	0.0%	0	0.0%	0	0.0%	0	
Lidl, Cowbridge Road West, Cardiff, CF5 5TD	0.0%	0	0.0%	0	0.0%	0	0.0%	0	0.0%	0	0.0%	0	
Lidl, Station Road, Cardiff,	0.0%	0	0.0%	0	0.0%	0	0.0%	0	0.0%	0	0.0%	0	

Weighted:					101	116	exus P	ıar	ınıng			February 2023
	Total		Zone 1		Zone 2		Zone 3		Zone 4		Zone 5	
CF14 2FB												
Llandaff North Local Centre, Cardiff, CF14 2LU	0.0%	0	0.0%	0	0.0%	0	0.0%	0	0.0%	0	0.0%	0
Lloyds Pharmacy, Pisgah Street, Kenfig Hill, CF33 6BY	0.0%	0	0.0%	0	0.0%	0	0.0%	0	0.0%	0	0.0%	0
Lloys Pharmacy, Ton-Y-Felin Road,	0.0%	0	0.0%	0	0.0%	0	0.0%	0	0.0%	0	0.0%	0
Caerphilly, CF83 1PA Lowestoft Town Centre, NR32 1JB	0.0%	0	0.0%	0	0.0%	0	0.0%	0	0.0%	0	0.0%	0
Marks and Spencer (M&S), Avenue Retail Park, Rhymney River Bridge	0.0%	0	0.0%	0	0.0%	0	0.0%	0	0.0%	0	0.0%	0
Road, Cardiff, CF23 9AF Merthyr Tydfil Town Centre, CF47 8AP	0.0%	0	0.0%	0	0.0%	0	0.0%	0	0.0%	0	0.0%	0
Mind, Cowbridge Road East, Cardiff, CF5 1HD	0.0%	0	0.0%	0	0.0%	0	0.0%	0	0.0%	0	0.0%	0
Morrisons Superstore, Castle Court, Caerphilly, CF83 1XP	0.0%	0	0.0%	0	0.0%	0	0.0%	0	0.0%	0	0.0%	0
Morrisons Superstore, Newport Road, Pen-y-lan,	0.0%	0	0.0%	0	0.0%	0	0.0%	0	0.0%	0	0.0%	0
Cardiff, CF23 9UF Morrisons Superstore, Ty-Glas Road, Llanishen, Cardiff, CF14 5EP	0.0%	0	0.0%	0	0.0%	0	0.0%	0	0.0%	0	0.0%	0
Neath Town Centre	0.0%	0	0.0%	0	0.0%	0	0.0%	0	0.0%	0	0.0%	0
Nottage Village Centre	0.0%	0	0.0%	0	0.0%	0	0.0%	0	0.0%	0	0.0%	0
Oxford City Centre, OX1 3JE	0.0%	0	0.0%	0	0.0%	0	0.0%	0	0.0%	0	0.0%	0
Pembroke Dock Town Centre	0.0%	0	0.0%	0	0.0%	0	0.0%	0	0.0%	0	0.0%	0
Pontardawe Town Centre, SA8 4EB	0.0%	0	0.0%	0	0.0%	0	0.0%	0	0.0%	0	0.0%	0
Pontycymmer Village Centre, CF32 8NW Pontyppidd Town Centre	0.0% 2.9%	0 7	0.0%	0	0.0%	0	0.0% 4.8%	0	0.0%	0	0.0%	0
Pontypridd Town Centre Port Talbot Town Centre	0.0%	0	0.0%	0	0.0%	0	0.0%	7 0	0.0%	0	0.0%	0
Porth Town Centre, CF39 9PU	0.0%	0	0.0%	0	0.0%	0	0.0%	0	0.0%	0	0.0%	0
Porthcawl Town Centre	0.0%	0	0.0%	0	0.0%	0	0.0%	0	0.0%	0	0.0%	0
Portsmouth City Centre, PO1 4RL	0.0%	0	0.0%	0	0.0%	0	0.0%	0	0.0%	0	0.0%	0
Pyle Garden Centre, Heol Mostyn, Pyle, Bridgend, CF33 6BJ	0.0%	0	0.0%	0	0.0%	0	0.0%	0	0.0%	0	0.0%	0
Raglan Garden Centre, Abergavenny Road, Raglan, Usk, NP15 2BH	0.0%	0	0.0%	0	0.0%	0	0.0%	0	0.0%	0	0.0%	0
Ross on Wye Town Centre	0.0%	0	0.0%	0	0.0%	0	0.0%	0	0.0%	0	0.0%	0
Sainsbury's Superstore, Brown Lennox Retail Park, Pontypridd, CF37	0.0%	0	0.0%	0	0.0%	0	0.0%	0	0.0%	0	0.0%	0
4DA Sainsbury's Superstore, Colchester Avenue,	0.6%	1	0.0%	0	0.0%	0	0.9%	1	0.0%	0	0.0%	0
Penylan, Cardiff, CF23 9XN	0.00/	0	0.00/	0	0.00/	0	0.00/	0	0.00/	0	0.00/	
Sainsbury's Superstore, District Shopping Centre, Excalibur Drive, Thornhill, Llanishen, Cardiff, CF14 9BB	0.0%	0	0.0%	0	0.0%	0	0.0%	0	0.0%	0	0.0%	0
Seager Retail Park, Newport Road, Cardiff, CF23 9AA	0.1%	0	0.0%	0	0.0%	0	0.0%	0	0.0%	0	1.8%	0
SofaSofa, Viaduct Works, Crumlin, Newport, NP11 3PL	0.0%	0	0.0%	0	0.0%	0	0.0%	0	0.0%	0	0.0%	0
Sunnyside Nursery, Chepstow Road,	0.0%	0	0.0%	0	0.0%	0	0.0%	0	0.0%	0	0.0%	0
Langstone, NP18 2JN Swansea City Centre	0.0%	0	0.0%	0	0.0%	0	0.0%	0	0.0%	0	0.0%	0

Vale of Glamorgan Household Survey for Nexus Planning

,, eighteu.					101	- 10			8			repruity	_0_0
	Total		Zone 1		Zone 2		Zone 3		Zone 4		Zone 5		
Swansea Enterprise Park, Llansamlet, Swansea, SA7 9RG	0.0%	0	0.0%	0	0.0%	0	0.0%	0	0.0%	0	0.0%	0	
Tesco Extra, Excelsior Road, Cardiff, CF14 3AT	0.6%	1	0.0%	0	0.0%	0	0.9%	1	0.0%	0	0.0%	0	
Tesco Superstore, Crickhowell Road, St. Mellons, Cardiff, CF3 0EF	0.0%	0	0.0%	0	0.0%	0	0.0%	0	0.0%	0	0.0%	0	
Tesco Superstore, Crossways Retail Park, Parc Pontypandy, Caerphilly, CF83 3NL	0.0%	0	0.0%	0	0.0%	0	0.0%	0	0.0%	0	0.0%	0	
Tesco Superstore, Depot Road, Aberdare, CF44 8DL	0.0%	0	0.0%	0	0.0%	0	0.0%	0	0.0%	0	0.0%	0	
The Avenue Retail Park, Newport Road, Cardiff, CF23 9AE	1.1%	3	1.1%	0	0.0%	0	1.6%	2	0.0%	0	0.0%	0	
Trago Mills, Swansea Road, Merthyr Tydfil, CF48 1HT	0.0%	0	0.0%	0	0.0%	0	0.0%	0	0.0%	0	0.0%	0	
Tredz Bikes, Enterprise Park, Castell Close, Llansamlet, Swansea, SA7 9FH	0.0%	0	0.0%	0	0.0%	0	0.0%	0	0.0%	0	0.0%	0	
Waitrose, Croescadarn Close, Pontprennau, Cardiff, CF23 8AN	0.0%	0	0.0%	0	0.0%	0	0.0%	0	0.0%	0	0.0%	0	
Wickes, Dragon Retail Park, Newport Road, Cardiff, CF23 9AD	0.0%	0	0.0%	0	0.0%	0	0.0%	0	0.0%	0	0.0%	0	
Wilko, Colchester Avenue, Pen-y-lan, Cardiff, CF23 9AN	0.0%	0	0.0%	0	0.0%	0	0.0%	0	0.0%	0	0.0%	0	
Others													
Other	0.0%	0	0.0%	0	0.0%	0	0.0%	0	0.0%	0	0.0%	0	
Abroad	0.0%	0	0.0%	0	0.0%	0	0.0%	0	0.0%	0	0.0%	0	
Internet / delivery (Don't do this type of shopping)	0.0% 0.0%	0	0.0% 0.0%	0	0.0% 0.0%	0	0.0% 0.0%	0	0.0% 0.0%	0	0.0% 0.0%	0	
(Don't know / can't remember)	0.0%	0	0.0%	0	0.0%	0	0.0%	0	0.0%	0	0.0%	0	
Weighted base:		230		27		40		140		7		16	
Sample:		229		44		49		52		36		48	

Vale of Glamorgan Household Survey for Nexus Planning

Page 88 February 2023

	Total		Zone 1		Zone 2	2	Zone 3	3	Zone 4	4	Zone 5	5
Q16 Where did you last b	ouy DIY o	r gar	dening g	jood	s?							
Zone 1												
Aldi, Brooklands Retail Park, Culverhouse Cross, Cardiff, CF5 6XW	0.1%	0	0.0%	0	0.0%	0	0.0%	0	2.2%	0	0.0%	0
Asda, Ffordd Y Mileniwm, Barry, CF62 5AT	0.5%	2	3.7%	2	0.0%	0	0.0%	0	0.0%	0	0.0%	0
B&M, Port Road, Culverhouse Cross, Cardiff, CF5 6XW	0.0%	0	0.0%	0	0.0%	0	0.0%	0	0.0%	0	0.0%	0
B&M, Waterfront Retail Park, Barry, CF63 4BA	0.9%	3	2.7%	1	0.0%	0	0.0%	0	0.0%	0	7.4%	2
Barry Town Centre Boots, Holton Road, Barry, CF63 4SW	1.0% 0.0%	3	5.1% 0.0%	2 0	0.0% 0.0%	0	0.0% 0.0%	0	0.0% 0.0%	0	3.9% 0.0%	1 0
Briscombe Retail Park,	0.0%	0	0.0%	0	0.0%	0	0.0%	0	0.0%	0	0.0%	0
Barry, CF63 2QW BUYology, Ty Verlon Industrial Estate, Cardiff Road, Barry, CF63 2BE	0.2%	1	0.7%	0	0.0%	0	0.0%	0	0.0%	0	1.1%	0
Culverhouse Cross / Brooklands Retail Park, Cardiff, CF5 6YZ	1.6%	5	2.4%	1	0.0%	0	1.8%	4	0.0%	0	3.4%	1
Daniel Street Local Centre, Barry, CF63 1QW	0.0%	0	0.0%	0	0.0%	0	0.0%	0	0.0%	0	0.0%	0
Evans Pharmacy, Park Cresent, Barry, CF62 6HD	0.0%	0	0.0%	0	0.0%	0	0.0%	0	0.0%	0	0.0%	0
Halfords, Heol Ceiniog, Barry, CF63 4BA	0.0%	0	0.0%	0	0.0%	0	0.0%	0	0.0%	0	0.0%	0
Holton Road Local Centre, Barry, CF63 4SW	0.0%	0	0.0%	0	0.0%	0	0.0%	0	0.0%	0	0.0%	0
Home Bargains, Palmerston Road, Barry, CF63 2PE	0.4%	1	2.4%	1	0.0%	0	0.0%	0	2.2%	0	0.0%	0
Home Bargains, Thompson Street, Barry, CF63 4JN	0.0%	0	0.0%	0	0.0%	0	0.0%	0	0.0%	0	0.0%	0
Howdens, Cardiff Road, Barry, CF63 2PO	0.0%	0	0.0%	0	0.0%	0	0.0%	0	0.0%	0	0.0%	0
Iceland, Holton Road, Barry, CF63 4HP	0.0%	0	0.0%	0	0.0%	0	0.0%	0	0.0%	0	0.0%	0
celand, Palmerston Road, Barry, CF63 2PE	0.0%	0	0.0%	0	0.0%	0	0.0%	0	0.0%	0	0.0%	0
Lidl, Cennin Pedr, Barry, CF63 1BP	0.0%	0	0.0%	0	0.0%	0	0.0%	0	0.0%	0	0.0%	0
Marks and Spencer (M&S), Copthorne Way, Culverhouse Cross,	0.0%	0	0.0%	0	0.0%	0	0.0%	0	0.0%	0	0.0%	0
Cardiff, CF5 6YZ Morrisons Superstore, Penny	0.2%	1	1.4%	1	0.0%	0	0.0%	0	0.0%	0	0.0%	0
Way, Barry, CF63 4BA MW Phillips Chemists, Barry Road, Barry, CF63	0.0%	0	0.0%	0	0.0%	0	0.0%	0	0.0%	0	0.0%	0
1BA Pughs Garden Village, Port Road, Wenvoe, Cardiff, CF5 6AD	2.0%	6	3.1%	1	0.0%	0	2.0%	4	0.6%	0	4.5%	1
Rhoose Pharmacy, Fontygary Road, Rhoose, CF62 3DT	0.0%	0	0.0%	0	0.0%	0	0.0%	0	0.0%	0	0.0%	0
Rhoose Village Centre	0.0%	0	0.0%	0	0.0%	0	0.0%	0	0.0%	0	0.0%	0
Screwfix, LDS House, TY Verlon Industrial Estate, Barry, CF63 2BE	1.8%	6	12.4%	5	0.0%	0	0.0%	0	0.0%	0	2.8%	1
St. Brides Pharmacy, Ramsey Road, Barry, CF62 9DN	0.0%	0	0.0%	0	0.0%	0	0.0%	0	0.0%	0	0.0%	0
Tesco Extra, Culverhouse Cross, Cardiff, CF5 6XQ	0.0%	0	0.0%	0	0.0%	0	0.0%	0	0.0%	0	0.0%	0
Tesco Superstore, Stirling Road, Colcot, Barry, CF62 8NX	0.0%	0	0.0%	0	0.0%	0	0.0%	0	0.0%	0	0.0%	0
Toolstation, Ty Verlon Industrial Estate, Cardiff	0.8%	3	4.9%	2	0.0%	0	0.0%	0	0.0%	0	2.2%	1

Weighted:					for	Ne	xus P	Plar	nning			
	Total		Zone 1		Zone 2	2	Zone 3	,	Zone 4		Zone 5	
Road, Barry, CF63 2BE												
Ty Verlon Industrial Estate, Cardiff Road, Barry, CF63 2BE	0.2%	1	1.2%	1	0.0%	0	0.0%	0	0.0%	0	0.0%	0
Valegate Retail Park, Copthorne Way,	0.0%	0	0.0%	0	0.0%	0	0.0%	0	0.0%	0	0.0%	0
Culverhouse Cross, Cardiff, CF5 6EH												
Waterfront Retail Park, Heol Ceiniog, Barry, CF63 4BA	0.1%	0	0.0%	0	0.9%	0	0.0%	0	0.0%	0	0.0%	0
West Quay Medical Centre, Hood Road, Barry, CF62 5QN	0.0%	0	0.0%	0	0.0%	0	0.0%	0	0.0%	0	0.0%	0
Zone 2 Aberkenfig Village Centre, CF32 9BA	0.2%	1	0.0%	0	1.6%	1	0.0%	0	0.0%	0	0.0%	0
Aldi, Brackla Street, Bridgend, CF31 1BZ	0.0%	0	0.0%	0	0.0%	0	0.0%	0	0.0%	0	0.0%	0
Asda, Coychurch Road, Bridgend, CF31 3AG	0.0%	0	0.0%	0	0.0%	0	0.0%	0	0.0%	0	0.0%	0
B&M, York Place, Retail Development, Bridgend, CF31 3XX	0.0%	0	0.0%	0	0.0%	0	0.0%	0	0.6%	0	0.0%	0
B&Q, Waterton Retail Park, Royal London Park, Bridgend, CF31 3TN	9.6%	32	0.0%	0	41.1%	21	4.1%	8	17.3%	2	0.0%	0
Bridgend Designer Outlet, Derwen, Bridgend, CF32	0.0%	0	0.0%	0	0.0%	0	0.0%	0	0.0%	0	0.0%	0
9SU Bridgend Retail Park, Cowbridge Road,	1.6%	5	0.0%	0	7.3%	4	0.0%	0	9.9%	1	0.0%	0
Bridgend, CF31 3XX Bridgend Town Centre	1.0%	2	0.0%	0	6.4%	2	0.0%	0	0.60/	0	0.0%	0
Brynmenyn Village Centre, CF32 9LL	0.0%	3	0.0%	0	0.0%	3	0.0%	0	0.6% 0.0%	0	0.0%	0
Coedcae Lane Industrial Estate, Coedcae Lane, Pontyclun, CF72 9HG	0.0%	0	0.0%	0	0.0%	0	0.0%	0	0.0%	0	0.0%	0
Dunelm, Waterton Road, Bridgend, CF31 3XX	0.0%	0	0.0%	0	0.0%	0	0.0%	0	0.0%	0	0.0%	0
Ewenny Garden Centre, Wick Road, Ewenny, Bridgend, CF35 5AX	0.3%	1	0.0%	0	1.6%	1	0.0%	0	1.1%	0	0.0%	0
Ewenny Village Centre	0.0%	0	0.0%	0	0.0%	0	0.0%	0	0.0%	0	0.0%	0
Farmfoods, Pentre Felin Retail Park, Tondu, CF32 9GP	0.0%	0	0.0%	0	0.0%	0	0.0%	0	0.0%	0	0.0%	0
Gilfach Goch Village Centre, CF39 8SP	0.0%	0	0.0%	0	0.0%	0	0.0%	0	0.0%	0	0.0%	0
Hernston Retail Park, Cowbridge Road, Picton Gardens, Bridgend, CF31 3XX	0.0%	0	0.0%	0	0.0%	0	0.0%	0	0.0%	0	0.0%	0
Home Bargains, Bridgend Retail Park, Retail Park, Bypass Road, Picton Close, Bridgend, CF31 3XX	0.0%	0	0.0%	0	0.0%	0	0.0%	0	0.0%	0	0.0%	0
Home Bargains, Bypass Road, Picton Close, Bridgend, CF31 3XX	0.0%	0	0.0%	0	0.0%	0	0.0%	0	0.0%	0	0.0%	0
Home Bargains, Market Street, Bridgend, CF31 1LL	0.0%	0	0.0%	0	0.0%	0	0.0%	0	0.0%	0	0.0%	0
Home Bargains, Pentre Felin Retail Park, Maesteg Road, Bridgend, CF32 9GP	0.1%	0	0.0%	0	0.0%	0	0.0%	0	3.4%	0	0.0%	0
Homebase, Bridgend Retail Park, Cowbridge Road, Bridgend, CF31 3XX	1.2%	4	0.0%	0	5.0%	3	0.0%	0	9.2%	1	0.0%	0
Howdens, Bridgend Industrial Estate, Western Avenue, Bridgend, CF31	0.0%	0	0.0%	0	0.0%	0	0.0%	0	0.0%	0	0.0%	0

Weighted:					for	Ne	xus P	lar	ning			
	Total		Zone 1		Zone 2		Zone 3		Zone 4		Zone 5	
3RT												
Iceland, Brackla Street Centre, Bridgend, CF31 1DD	0.0%	0	0.0%	0	0.0%	0	0.0%	0	0.0%	0	0.0%	0
Laleston Gardening Club, Parkfields, Pen-y-fai, Bridgend, CF31 4NQ	0.1%	0	0.0%	0	0.9%	0	0.0%	0	0.0%	0	0.0%	0
Lidl, Bridgend Retail Park, Llys Tre Dwr, Bridgend, CF31 3LG	0.0%	0	0.0%	0	0.0%	0	0.0%	0	0.0%	0	0.0%	0
Lidl, Maesteg Road, Tondu, CF32 9DF	0.0%	0	0.0%	0	0.0%	0	0.0%	0	0.0%	0	0.0%	0
Llanharan Village Centre, CF72 9NR	0.0%	0	0.0%	0	0.0%	0	0.0%	0	0.0%	0	0.0%	0
M&S, London Road, Bridgend, CF32 9SU	0.0%	0	0.0%	0	0.0%	0	0.0%	0	0.0%	0	0.0%	0
Marie Curie Charity Shop, The Triangle, Brackla Way, Brackla, Bridgend, CF31 2LL	0.0%	0	0.0%	0	0.0%	0	0.0%	0	0.0%	0	0.0%	0
Parc Plaza Retail Park, Waterton Road, Bridgend, CF31 3XX	0.0%	0	0.0%	0	0.0%	0	0.0%	0	0.0%	0	0.0%	0
Paul Rogers Flooring, Dunraven Business Park, Coychurch Road, Bridgend, CF31 3AP	0.0%	0	0.0%	0	0.0%	0	0.0%	0	0.0%	0	0.0%	0
Pentre Felin Retail Park, Maesteg Road, Bridgend, CF32 9GP	0.0%	0	0.0%	0	0.0%	0	0.0%	0	0.0%	0	0.0%	0
Pencoed Town Centre Picton Court Retail Park, Bridgend, CF31 3XX	0.1% 0.0%	0	0.0% 0.0%	0	0.9% 0.0%	0	0.0% 0.0%	0	0.0% 0.0%	0	0.0% 0.0%	0
Pontyclun Town Centre Sainsbury's Superstore, The Derwen, Bridgend, CF32 9ST	0.0% 0.0%	0	0.0% 0.0%	0	0.0% 0.0%	0	0.0% 0.0%	0	0.0% 0.0%	0	0.0% 0.0%	0
Samantha B, Wick Road, Ewenny, Bridgend, CF35 5BL	0.0%	0	0.0%	0	0.0%	0	0.0%	0	0.0%	0	0.0%	0
Sarn Village Centre, CF32 9NU	0.0%	0	0.0%	0	0.0%	0	0.0%	0	0.0%	0	0.0%	0
Screwfix, Bridgend Industrial Estate, Bridgend, CF31 3TB	0.8%	3	0.0%	0	4.1%	2	0.0%	0	3.3%	0	0.0%	0
Screwfix, Coedcae Lane Industrial Estate, Coedcae Lane, Pontyclun, CF72 9HG	0.2%	1	0.0%	0	1.6%	1	0.0%	0	0.0%	0	0.0%	0
Spar, Ewenny Road, Bridgend, CF31 3HP	0.0%	0	0.0%	0	0.0%	0	0.0%	0	0.0%	0	0.0%	0
Tesco Express, Cowbridge Road, Pontyclun, CF72 9EE	0.0%	0	0.0%	0	0.0%	0	0.0%	0	0.0%	0	0.0%	0
Tesco Express, Coychurch Road, Pencoed, Bridgend, CF35 5NG	0.0%	0	0.0%	0	0.0%	0	0.0%	0	0.0%	0	0.0%	0
Fesco Extra, Cowbridge Road, Bridgend, CF31 3SQ	0.0%	0	0.0%	0	0.0%	0	0.0%	0	0.0%	0	0.0%	0
Tesco Superstore, Brewery Lane, Bridgend, CF31 4AP	0.0%	0	0.0%	0	0.0%	0	0.0%	0	0.0%	0	0.0%	0
Tonyrefail Village Centre, CF39 8EN	0.0%	0	0.0%	0	0.0%	0	0.0%	0	0.0%	0	0.0%	0
Foolstation, Raven Close, Bridgend Industrial Estate, Bridgend, CF31 3RJ	0.2%	1	0.0%	0	1.6%	1	0.0%	0	0.0%	0	0.0%	0
Waterton Retail Park, Waterton Road, Bridgend, CF31 3TN	0.4%	1	0.0%	0	1.6%	1	0.0%	0	3.3%	0	0.0%	0
Well Pharmacy, Park Lane, Mill Street, Tonyrefail, CF39 8AF	0.0%	0	0.0%	0	0.0%	0	0.0%	0	0.0%	0	0.0%	0

Weighted:					for	Ne	xus P	lar	ning			
	Total		Zone 1		Zone 2		Zone 3		Zone 4		Zone 5	
Well Pharmacy, The Triangle, Brackla,	0.0%	0	0.0%	0	0.0%	0	0.0%	0	0.0%	0	0.0%	0
Bridgend, CF31 2LL Wickes, Crowbridge Road, Waterton Link Centre, Waterton Road, CF31 3XX	0.5%	2	0.0%	0	3.2%	2	0.0%	0	0.6%	0	0.0%	0
Zone 3 3D Flooring Supplies, Llandough Trading Estate, Penarth Road, Llandough, Cardiff, CF11 8RR	0.0%	0	0.0%	0	0.0%	0	0.0%	0	0.0%	0	0.0%	0
Aldi, City Link Retail Park, Cardiff, CF24 1PQ	0.0%	0	0.0%	0	0.0%	0	0.0%	0	0.0%	0	0.0%	0
Aldi, Ferry Road, Cardiff, CF11 0JR	0.0%	0	0.0%	0	0.0%	0	0.0%	0	0.0%	0	0.0%	0
Aldi, Glamorgan Vale Retail Park, Talbot Green,	0.0%	0	0.0%	0	0.0%	0	0.0%	0	0.0%	0	0.0%	0
Pontyclun, CF72 8RP Aldi, Midway Retail Park, Pontypridd, CF37 5BL	0.0%	0	0.0%	0	0.0%	0	0.0%	0	0.0%	0	0.0%	0
Arthur Llewellyn Jenkins, Mwyndy Cross, Mwyndy, Cross, Pontyclun, CF72	0.0%	0	0.0%	0	0.0%	0	0.0%	0	0.0%	0	0.0%	0
8PN Asda, Capital Retail Park, Leckwith Road, Cardiff, CF11 8AZ	0.0%	0	0.0%	0	0.0%	0	0.0%	0	0.0%	0	0.0%	0
Asda, Cardiff Bay Retail Park, Ferry Road, Cardiff, CF11 0JR	0.0%	0	0.0%	0	0.0%	0	0.0%	0	0.0%	0	0.0%	0
Asda, Glamorgan Vale Retail Park, Llantrisant, CF72 8RP	0.0%	0	0.0%	0	0.0%	0	0.0%	0	0.0%	0	0.0%	0
Asda, Longwood Drive, Coryton Roundabout, Cardiff, CF14 7EW	0.0%	0	0.0%	0	0.0%	0	0.0%	0	0.0%	0	0.0%	0
B&M, Capital Retail Park, Cardiff, CF11 8AZ	2.1%	7	0.0%	0	0.0%	0	3.5%	7	0.0%	0	0.0%	0
B&M, Cardiff Bay Retail Park, Ferry Road, Cardiff, CF11 0JR	0.0%	0	0.0%	0	0.0%	0	0.0%	0	0.0%	0	0.0%	0
Caerphilly Garden Centre, Old Nantgarw Road, Nantgarw, Cardiff, CF15 7UN	2.1%	7	0.0%	0	0.0%	0	3.5%	7	0.0%	0	0.0%	0
Capital Retail Park, Leckwith Road, Cardiff, CF11 8AU	0.0%	0	0.0%	0	0.0%	0	0.0%	0	0.0%	0	0.0%	0
Cardiff Bay Local Centre, Cardiff, CF10 5BZ	0.0%	0	0.0%	0	0.0%	0	0.0%	0	0.0%	0	0.0%	0
Cardiff Bay Retail Park, Cardiff, CF11 0JR	0.0%	0	0.0%	0	0.0%	0	0.0%	0	0.0%	0	0.0%	0
Cardiff City Centre Cardiff Trade Park, Hadfield Road, Cardiff, CF11 8AO	4.2% 0.0%	14 0	0.0% 0.0%	0	0.0% 0.0%	0	7.1% 0.0%	14 0	0.6% 0.0%	0	0.0% 0.0%	0
Church Village Centre, CF38 1PY	0.0%	0	0.0%	0	0.0%	0	0.0%	0	0.0%	0	0.0%	0
City Link Retail Park, Cardiff, CF24 1PQ	0.0%	0	0.0%	0	0.0%	0	0.0%	0	0.0%	0	0.0%	0
Clifton Pharmacy, Clifton Street, Cardiff, CF24 1PW	0.0%	0	0.0%	0	0.0%	0	0.0%	0	0.0%	0	0.0%	0
Co-Op Food, Cardiff Road, Creigiau, Cardiff, CF15 9NL	0.0%	0	0.0%	0	0.0%	0	0.0%	0	0.0%	0	0.0%	0
Costco, Capital Retail Park, Leckwith Road, Cardiff, CF11 8EG	0.2%	1	1.2%	1	0.0%	0	0.0%	0	0.0%	0	0.0%	0
Dunelm, Cardiff Road, Upper Boat Road, Pontypridd, CF37 5BP	0.0%	0	0.0%	0	0.0%	0	0.0%	0	0.0%	0	0.0%	0
Farmfoods, Midway Retail Park, Pontypridd, CF37 5BL	0.0%	0	0.0%	0	0.0%	0	0.0%	0	0.0%	0	0.0%	0

Weighted:					for	Ne	exus Pl	lar	ning			
	Total		Zone 1		Zone 2		Zone 3		Zone 4		Zone 5	
FW Homestores, Hadfield	0.0%	0	0.0%	0	0.0%	0	0.0%	0	0.0%	0	0.0%	0
Road, Cardiff, CF11 8AQ Glamorgan Vale Retail Park, Llantrisant, CF72 8RP	0.0%	0	0.0%	0	0.0%	0	0.0%	0	0.0%	0	0.0%	0
Grangetown Local Centre, Cardiff, CF11 8NN	1.4%	4	0.0%	0	0.0%	0	2.3%	4	0.0%	0	0.0%	0
Home Bargains, Cardiff Bay Retail Park, Ferry Road, Cardiff, CF11 0JR	0.0%	0	0.0%	0	0.0%	0	0.0%	0	0.0%	0	0.0%	0
Home Bargains, Cowbridge Road East, Canton, Cardiff, CF11 9AH (Near	0.0%	0	0.0%	0	0.0%	0	0.0%	0	0.0%	0	0.0%	0
Boots and Greggs) Iceland, Cardiff Bay Retail Park, Ferry Road, Cardiff,	0.0%	0	0.0%	0	0.0%	0	0.0%	0	0.0%	0	0.0%	0
CF11 0JR IKEA, Ferry Road, Cardiff, CF11 0XR	0.0%	0	0.0%	0	0.0%	0	0.0%	0	0.0%	0	0.0%	0
Leckwith Village Centre, CF11 8AZ	0.0%	0	0.0%	0	0.0%	0	0.0%	0	0.0%	0	0.0%	0
Leekes, Cowbridge Road, Talbot Green, Pontyclun, CF72 8XU	3.2%	11	3.7%	2	13.0%	7	0.0%	0	3.4%	0	6.6%	2
Lidl, Cardiff Bay Retail Park, Ferry Road, Cardiff, CF11 0JR	0.0%	0	0.0%	0	0.0%	0	0.0%	0	0.0%	0	0.0%	0
Lidl, Leckwith Road, Cardiff, CF11 8AZ	0.0%	0	0.0%	0	0.0%	0	0.0%	0	0.0%	0	0.0%	0
Llantrisant Town Centre Lord & Butler, The Old Warehouse, Cardiff, CF11	0.0% 0.0%	0	0.0% 0.0%	0	0.0% 0.0%	0	0.0% 0.0%	0	0.0% 0.0%	0	0.0% 0.0%	0
8TT Market, Portmanmoor Road,	0.0%	0	0.0%	0	0.0%	0	0.0%	0	0.0%	0	0.0%	0
Cardiff, CF24 5HB Marks and Spencer (M&S), Queen Street, St Davids Centre, Cardiff, CF10	0.0%	0	0.0%	0	0.0%	0	0.0%	0	0.0%	0	0.0%	0
2XG Marks and Spencer (M&S), Talbot Green Shopping Park, Talbot Green, CF72 8RB	0.0%	0	0.0%	0	0.0%	0	0.0%	0	0.0%	0	0.0%	0
Midway Retail Park, Pontypridd, CF37 5BL	0.4%	1	0.0%	0	0.0%	0	0.7%	1	0.0%	0	0.0%	0
Morganstown Village Centre, CF15 8LE	0.0%	0	0.0%	0	0.0%	0	0.0%	0	0.0%	0	0.0%	0
Morrisons Superstore, Cardiff Bay, Cardiff, CF11 0JP	0.0%	0	0.0%	0	0.0%	0	0.0%	0	0.0%	0	0.0%	0
Ninian Park Local Centre, Cardiff, CF11 8ES	0.0%	0	0.0%	0	0.0%	0	0.0%	0	0.0%	0	0.0%	0
Peacocks, Albany Road, Cardiff, CF24 3LL	0.0%	0	0.0%	0	0.0%	0	0.0%	0	0.0%	0	0.0%	0
Pontcanna Local Centre, Cardiff, CF11 9ND	0.0%	0	0.0%	0	0.0%	0	0.0%	0	0.0%	0	0.0%	0
Radyr Local Centre, Cardiff Sainsbury's Superstore, Queen Street, Cardiff,	0.0% 0.0%	0	0.0% 0.0%	0	0.0% 0.0%	0	0.0% 0.0%	0	0.0% 0.0%	0	0.0% 0.0%	0
CF10 2BJ Savers, Albany Road, Cardiff, CF24 3LH	0.0%	0	0.0%	0	0.0%	0	0.0%	0	0.0%	0	0.0%	0
Screwfix, Main Avenue, Pontypridd, CF37 5UD	0.7%	2	0.0%	0	0.0%	0	1.1%	2	0.0%	0	0.0%	0
Screwfix, Penarth Road, Cardiff, CF11 8TU	0.0%	0	0.0%	0	0.0%	0	0.0%	0	0.0%	0	0.0%	0
Selco Builders Warehouse, Glynstell Close, Hadfield Road, Cardiff, CF11 8EY	0.1%	0	0.0%	0	0.0%	0	0.0%	0	0.0%	0	0.6%	0
Sheppards Pharmacy, Commercial Street, Beddau, Pontypridd, CF38	0.0%	0	0.0%	0	0.0%	0	0.0%	0	0.0%	0	0.0%	0
2DB Sheppards Pharmacy, Dyffryn Road, Rhydyfelin,	0.0%	0	0.0%	0	0.0%	0	0.0%	0	0.0%	0	0.0%	0

Weighted:					for	Ne	xus P	lar	ning				
	Total		Zone 1		Zone 2		Zone 3		Zone 4		Zone 5		
Pontypridd, CF37 5RW													
Talbot Green Shopping Park, Talbot Green, Pontyclun, CF72 8LW	0.0%	0	0.0%	0	0.0%	0	0.0%	0	0.6%	0	0.0%	0	
Talbot Green Town Centre	0.0%	0	0.0%	0	0.0%	0	0.0%	0	0.0%	0	0.0%	0	
Tesco Extra, Gelli-Hirion Industrial Estate,	2.1%	7	0.0%	0	0.0%	0	3.5%	7	0.0%	0	0.0%	0	
Pontypridd, CF37 5SN Tesco Extra, Green Park, Talbot Green, Pontyclun, CF72 8RB	0.4%	1	0.0%	0	0.0%	0	0.7%	1	0.0%	0	0.0%	0	
The Pumping Station, Penarth Road, Cardiff, CF11 8TT	0.0%	0	0.0%	0	0.0%	0	0.0%	0	0.0%	0	0.0%	0	
Tongwynlais Pharmacy, Merthyr Road, Cardiff, CF15 7LF	0.0%	0	0.0%	0	0.0%	0	0.0%	0	0.0%	0	0.0%	0	
Toolstation, Sloper Road, Cardiff, CF11 8AB	2.6%	9	0.0%	0	0.0%	0	4.3%	8	0.0%	0	1.3%	0	
Treforest Village Centre, CF37 1SN	0.0%	0	0.0%	0	0.0%	0	0.0%	0	0.0%	0	0.0%	0	
Vale Retail Park, A473, Pontyclun, CF72 8PZ	0.0%	0	0.0%	0	0.0%	0	0.0%	0	0.0%	0	0.0%	0	
Well Pharmacy, Church Road, Tonteg, CF38 1EG	0.0%	0	0.0%	0	0.0%	0	0.0%	0	0.0%	0	0.0%	0	
Well Pharmacy, Station Road, Radyr, Cardiff, CF15 8AA	0.0%	0	0.0%	0	0.0%	0	0.0%	0	0.0%	0	0.0%	0	
Whitchurch Local Centre, Cardiff, CF14 1DA	0.0%	0	0.0%	0	0.0%	0	0.0%	0	0.0%	0	0.0%	0	
Woodland Walk, Heol Creigiau, Pontypridd, CF38 1BG	0.8%	3	0.0%	0	0.0%	0	1.3%	3	0.0%	0	0.0%	0	
Zone 4													
Chase Living, A48, Cowbridge, CF71 7DT	0.0%	0	0.0%	0	0.0%	0	0.0%	0	0.0%	0	0.0%	0	
Co-Op Food, Boverton Road, Llantwit Major, CF61 1XA	0.0%	0	0.0%	0	0.0%	0	0.0%	0	0.0%	0	0.0%	0	
Co-Op Food, Gileston Road, St. Athan, Barry, CF62 4PZ	0.0%	0	0.0%	0	0.0%	0	0.0%	0	0.0%	0	0.0%	0	
Cowbridge Town Centre	0.3%	1	0.0%	0	0.0%	0	0.0%	0	6.3%	1	0.0%	0	
Cross Farm Nursery,	0.0%	0	0.0%	0	0.0%	0	0.0%	0	0.6%	0	0.0%	0	
Cowbridge, CF71 7RN Llandow Trading Estate, Llandow, Cowbridge,	0.0%	0	0.0%	0	0.0%	0	0.0%	0	0.0%	0	0.0%	0	
CF71 7PB Llantwit Major Town Centre	0.0%	0	0.0%	0	0.0%	0	0.0%	0	0.6%	0	0.0%	0	
Londis, Rectory Road, St Athan, CF62 4PF	0.0%	0	0.0%	0	0.0%	0	0.0%	0	0.0%	0	0.0%	0	
St Athan Village Centre The Place for Homes	0.0% 0.0%	0	0.0% 0.0%	0	0.0% 0.0%	0	0.0% 0.0%	0	0.0% 0.0%	0	0.0% 0.0%	0	
Furniture Store, Sutton Road, Llandow, CF71 7PA	0.070	U	0.070	U	0.076	U	0.070	U	0.070	U	0.070	U	
Waitrose, Birds Lane, Cowbridge, CF71 7AG Zone 5	0.0%	0	0.0%	0	0.0%	0	0.0%	0	0.6%	0	0.0%	0	
Brynawel Fuchsia & Garden Centre, Sully Road, Dinas Powys, Penarth, CF64 2TR	0.0%	0	0.0%	0	0.0%	0	0.0%	0	0.6%	0	0.0%	0	
Cogan Local Centre, Penarth, CF64 2LD	0.1%	0	0.0%	0	0.0%	0	0.0%	0	0.0%	0	1.1%	0	
Dinas Powys Town Centre, CF64 4AA	0.0%	0	0.0%	0	0.0%	0	0.0%	0	0.0%	0	0.0%	0	
Ivor Owen Pharmacy, Cornerswell Road, Penarth, CF64 2UW	0.0%	0	0.0%	0	0.0%	0	0.0%	0	0.0%	0	0.0%	0	
Penarth Town Centre Stanwell Road Local Centre,	1.6% 0.0%	5 0	0.0% 0.0%	0	0.0% 0.0%	0	0.0% 0.0%	0	0.0% 0.0%	0	19.9% 0.0%	5 0	
Penarth, CF64 3LQ Sully Village Centre, CF64	0.0%	0	0.0%	0	0.0%	0	0.0%	0	0.0%	0	0.0%	0	

Weighted:					for	Ne	exus I	Plar	nning				
	Total		Zone	1	Zone 2	2	Zone 3	3	Zone 4		Zone	5	
5SL													
Tesco Superstore, Terra Nova Way, Penarth, CF64 1SA	0.4%	1	0.0%	0	0.0%	0	0.0%	0	0.0%	0	5.2%	1	
Outside Survey Area Abergavenny Town Centre,	0.0%	0	0.0%	0	0.0%	0	0.0%	0	0.0%	0	0.0%	0	
NP7 5SD Aldi, Batchelor Road, Gabalfa, Cardiff, CF14	0.0%	0	0.0%	0	0.0%	0	0.0%	0	0.0%	0	0.0%	0	
3AX Aldi, Caerphilly Road,	0.0%	0	0.0%	0	0.0%	0	0.0%	0	0.0%	0	0.0%	0	
Cardiff, CF14 4QF Aldi, Dartington Drive, Pontprennau, Cardiff,	0.0%	0	0.0%	0	0.0%	0	0.0%	0	0.0%	0	0.0%	0	
CF23 8SQ Aldi, Treseder Way, Cardiff, CF5 5NU	0.0%	0	0.0%	0	0.0%	0	0.0%	0	0.0%	0	0.0%	0	
Argos, Colchester Avenue, Pen-y-lan, Cardiff, CF23 9XN	0.0%	0	0.0%	0	0.0%	0	0.0%	0	0.0%	0	0.0%	0	
Argos, Ynysangharad Road, Pontypridd, CF37 4DA	0.0%	0	0.0%	0	0.0%	0	0.0%	0	0.0%	0	0.0%	0	
Asda, Castle Street, Maesteg, CF34 9UN	0.0%	0	0.0%	0	0.0%	0	0.0%	0	0.0%	0	0.0%	0	
Asda, Dering Road, Pontprennau, Cardiff, CF23 8NL	0.0%	0	0.0%	0	0.0%	0	0.0%	0	0.0%	0	0.0%	0	
Asda, Pontygwindy Road, Caerphilly, CF83 3SX	0.0%	0	0.0%	0	0.0%	0	0.0%	0	0.0%	0	0.0%	0	
Asda, Pyle Industrial Estate, Pyle, Bridgend, CF33 6BU	0.0%	0	0.0%	0	0.0%	0	0.0%	0	0.0%	0	0.0%	0	
Asda, Riverside Retail Park, Aberdare, CF44 0AH	0.0%	0	0.0%	0	0.0%	0	0.0%	0	0.0%	0	0.0%	0	
B&M, Ashbourn Way, Llanishen, Cardiff, CF14 5EB	4.2%	14	0.0%	0	0.0%	0	7.1%	14	0.0%	0	0.0%	0	
B&M, John Street, Porthcawl, CF36 3BA	0.0%	0	0.0%	0	0.0%	0	0.0%	0	0.0%	0	0.0%	0	
B&M, Western Avenue Retail Park, Cardiff, CF14 3AT	0.0%	0	0.0%	0	0.0%	0	0.0%	0	0.0%	0	0.0%	0	
B&Q, Cowbridge Road West, Culverhouse Cross, Cardiff, CF5 5TG	28.3%	93	51.6%	22	3.2%	2	28.3%	55	31.7%	4	39.3%	10	
B&Q, Dering Road, Pontprennau, Cardiff, CF23 8NL	1.3%	4	3.6%	2	0.0%	0	1.3%	3	0.0%	0	0.6%	0	
B&Q, Gallagher Retail Park, Caerphilly, CF83 3NL	2.1%	7	0.0%	0	0.0%	0	3.5%	7	0.0%	0	0.0%	0	
B&Q, Ynysangharad Road, Pontypridd, CF37 4DA	6.5%	21	0.0%	0	1.6%	1	10.5%	20	0.0%	0	0.0%	0	
Barnstaple Town Centre, EX31 1HG	0.0%	0	0.0%	0	0.0%	0	0.0%	0	0.0%	0	0.0%	0	
Bath City Centre, BA1 1UG Boots, Heath Park Way, Cardiff, CF14 4XW	0.0% 0.0%	0	0.0% 0.0%	0	0.0% 0.0%	0	0.0% 0.0%	0	0.0% 0.0%	0	0.0% 0.0%	0	
Bristol City Centre, BS1	0.0%	0	0.0%	0	0.0%	0	0.0%	0	0.0%	0	0.0%	0	
British Heart Foundation Furniture & Electrical, Wimborne Road,	0.0%	0	0.0%	0	0.0%	0	0.0%	0	0.0%	0	0.0%	0	
Bournemouth, BH9 2EY Brown Lennox Retail Park, Ynysangharad Road, Pontypridd, CF37 4DA	0.0%	0	0.0%	0	0.0%	0	0.0%	0	0.0%	0	0.0%	0	
Caerphilly Town Centre Canton Local Centre,	0.0% 0.0%	0	0.0% 0.0%	0	0.0% 0.0%	0	0.0% 0.0%	0	0.0% 0.0%	0 0	0.0% 0.0%	0	
Cardiff, CF5 1QY Cardiff Garden Centre, Newport Road, St	0.4%	1	0.0%	0	0.0%	0	0.7%	1	0.0%	0	0.0%	0	
Newport Road, St. Mellons, Cardiff, CF3 2WJ													
Cardiff Gate Retail Park, Dering Road,	0.7%	2	0.0%	0	0.0%	0	1.1%	2	0.0%	0	0.0%	0	

Weighted:					for	Ne	exus F	'la n	nning				
	Total		Zone 1		Zone 2		Zone 3	3	Zone 4	ı	Zone 5		
Pontprennau, Cardiff,													
CF23 8NL Cardiff Lifestyle Shopping Park, Llanishen, Cardiff,	0.0%	0	0.0%	0	0.0%	0	0.0%	0	0.0%	0	0.0%	0	
CF14 5DY Carpet Castle, Nantgarw Road, Caerphilly, CF83	0.0%	0	0.0%	0	0.0%	0	0.0%	0	0.0%	0	0.0%	0	
1BW Central London / West End, WC2E 9JT	0.0%	0	0.0%	0	0.0%	0	0.0%	0	0.0%	0	0.0%	0	
Cirencester Town Centre, GL7 1QA	0.0%	0	0.0%	0	0.0%	0	0.0%	0	0.0%	0	0.0%	0	
Cribbs Causeway, Kessels Road, Patchway, Bristol, BS34 5DG	0.0%	0	0.0%	0	0.0%	0	0.0%	0	0.0%	0	0.0%	0	
Currys, Newport Road, Cardiff, CF23 9AD	0.0%	0	0.0%	0	0.0%	0	0.0%	0	0.0%	0	0.0%	0	
Cwmbran Town Centre, NP44 1PL	0.0%	0	0.0%	0	0.0%	0	0.0%	0	0.0%	0	0.0%	0	
Cyfarthfa Retail Park, Merthyr Tydfil, CF48 1HY	0.0%	0	0.0%	0	0.0%	0	0.0%	0	0.0%	0	0.0%	0	
District Shopping Centre, Excalibur Drive, Llanishen, Cardiff, CF14 9BB	0.0%	0	0.0%	0	0.0%	0	0.0%	0	0.0%	0	0.0%	0	
Dobbies Garden Centre, Siemens Way, Bon-y-maen, Swansea,	0.0%	0	0.0%	0	0.0%	0	0.0%	0	0.0%	0	0.0%	0	
SA7 9FT Dragon Retail Park, Newport	0.0%	0	0.0%	0	0.0%	0	0.0%	0	0.0%	0	0.0%	0	
Road, Cardiff, CF23 9AD Dunelm, Spytty Road,	0.0%	0	0.0%	0	0.0%	0	0.0%	0	0.0%	0	0.0%	0	
Newport, NP19 4QT Ely Local Centre, Cardiff,	0.0%	0	0.0%	0	0.0%	0	0.0%	0	0.0%	0	0.0%	0	
CF5 4LL Farmfoods, Cymmer Road, Porth, CF39 9BL	0.0%	0	0.0%	0	0.0%	0	0.0%	0	0.0%	0	0.0%	0	
Farmfoods, Pentwyn Road, Cardiff, CF23 7XH	0.0%	0	0.0%	0	0.0%	0	0.0%	0	0.0%	0	0.0%	0	
Farmfoods, Treseder Way, Ely, Cardiff, CF5 5NU	0.0%	0	0.0%	0	0.0%	0	0.0%	0	0.0%	0	0.0%	0	
Fforestfach Retail Park, Pontardulais Road, Cadle, Fforest-fach, Swansea, SA5 4BA	0.0%	0	0.0%	0	0.0%	0	0.0%	0	0.0%	0	0.0%	0	
Gallagher Retail Park, Parc Pontypandy, Caerphilly, CF83 3GX	3.2%	11	0.0%	0	0.0%	0	5.4%	11	0.0%	0	0.0%	0	
Go Outdoors, Newport Road, Cardiff, CF23 9AE	0.0%	0	0.0%	0	0.0%	0	0.0%	0	0.0%	0	0.0%	0	
Heathrow Airport, Longford, London, TW6 1AH	0.0%	0	0.0%	0	0.0%	0	0.0%	0	0.0%	0	0.0%	0	
Home Bargains, Cowbridge Road West, Cardiff, CF5 5TD (Near Fitspace Gym	2.1%	7	0.0%	0	0.0%	0	3.5%	7	0.0%	0	0.0%	0	
abnd Domino's Pizza) Home Bargains, Pontygwindy Road, Caerphilly, CF83 3HF	0.0%	0	0.0%	0	0.0%	0	0.0%	0	0.0%	0	0.0%	0	
Iceland, Cowbridge Road East, Canon, Cardiff, CF5 1GW	0.0%	0	0.0%	0	0.0%	0	0.0%	0	0.0%	0	0.0%	0	
In Stitches, New Road, Porthcawl, CF36 5DL	0.2%	1	0.0%	0	1.6%	1	0.0%	0	0.0%	0	0.0%	0	
Kenfig Hill Village Centre, CF33 6DL	0.0%	0	0.0%	0	0.0%	0	0.0%	0	0.0%	0	0.0%	0	
Kingston upon Thames Town Centre, KT1 1QY	0.0%	0	0.0%	0	0.0%	0	0.0%	0	0.0%	0	0.0%	0	
Lidl, Colchester Avenue, Cardiff, CF23 9AN	0.0%	0	0.0%	0	0.0%	0	0.0%	0	0.0%	0	0.0%	0	
Lidl, Cowbridge Road West, Cardiff, CF5 5TD	0.0%	0	0.0%	0	0.0%	0	0.0%	0	0.0%	0	0.0%	0	
Lidl, Station Road, Cardiff,	0.0%	0	0.0%	0	0.0%	0	0.0%	0	0.0%	0	0.0%	0	

Weighted:					for	Ne	exus P	lar	ning			February 2023
	Total		Zone 1		Zone 2		Zone 3		Zone 4		Zone 5	
CF14 2FB												
Llandaff North Local Centre, Cardiff, CF14 2LU	0.0%	0	0.0%	0	0.0%	0	0.0%	0	0.0%	0	0.0%	0
Lloyds Pharmacy, Pisgah Street, Kenfig Hill, CF33 6BY	0.0%	0	0.0%	0	0.0%	0	0.0%	0	0.0%	0	0.0%	0
Lloys Pharmacy, Ton-Y-Felin Road,	0.0%	0	0.0%	0	0.0%	0	0.0%	0	0.0%	0	0.0%	0
Caerphilly, CF83 1PA Lowestoft Town Centre, NR32 1JB	0.0%	0	0.0%	0	0.0%	0	0.0%	0	0.0%	0	0.0%	0
Marks and Spencer (M&S), Avenue Retail Park, Rhymney River Bridge	0.0%	0	0.0%	0	0.0%	0	0.0%	0	0.0%	0	0.0%	0
Road, Cardiff, CF23 9AF Merthyr Tydfil Town Centre, CF47 8AP	0.0%	0	0.0%	0	0.0%	0	0.0%	0	0.0%	0	0.0%	0
Mind, Cowbridge Road East, Cardiff, CF5 1HD	0.0%	0	0.0%	0	0.0%	0	0.0%	0	0.0%	0	0.0%	0
Morrisons Superstore, Castle Court, Caerphilly, CF83 1XP	0.0%	0	0.0%	0	0.0%	0	0.0%	0	0.0%	0	0.0%	0
Morrisons Superstore, Newport Road, Pen-y-lan, Cardiff, CF23 9UF	0.0%	0	0.0%	0	0.0%	0	0.0%	0	0.0%	0	0.0%	0
Morrisons Superstore, Ty-Glas Road, Llanishen, Cardiff, CF14 5EP	0.0%	0	0.0%	0	0.0%	0	0.0%	0	0.0%	0	0.0%	0
Neath Town Centre	0.0%	0	0.0%	0	0.0%	0	0.0%	0	0.0%	0	0.0%	0
Nottage Village Centre	0.0%	0	0.0%	0	0.0%	0	0.0%	0	0.0%	0	0.0%	0
Oxford City Centre, OX1 3JE	0.0%	0	0.0%	0	0.0%	0	0.0%	0	0.0%	0	0.0%	0
Pembroke Dock Town Centre	0.0%	0	0.0%	0	0.0%	0	0.0%	0	0.0%	0	0.0%	0
Pontardawe Town Centre, SA8 4EB Pontycymmer Village	0.0%	0	0.0%	0	0.0%	0	0.0%	0	0.0%	0	0.0%	0
Centre, CF32 8NW												
Pontypridd Town Centre Port Talbot Town Centre	0.0% 0.0%	0	0.0% 0.0%	0	0.0% 0.0%	0	0.0% 0.0%	0	0.0% 0.0%	0	0.0% 0.0%	0
Porth Town Centre, CF39 9PU	0.0%	0	0.0%	0	0.0%	0	0.0%	0	0.0%	0	0.0%	0
Porthcawl Town Centre	0.0%	0	0.0%	0	0.0%	0	0.0%	0	0.0%	0	0.0%	0
Portsmouth City Centre, PO1 4RL	0.0%	0	0.0%	0	0.0%	0	0.0%	0	0.0%	0	0.0%	0
Pyle Garden Centre, Heol Mostyn, Pyle, Bridgend, CF33 6BJ	0.4%	1	0.0%	0	2.7%	1	0.0%	0	0.0%	0	0.0%	0
Raglan Garden Centre, Abergavenny Road,	0.0%	0	0.0%	0	0.0%	0	0.0%	0	0.0%	0	0.0%	0
Raglan, Usk, NP15 2BH Ross on Wye Town Centre	0.0%	0	0.0%	0	0.0%	0	0.0%	0	0.0%	0	0.0%	0
Sainsbury's Superstore, Brown Lennox Retail	0.0%	0	0.0%	0	0.0%	0	0.0%	0	0.0%	0	0.0%	0
Park, Pontypridd, CF37 4DA Sainsbury's Superstore,	0.0%	0	0.0%	0	0.0%	0	0.0%	0	0.0%	0	0.0%	0
Colchester Avenue, Penylan, Cardiff, CF23 9XN												
Sainsbury's Superstore, District Shopping Centre, Excalibur Drive, Thornhill, Llanishen, Cardiff, CF14 9BB	0.0%	0	0.0%	0	0.0%	0	0.0%	0	0.0%	0	0.0%	0
Seager Retail Park, Newport Road, Cardiff, CF23 9AA	0.0%	0	0.0%	0	0.0%	0	0.0%	0	0.0%	0	0.0%	0
SofaSofa, Viaduct Works, Crumlin, Newport, NP11 3PL	0.0%	0	0.0%	0	0.0%	0	0.0%	0	0.0%	0	0.0%	0
Sunnyside Nursery, Chepstow Road,	0.0%	0	0.0%	0	0.0%	0	0.0%	0	0.6%	0	0.0%	0
Langstone, NP18 2JN Swansea City Centre	0.0%	0	0.0%	0	0.0%	0	0.0%	0	0.0%	0	0.0%	0

Vale of Glamorgan Household Survey for Nexus Planning

	Total	l	Zone	1	Zone 2		Zone	3	Zone 4	4	Zone	5
Swansea Enterprise Park, Llansamlet, Swansea, SA7 9RG	0.0%	0	0.0%	0	0.0%	0	0.0%	0	0.0%	0	0.0%	0
Tesco Extra, Excelsior Road, Cardiff, CF14 3AT	0.0%	0	0.0%	0	0.0%	0	0.0%	0	0.0%	0	0.0%	0
Tesco Superstore, Crickhowell Road, St. Mellons, Cardiff, CF3 0EF	0.0%	0	0.0%	0	0.0%	0	0.0%	0	0.0%	0	0.0%	0
Tesco Superstore, Crossways Retail Park, Parc Pontypandy, Caerphilly, CF83 3NL	0.0%	0	0.0%	0	0.0%	0	0.0%	0	0.0%	0	0.0%	0
Tesco Superstore, Depot Road, Aberdare, CF44 8DL	0.0%	0	0.0%	0	0.0%	0	0.0%	0	0.0%	0	0.0%	0
The Avenue Retail Park, Newport Road, Cardiff, CF23 9AE	0.0%	0	0.0%	0	0.0%	0	0.0%	0	0.0%	0	0.0%	0
Trago Mills, Swansea Road, Merthyr Tydfil, CF48 1HT	0.0%	0	0.0%	0	0.0%	0	0.0%	0	0.0%	0	0.0%	0
Tredz Bikes, Enterprise Park, Castell Close, Llansamlet, Swansea, SA7 9FH	0.0%	0	0.0%	0	0.0%	0	0.0%	0	0.0%	0	0.0%	0
Waitrose, Croescadarn Close, Pontprennau, Cardiff, CF23 8AN	0.0%	0	0.0%	0	0.0%	0	0.0%	0	0.0%	0	0.0%	0
Wickes, Dragon Retail Park, Newport Road, Cardiff, CF23 9AD	1.1%	4	0.0%	0	0.0%	0	1.8%	4	0.0%	0	0.0%	0
Wilko, Colchester Avenue, Pen-y-lan, Cardiff, CF23 9AN	0.7%	2	0.0%	0	0.0%	0	1.1%	2	0.0%	0	0.0%	0
Others												
Other	0.0%	0	0.0%	0	0.0%	0	0.0%	0	0.0%	0	0.0%	0
Abroad	0.0%	0	0.0%	0	0.0%	0	0.0%	0	0.0%	0	0.0%	0
Internet / delivery	0.0%	0	0.0%	0	0.0%	0	0.0%	0	0.0%	0	0.0%	0
(Don't do this type of shopping)	0.0%	0	0.0%	0	0.0%	0	0.0%	0	0.0%	0	0.0%	0
(Don't know / can't remember)	0.0%	0	0.0%	0	0.0%	0	0.0%	0	0.0%	0	0.0%	0
Weighted base: Sample:		329 308		42 61		52 54		195 64		14 58		26 71

Zone 2 Zone 3 Zone 4 **Total** Zone 1 Zone 5 Q17 Where did you last buy furniture, carpets and floor coverings? Excl. Nulls & SFT Zone 1 Aldi, Brooklands Retail 0.0% 0.0% 0.0% 0.0% 0 0.0% 0.0% 0 Park. Culverhouse Cross, Cardiff, CF5 6XW Asda, Ffordd Y Mileniwm, 0.0% 0.0% 0.0% 0.0% 0 0.0% 0 0.0% 0 Barry, CF62 5AT B&M, Port Road, 0.0% 0.0% 0 0.0% 0 0.0% 0 0 0.0% 0 0.0% 0 Culverhouse Cross, Cardiff, CF5 6XW 0.0% 0.0% B&M. Waterfront Retail 0.5% 0.8% 0 0 0.0% 0 0 4.0% 1 1 Park, Barry, CF63 4BA Barry Town Centre 15.1% 0.0% 0.0% 0.7% 2.6% 7.0% 0 Boots, Holton Road, Barry, 0 0.0% 0 0.0% 0 0.0% 0.0% 0 0.0% 0 0 0.0% CF63 4SW Briscombe Retail Park, 0.0% 0 0.0% 0 0.0% 0 0.0% 0 0.0% 0 0.0% 0 Barry, CF63 2QW BUYology, Ty Verlon 0.0% 0 0.0% 0 0.0% 0.0% 0.0% 0.0% 0 0 0 0 Industrial Estate, Cardiff Road, Barry, CF63 2BE Culverhouse Cross / 4.6% 11 4.3% 1.1% 0 6.2% 8 0.0% 0 4.0% 1 Brooklands Retail Park Cardiff, CF5 6YZ Daniel Street Local Centre, 0.0% 0.0% 0.0% 0.0% 0.0% 0.0% 0 Barry, CF63 1QW Evans Pharmacy, Park 0 0.0% 0 0.0% 0 0.0% 0 0.0% 0.0% 0 0.0% 0 Cresent, Barry, CF62 6HD Halfords, Heol Ceiniog, 0.0% 0 0.0% 0 0.0% 0 0.0% 0 0.0% 0 0.0% 0 Barry, CF63 4BA Holton Road Local Centre, 0.0% 0 0.0% 0 0.0% 0 0.0% 0 0.0% 0 0.0% 0 Barry, CF63 4SW Home Bargains, Palmerston 0.0% 0 0.0% 0 0.0% 0 0.0% 0 0.0% 0 0.0% 0 Road, Barry, CF63 2PE Home Bargains, Thompson 0.0% 0 0.0% 0 0.0% 0 0.0% 0 0.0% 0 0.0% 0 Street, Barry, CF63 4JN Howdens, Cardiff Road, 0.0% 0 0.0% 0 0.0% 0 0.0% 0 0.0% 0 0.0% 0 Barry, CF63 2PO Iceland, Holton Road, Barry, 0.0% 0 0.0% 0 0.0% 0 0.0% 0 0.0% 0 0.0% 0 CF63 4HP 0.0% Iceland, Palmerston Road, 0.0% 0 0.0% 0 0.0% 0 0.0% 0 0.0% 0 0 Barry, CF63 2PE Lidl, Cennin Pedr, Barry, 0 0.0% 0.0% 0.0% 0 0.0% 0 0.0% 0 0.0% CF63 1BP 6.9% Marks and Spencer (M&S), 9 4.9% 0 5.4% 6.5% 16 5.5% 2 7.1% 3 1 Copthorne Way, Culverhouse Cross, Cardiff, CF5 6YZ Morrisons Superstore, Penny 0.0% 0 0.0% 0 0.0% 0.0% 0 0.0% 0 0.0% 0 0 Way, Barry, CF63 4BA MW Phillips Chemists, 0.0% 0 0.0% 0 0.0% 0 0.0% 0 0.0% 0 0.0% 0 Barry Road, Barry, CF63 1BA Pughs Garden Village, Port 0.0% 0.0% 0.0% 0.0% 0.0% 0.0% 0 Road, Wenvoe, Cardiff. CF5 6AD Rhoose Pharmacy, 0.0% 0.0% 0.0% 0.0% 0.0% 0.0% 0 Fontygary Road, Rhoose, CF62 3DT 0.0% 0.0% Rhoose Village Centre 0 0.0% 0 0 0.0% 0 0.0% 0 0.0% 0 Screwfix, LDS House, TY 0.0% 0.0% 0 0.0% 0 0.0% 0 0.0% 0 0.0% 0 Verlon Industrial Estate, Barry, CF63 2BE St. Brides Pharmacy, 0.0% 0.0% 0.0% 0.0% 0.0% 0.0% 0 Ramsey Road, Barry, CF62 9DN Tesco Extra, Culverhouse 0.0% 0 0.0% 0 0.0% 0 0.0% 0 0.0% 0 0.0% 0 Cross, Cardiff, CF5 6XQ Tesco Superstore, Stirling 0.0% 0 0.0% 0 0.0% 0.0% 0 0.0% 0 0.0% 0 Road, Colcot, Barry, CF62 Toolstation, Ty Verlon 0.0% 0.0% 0.0% 0.0% 0.0% 0.0% 0 Industrial Estate, Cardiff

Weighted:					for	Ne	xus P	lar	ning			
	Total		Zone 1		Zone 2		Zone 3		Zone 4	ļ	Zone 5	
Road, Barry, CF63 2BE												
Ty Verlon Industrial Estate, Cardiff Road, Barry, CF63 2BE	0.1%	0	0.8%	0	0.0%	0	0.0%	0	0.0%	0	0.0%	0
Valegate Retail Park, Copthorne Way, Culverhouse Cross,	0.2%	0	0.0%	0	0.0%	0	0.0%	0	4.9%	0	0.0%	0
Cardiff, CF5 6EH												
Waterfront Retail Park, Heol Ceiniog, Barry, CF63 4BA	0.0%	0	0.0%	0	0.0%	0	0.0%	0	0.0%	0	0.0%	0
West Quay Medical Centre, Hood Road, Barry, CF62 5QN	0.0%	0	0.0%	0	0.0%	0	0.0%	0	0.0%	0	0.0%	0
Zone 2 Aberkenfig Village Centre, CF32 9BA	1.2%	3	0.0%	0	6.8%	3	0.0%	0	0.0%	0	0.0%	0
Aldi, Brackla Street, Bridgend, CF31 1BZ	0.0%	0	0.0%	0	0.0%	0	0.0%	0	0.0%	0	0.0%	0
Asda, Coychurch Road, Bridgend, CF31 3AG	0.0%	0	0.0%	0	0.0%	0	0.0%	0	0.0%	0	0.0%	0
B&M, York Place, Retail Development, Bridgend, CF31 3XX	0.0%	0	0.0%	0	0.0%	0	0.0%	0	0.0%	0	0.0%	0
B&Q, Waterton Retail Park, Royal London Park, Bridgend, CF31 3TN	0.7%	2	0.0%	0	3.8%	2	0.0%	0	0.0%	0	0.0%	0
Bridgend Designer Outlet, Derwen, Bridgend, CF32 9SU	0.0%	0	0.0%	0	0.0%	0	0.0%	0	0.0%	0	0.0%	0
Bridgend Retail Park, Cowbridge Road, Bridgend, CF31 3XX	0.4%	1	0.0%	0	2.2%	1	0.0%	0	1.6%	0	0.0%	0
Bridgend Town Centre	1.4%	4	0.8%	0	6.8%	3	0.0%	0	3.3%	0	0.0%	0
Brynmenyn Village Centre, CF32 9LL	0.0%	0	0.0%	0	0.0%	0	0.0%	0	0.0%	0	0.0%	0
Coedcae Lane Industrial Estate, Coedcae Lane, Pontyclun, CF72 9HG	0.3%	1	0.0%	0	1.9%	1	0.0%	0	0.0%	0	0.0%	0
Dunelm, Waterton Road, Bridgend, CF31 3XX	0.5%	1	0.0%	0	1.1%	0	0.0%	0	7.0%	1	0.0%	0
Ewenny Garden Centre, Wick Road, Ewenny, Bridgend, CF35 5AX	0.0%	0	0.0%	0	0.0%	0	0.0%	0	0.0%	0	0.0%	0
Ewenny Village Centre	0.0%	0	0.0%	0	0.0%	0	0.0%	0	0.0%	0	0.0%	0
Farmfoods, Pentre Felin Retail Park, Tondu, CF32 9GP	0.0%	0	0.0%	0	0.0%	0	0.0%	0	0.0%	0	0.0%	0
Gilfach Goch Village Centre, CF39 8SP	0.0%	0	0.0%	0	0.0%	0	0.0%	0	0.0%	0	0.0%	0
Hernston Retail Park, Cowbridge Road, Picton Gardens, Bridgend, CF31 3XX	0.3%	1	0.0%	0	1.1%	0	0.0%	0	1.6%	0	0.0%	0
Home Bargains, Bridgend Retail Park, Retail Park, Bypass Road, Picton Close, Bridgend, CF31 3XX	0.0%	0	0.0%	0	0.0%	0	0.0%	0	0.0%	0	0.0%	0
Home Bargains, Bypass Road, Picton Close, Bridgend, CF31 3XX	0.0%	0	0.0%	0	0.0%	0	0.0%	0	0.0%	0	0.0%	0
Home Bargains, Market Street, Bridgend, CF31 1LL	0.0%	0	0.0%	0	0.0%	0	0.0%	0	0.0%	0	0.0%	0
Home Bargains, Pentre Felin Retail Park, Maesteg Road, Bridgend, CF32 9GP	1.0%	2	0.0%	0	5.8%	2	0.0%	0	0.0%	0	0.0%	0
Homebase, Bridgend Retail Park, Cowbridge Road, Bridgend, CF31 3XX	0.0%	0	0.0%	0	0.0%	0	0.0%	0	0.0%	0	0.0%	0
Howdens, Bridgend Industrial Estate, Western Avenue, Bridgend, CF31	0.2%	0	0.0%	0	1.1%	0	0.0%	0	0.0%	0	0.0%	0

Weighted:					for	Ne	xus P	lar	ning				
	Total		Zone 1		Zone 2	,	Zone 3		Zone 4		Zone 5		
3RT													
Iceland, Brackla Street Centre, Bridgend, CF31 1DD	0.0%	0	0.0%	0	0.0%	0	0.0%	0	0.0%	0	0.0%	0	
Laleston Gardening Club, Parkfields, Pen-y-fai, Bridgend, CF31 4NQ	0.0%	0	0.0%	0	0.0%	0	0.0%	0	0.0%	0	0.0%	0	
Lidl, Bridgend Retail Park, Llys Tre Dwr, Bridgend, CF31 3LG	0.0%	0	0.0%	0	0.0%	0	0.0%	0	0.0%	0	0.0%	0	
Lidl, Maesteg Road, Tondu, CF32 9DF	0.0%	0	0.0%	0	0.0%	0	0.0%	0	0.0%	0	0.0%	0	
Llanharan Village Centre, CF72 9NR	0.0%	0	0.0%	0	0.0%	0	0.0%	0	0.0%	0	0.0%	0	
M&S, London Road, Bridgend, CF32 9SU	0.0%	0	0.0%	0	0.0%	0	0.0%	0	0.0%	0	0.0%	0	
Marie Curie Charity Shop, The Triangle, Brackla Way, Brackla, Bridgend, CF31 2LL	0.0%	0	0.0%	0	0.0%	0	0.0%	0	0.0%	0	0.0%	0	
Parc Plaza Retail Park, Waterton Road, Bridgend, CF31 3XX	0.2%	0	0.0%	0	0.0%	0	0.0%	0	4.2%	0	0.0%	0	
Paul Rogers Flooring, Dunraven Business Park, Coychurch Road, Bridgend, CF31 3AP	0.2%	0	0.0%	0	1.1%	0	0.0%	0	0.0%	0	0.0%	0	
Pentre Felin Retail Park, Maesteg Road, Bridgend, CF32 9GP	0.0%	0	0.0%	0	0.0%	0	0.0%	0	0.0%	0	0.0%	0	
Pencoed Town Centre Picton Court Retail Park, Bridgend, CF31 3XX	0.2% 0.0%	0	0.0% 0.0%	0	1.1% 0.0%	0	0.0% 0.0%	0	0.0% 0.0%	0	0.0% 0.0%	0	
Pontyclun Town Centre Sainsbury's Superstore, The Derwen, Bridgend, CF32 9ST	1.0% 0.0%	2	0.0% 0.0%	0	5.7% 0.0%	2 0	0.0% 0.0%	0	0.0% 0.0%	0	0.0% 0.0%	0	
Samantha B, Wick Road, Ewenny, Bridgend, CF35 5BL	0.0%	0	0.0%	0	0.0%	0	0.0%	0	0.0%	0	0.0%	0	
Sarn Village Centre, CF32 9NU	0.0%	0	0.0%	0	0.0%	0	0.0%	0	0.0%	0	0.0%	0	
Screwfix, Bridgend Industrial Estate, Bridgend, CF31 3TB	0.0%	0	0.0%	0	0.0%	0	0.0%	0	0.0%	0	0.0%	0	
Screwfix, Coedcae Lane Industrial Estate, Coedcae Lane, Pontyclun, CF72 9HG	0.0%	0	0.0%	0	0.0%	0	0.0%	0	0.0%	0	0.0%	0	
Spar, Ewenny Road, Bridgend, CF31 3HP	0.0%	0	0.0%	0	0.0%	0	0.0%	0	0.0%	0	0.0%	0	
Fesco Express, Cowbridge Road, Pontyclun, CF72 9EE	0.0%	0	0.0%	0	0.0%	0	0.0%	0	0.0%	0	0.0%	0	
Tesco Express, Coychurch Road, Pencoed, Bridgend, CF35 5NG	0.0%	0	0.0%	0	0.0%	0	0.0%	0	0.0%	0	0.0%	0	
Tesco Extra, Cowbridge Road, Bridgend, CF31 3SO	0.0%	0	0.0%	0	0.0%	0	0.0%	0	0.0%	0	0.0%	0	
Tesco Superstore, Brewery Lane, Bridgend, CF31 4AP	0.0%	0	0.0%	0	0.0%	0	0.0%	0	0.0%	0	0.0%	0	
Fonyrefail Village Centre, CF39 8EN	1.0%	2	0.0%	0	5.8%	2	0.0%	0	0.0%	0	0.0%	0	
Γoolstation, Raven Close, Bridgend Industrial Estate, Bridgend, CF31 3RJ	0.0%	0	0.0%	0	0.0%	0	0.0%	0	0.0%	0	0.0%	0	
Waterton Retail Park, Waterton Road, Bridgend, CF31 3TN	3.4%	8	0.8%	0	18.3%	8	0.0%	0	1.9%	0	0.0%	0	
Well Pharmacy, Park Lane, Mill Street, Tonyrefail, CF39 8AF	0.0%	0	0.0%	0	0.0%	0	0.0%	0	0.0%	0	0.0%	0	

Weighted:					for	No	exus I	Plan	ning				Fe	ebr
	Total		Zone 1		Zone 2		Zone 3	3	Zone 4		Zone 5			
Well Pharmacy, The Triangle, Brackla, Bridgend, CF31 2LL	0.0%	0	0.0%	0	0.0%	0	0.0%	0	0.0%	0	0.0%	0		
Wickes, Crowbridge Road, Waterton Link Centre, Waterton Road, CF31 3XX	0.0%	0	0.0%	0	0.0%	0	0.0%	0	0.0%	0	0.0%	0		
Zone 3 3D Flooring Supplies, Llandough Trading Estate, Penarth Road, Llandough, Cardiff, CF11 8RR	0.9%	2	0.0%	0	0.0%	0	1.7%	2	0.0%	0	0.0%	0		
Aldi, City Link Retail Park, Cardiff, CF24 1PQ	0.0%	0	0.0%	0	0.0%	0	0.0%	0	0.0%	0	0.0%	0		
Aldi, Ferry Road, Cardiff, CF11 0JR	0.0%	0	0.0%	0	0.0%	0	0.0%	0	0.0%	0	0.0%	0		
Aldi, Glamorgan Vale Retail Park, Talbot Green, Pontyclun, CF72 8RP	0.0%	0	0.0%	0	0.0%	0	0.0%	0	0.0%	0	0.0%	0		
Aldi, Midway Retail Park,	0.0%	0	0.0%	0	0.0%	0	0.0%	0	0.0%	0	0.0%	0		
Pontypridd, CF37 5BL Arthur Llewellyn Jenkins, Mwyndy Cross, Mwyndy, Cross, Pontyclun, CF72 8PN	1.3%	3	5.7%	2	0.0%	0	0.0%	0	1.9%	0	4.0%	1		
Asda, Capital Retail Park, Leckwith Road, Cardiff, CF11 8AZ	0.0%	0	0.0%	0	0.0%	0	0.0%	0	0.0%	0	0.0%	0		
Asda, Cardiff Bay Retail Park, Ferry Road, Cardiff, CF11 0JR	0.0%	0	0.0%	0	0.0%	0	0.0%	0	0.0%	0	0.0%	0		
Asda, Glamorgan Vale Retail Park, Llantrisant, CF72 8RP	0.0%	0	0.0%	0	0.0%	0	0.0%	0	0.0%	0	0.0%	0		
Asda, Longwood Drive, Coryton Roundabout, Cardiff, CF14 7EW	0.0%	0	0.0%	0	0.0%	0	0.0%	0	0.0%	0	0.0%	0		
B&M, Capital Retail Park, Cardiff, CF11 8AZ	0.0%	0	0.0%	0	0.0%	0	0.0%	0	0.0%	0	0.0%	0		
B&M, Cardiff Bay Retail Park, Ferry Road, Cardiff, CF11 0JR	0.0%	0	0.0%	0	0.0%	0	0.0%	0	0.0%	0	0.0%	0		
Caerphilly Garden Centre, Old Nantgarw Road, Nantgarw, Cardiff, CF15 7UN	0.0%	0	0.0%	0	0.0%	0	0.0%	0	0.0%	0	0.0%	0		
Capital Retail Park, Leckwith Road, Cardiff, CF11 8AU	2.4%	6	7.1%	3	0.0%	0	1.7%	2	0.0%	0	4.7%	1		
Cardiff Bay Local Centre, Cardiff, CF10 5BZ	0.0%	0	0.0%	0	0.0%	0	0.0%	0	0.0%	0	0.0%	0		
Cardiff Bay Retail Park, Cardiff, CF11 0JR	0.4%	1	2.2%	1	0.0%	0	0.0%	0	0.0%	0	1.3%	0		
Cardiff City Centre Cardiff Trade Park, Hadfield	15.9% 0.2%	39 1	0.0% 0.0%	0	0.0% 0.0%	0	25.8% 0.0%	35 0	10.2% 0.0%	1	15.5% 2.5%	4 1		
Road, Cardiff, CF11 8AQ Church Village Centre, CF38	0.2%	0	0.0%	0	0.0%	0	0.0%	0	0.0%	0	0.0%	0		
1PY City Link Retail Park,	0.5%	1	0.0%	0	0.0%	0	1.0%	1	0.0%	0	0.0%	0		
Cardiff, CF24 1PQ Clifton Pharmacy, Clifton	0.0%	0	0.0%	0	0.0%	0	0.0%	0	0.0%	0	0.0%	0		
Street, Cardiff, CF24 1PW Co-Op Food, Cardiff Road, Creigiau, Cardiff, CF15	0.0%	0	0.0%	0	0.0%	0	0.0%	0	0.0%	0	0.0%	0		
9NL Costco, Capital Retail Park, Leckwith Road, Cardiff,	0.4%	1	2.7%	1	0.0%	0	0.0%	0	0.0%	0	0.0%	0		
CF11 8EG Dunelm, Cardiff Road, Upper Boat Road,	0.5%	1	0.0%	0	0.0%	0	1.0%	1	0.0%	0	0.0%	0		
Pontypridd, CF37 5BP Farmfoods, Midway Retail Park, Pontypridd, CF37 5BL	0.0%	0	0.0%	0	0.0%	0	0.0%	0	0.0%	0	0.0%	0		

Weighted:					for	Ne	exus P	laı	nning			
	Total		Zone 1		Zone 2		Zone 3		Zone 4		Zone 5	;
FW Homestores, Hadfield	0.1%	0	0.0%	0	0.0%	0	0.0%	0	0.0%	0	0.7%	0
Road, Cardiff, CF11 8AQ Glamorgan Vale Retail Park, Llantrisant, CF72 8RP	1.2%	3	3.5%	1	3.8%	2	0.0%	0	0.0%	0	0.0%	0
Grangetown Local Centre, Cardiff, CF11 8NN	0.0%	0	0.0%	0	0.0%	0	0.0%	0	0.0%	0	0.0%	0
Home Bargains, Cardiff Bay Retail Park, Ferry Road, Cardiff, CF11 0JR	0.0%	0	0.0%	0	0.0%	0	0.0%	0	0.0%	0	0.0%	0
Home Bargains, Cowbridge Road East, Canton, Cardiff, CF11 9AH (Near Boots and Greggs)	0.0%	0	0.0%	0	0.0%	0	0.0%	0	0.0%	0	0.0%	0
Iceland, Cardiff Bay Retail Park, Ferry Road, Cardiff, CF11 0JR	0.0%	0	0.0%	0	0.0%	0	0.0%	0	0.0%	0	0.0%	0
IKEA, Ferry Road, Cardiff, CF11 0XR	12.1%	30	17.5%	6	1.1%	0	12.2%	16	14.7%	1	22.9%	5
Leckwith Village Centre, CF11 8AZ	0.0%	0	0.0%	0	0.0%	0	0.0%	0	0.0%	0	0.0%	0
Leekes, Cowbridge Road, Talbot Green, Pontyclun, CF72 8XU	9.8%	24	3.5%	1	9.0%	4	10.5%	14	15.1%	1	15.3%	3
Lidl, Cardiff Bay Retail Park, Ferry Road, Cardiff, CF11 0JR	0.0%	0	0.0%	0	0.0%	0	0.0%	0	0.0%	0	0.0%	0
Lidl, Leckwith Road, Cardiff, CF11 8AZ	0.0%	0	0.0%	0	0.0%	0	0.0%	0	0.0%	0	0.0%	0
Llantrisant Town Centre Lord & Butler, The Old Warehouse, Cardiff, CF11 8TT	0.4% 0.0%	1 0	0.8% 0.0%	0	0.0% 0.0%	0	0.0% 0.0%	0	5.8% 0.0%	1 0	0.7% 0.0%	0
Market, Portmanmoor Road, Cardiff, CF24 5HB	0.0%	0	0.0%	0	0.0%	0	0.0%	0	0.0%	0	0.0%	0
Marks and Spencer (M&S), Queen Street, St Davids Centre, Cardiff, CF10 2XG	0.0%	0	0.0%	0	0.0%	0	0.0%	0	0.0%	0	0.0%	0
Marks and Spencer (M&S), Talbot Green Shopping Park, Talbot Green, CF72 8RB	0.0%	0	0.0%	0	0.0%	0	0.0%	0	0.0%	0	0.0%	0
Midway Retail Park, Pontypridd, CF37 5BL	0.5%	1	0.0%	0	0.0%	0	1.0%	1	0.0%	0	0.0%	0
Morganstown Village Centre, CF15 8LE	0.0%	0	0.0%	0	0.0%	0	0.0%	0	0.0%	0	0.0%	0
Morrisons Superstore, Cardiff Bay, Cardiff, CF11 0JP	0.0%	0	0.0%	0	0.0%	0	0.0%	0	0.0%	0	0.0%	0
Ninian Park Local Centre, Cardiff, CF11 8ES	0.0%	0	0.0%	0	0.0%	0	0.0%	0	0.0%	0	0.0%	0
Peacocks, Albany Road, Cardiff, CF24 3LL	0.0%	0	0.0%	0	0.0%	0	0.0%	0	0.0%	0	0.0%	0
Pontcanna Local Centre, Cardiff, CF11 9ND	0.0%	0	0.0%	0	0.0%	0	0.0%	0	0.0%	0	0.0%	0
Radyr Local Centre, Cardiff Sainsbury's Superstore, Queen Street, Cardiff,	0.0% 0.0%	0	0.0% 0.0%	0	0.0% 0.0%	0	0.0% 0.0%	0	0.0% 0.0%	0	0.0% 0.0%	0
CF10 2BJ Savers, Albany Road, Cardiff, CF24 3LH	0.0%	0	0.0%	0	0.0%	0	0.0%	0	0.0%	0	0.0%	0
Screwfix, Main Avenue, Pontypridd, CF37 5UD	0.0%	0	0.0%	0	0.0%	0	0.0%	0	0.0%	0	0.0%	0
Screwfix, Penarth Road, Cardiff, CF11 8TU	0.0%	0	0.0%	0	0.0%	0	0.0%	0	0.0%	0	0.0%	0
Selco Builders Warehouse, Glynstell Close, Hadfield	0.0%	0	0.0%	0	0.0%	0	0.0%	0	0.0%	0	0.0%	0
Road, Cardiff, CF11 8EY Sheppards Pharmacy, Commercial Street, Beddau, Pontypridd, CF38	0.0%	0	0.0%	0	0.0%	0	0.0%	0	0.0%	0	0.0%	0
2DB Sheppards Pharmacy, Dyffryn Road, Rhydyfelin,	0.0%	0	0.0%	0	0.0%	0	0.0%	0	0.0%	0	0.0%	0

Vale of Glamorgan Household Survey for Nexus Planning

Pontypridd, CF37 5RW Talbot Green Shopping Park,	Total 0.5%	1	Zone 1		Zone 2		Zone 3		Zone 4		Zone 5		
Talbot Green Shopping Park,		1											
		1											
Talbot Green, Pontyclun, CF72 8LW	0.50/		0.0%	0	0.0%	0	1.0%	1	0.0%	0	0.0%	0	
Talbot Green Town Centre	0.5%	1	0.0%	0	0.0%	0	1.0%	1	0.0%	0	0.0%	0	
Tesco Extra, Gelli-Hirion Industrial Estate, Pontypridd, CF37 5SN	0.0%	0	0.0%	0	0.0%	0	0.0%	0	0.0%	0	0.0%	0	
Tesco Extra, Green Park, Talbot Green, Pontyclun, CF72 8RB	0.0%	0	0.0%	0	0.0%	0	0.0%	0	0.0%	0	0.0%	0	
The Pumping Station, Penarth Road, Cardiff, CF11 8TT	0.0%	0	0.0%	0	0.0%	0	0.0%	0	0.0%	0	0.0%	0	
Tongwynlais Pharmacy, Merthyr Road, Cardiff, CF15 7LF	0.0%	0	0.0%	0	0.0%	0	0.0%	0	0.0%	0	0.0%	0	
Toolstation, Sloper Road, Cardiff, CF11 8AB	0.0%	0	0.0%	0	0.0%	0	0.0%	0	0.0%	0	0.0%	0	
Treforest Village Centre, CF37 1SN	0.0%	0	0.0%	0	0.0%	0	0.0%	0	0.0%	0	0.0%	0	
Vale Retail Park, A473, Pontyclun, CF72 8PZ	0.6%	2	4.1%	2	0.0%	0	0.0%	0	0.0%	0	0.0%	0	
Well Pharmacy, Church Road, Tonteg, CF38 1EG	0.0%	0	0.0%	0	0.0%	0	0.0%	0	0.0%	0	0.0%	0	
Well Pharmacy, Station Road, Radyr, Cardiff, CF15 8AA	0.0%	0	0.0%	0	0.0%	0	0.0%	0	0.0%	0	0.0%	0	
Whitchurch Local Centre, Cardiff, CF14 1DA	0.0%	0	0.0%	0	0.0%	0	0.0%	0	0.0%	0	0.0%	0	
Woodland Walk, Heol Creigiau, Pontypridd, CF38 1BG	0.0%	0	0.0%	0	0.0%	0	0.0%	0	0.0%	0	0.0%	0	
Zone 4 Chase Living, A48,	0.1%	0	0.0%	0	0.0%	0	0.0%	0	0.0%	0	0.7%	0	
Cowbridge, CF71 7DT Co-Op Food, Boverton Road, Llantwit Major,	0.0%	0	0.0%	0	0.0%	0	0.0%	0	0.0%	0	0.0%	0	
CF61 1XA Co-Op Food, Gileston Road, St. Athan, Barry, CF62	0.0%	0	0.0%	0	0.0%	0	0.0%	0	0.0%	0	0.0%	0	
4PZ Cowbridge Town Centre	0.1%	0	0.0%	0	0.0%	0	0.0%	0	3.5%	0	0.0%	0	
Cross Farm Nursery, Cowbridge, CF71 7RN	0.0%	0	0.0%	0	0.0%	0	0.0%	0	0.0%	0	0.0%	0	
Llandow Trading Estate, Llandow, Cowbridge, CF71 7PB	0.3%	1	2.2%	1	0.0%	0	0.0%	0	0.0%	0	0.0%	0	
Llantwit Major Town Centre Londis, Rectory Road, St	1.0% 0.0%	2 0	0.0% 0.0%	0	1.9% 0.0%	1 0	1.0% 0.0%	1 0	4.2% 0.0%	0	0.0% 0.0%	0	
Athan, CF62 4PF St Athan Village Centre	0.0%	0	0.0%	0	0.0%	0	0.0%	0	0.0%	0	0.0%	0	
The Place for Homes Furniture Store, Sutton Road, Llandow, CF71	0.2%	0	0.8%	0	0.0%	0	0.0%	0	1.6%	0	0.0%	0	
7PA Waitrose, Birds Lane, Cowbridge, CF71 7AG	0.0%	0	0.0%	0	0.0%	0	0.0%	0	0.0%	0	0.0%	0	
Zone 5 Brynawel Fuchsia & Garden Centre, Sully Road, Dinas Powys, Penarth, CF64	0.0%	0	0.0%	0	0.0%	0	0.0%	0	0.0%	0	0.0%	0	
2TR Cogan Local Centre,	0.0%	0	0.0%	0	0.0%	0	0.0%	0	0.0%	0	0.0%	0	
Penarth, CF64 2LD Dinas Powys Town Centre,	0.0%	0	0.0%	0	0.0%	0	0.0%	0	0.0%	0	0.0%	0	
CF64 4AA Ivor Owen Pharmacy, Cornerswell Road,	0.0%	0	0.0%	0	0.0%	0	0.0%	0	0.0%	0	0.0%	0	
Penarth, CF64 2UW Penarth Town Centre	2.1%	5	2.2%	1	0.0%	0	1.0%	1	0.0%	0	13.9%	3	
Stanwell Road Local Centre, Penarth, CF64 3LQ	0.0%	0	0.0%	0	0.0%	0	0.0%	0	0.0%	0	0.0%	0	
Sully Village Centre, CF64	0.0%	0	0.0%	0	0.0%	0	0.0%	0	0.0%	0	0.0%	0	

SSL Tesso Sugerstore, Terra Te	Weighted:					for	Ne	xus P	lar	ning			
Tesos Osperstore, Terra Norwa Way, Pendal, CF64 Ospersore, Terra Norwa Way, Pendal, CF64 Ospersore, Town Centre, Color, S. Aldr. Ratchelor Road, Carefulf, CF14 Alga Matchelor		Total		Zone 1		Zone 2		Zone 3		Zone 4		Zone 5	
Nova Way, Penarth, CF64 S1A	5SL												
Abergaenmy Town Centre, 0.0% 0	Nova Way, Penarth, CF64 1SA	0.0%	0	0.0%	0	0.0%	0	0.0%	0	0.0%	0	0.0%	0
Aldi, Batchelor Road, Gabalfa, Cardiff, CF14 3AX Aldi, Cardiff, CF14 4QF Aldi, Cardiff, CF14 4QF Aldi, Darnisplon Drive, Dontprennau, Cardiff, CF14 4QF Aldi, Darnisplon Drive, Pontprennau, Cardiff, CF14 4QF Aldi, Darnisplon Drive, Dontprennau, Cardiff, CF14 4QF Aldi, Darnisplon Drive, Dontprennau, Cardiff, CF14 Aldi, Darnisplon Drive, Dontprennau, Cardiff, CF13 Aldi, Darnisplon Drive, Dontprennau, Cardiff, CF23 Aldi, Tressder Way, Cardiff, CP3 Aldi, Tressder Way, Cardiff, CP3 Aldi, Tressder Way, Cardiff, CP3 Algos, Colchester Avenue, Do% 0 0,0% 0 0,	Abergavenny Town Centre,	0.0%	0	0.0%	0	0.0%	0	0.0%	0	0.0%	0	0.0%	0
Aldi, Carephilly Road, Cardiff, CF14 4QF Aldi, Darfington Drive, Dony, and Cardiff, CF2 3SQ Aldi, Trasceff Way, Cardiff, CF2 3SQ Algi, Trasceff Way, Cardiff, CF3 5NU Argos, Colchester Avenue, Pen-y-lan, Cardiff, CF2 3SQ Algi, Trasceff Way, Cardiff, CF3 4DA Asda, Poly Industrial Estate, Done, Cardiff, CF3 5DA Asda, Poly Industrial Estate, Done, Cardiff, CF3 5DA Asda, Poly Industrial Estate, Done, Cardiff, CF3 5DA Asda, Poly Industrial Estate, Done, Colons, Colons, Cardiff, CF3 4DA Asda, Poly Industrial Estate, Done, Colons, Colons, Colons, Colons, Colons, Cardiff, CF4 4DA BRAM, Ashborna Way, Llamishen, Cardiff, CF14 ABT BRAM, Ashborna Way, Llamishen, Cardiff, CF14 ABT BRAM, Ashborna Way, Llamishen, Cardiff, CF14 ABT BRAM, Ashborna Cardiff, CF14	Aldi, Batchelor Road, Gabalfa, Cardiff, CF14	0.0%	0	0.0%	0	0.0%	0	0.0%	0	0.0%	0	0.0%	0
Aldi, Dartington Drive, Poorprenant, Cardiff, CF23 SSQ Alddi, Tresder Avenue, Pontypenand, CF3 SIV Argos, Colchester Avenue, O.0% 0 0.0	Aldi, Caerphilly Road,	0.0%	0	0.0%	0	0.0%	0	0.0%	0	0.0%	0	0.0%	0
Aldi, Treseder Way, Cardiff, CP3 May, Cardiff, CP4 May, Cardiff, C	Aldi, Dartington Drive, Pontprennau, Cardiff,	0.0%	0	0.0%	0	0.0%	0	0.0%	0	0.0%	0	0.0%	0
Argos, Colchester Avenue, Pen-y-lan, Cardiff, CF23 SYN Argos, Ynysangharad Road, Pontypriad, CF37 4DA Asda, Castle Street, Maesteg, CF34 DA Asda, Debring Road, O.0% O 0.0% O	Aldi, Treseder Way, Cardiff,	0.0%	0	0.0%	0	0.0%	0	0.0%	0	0.0%	0	0.0%	0
Argos Xnysangharad Road, Pontypridd, CF37 4DA 0.6% 2 4.1% 2 0.0% 0	Argos, Colchester Avenue, Pen-y-lan, Cardiff, CF23	0.0%	0	0.0%	0	0.0%	0	0.0%	0	0.0%	0	0.0%	0
Asda, Castle Street, Maesteg, C734 9LN Asda, Castle Street, Maesteg, C734 9LN Asda, Dering Road, Pontprennau, Cardiff, C734 9LN Asda, Pontprennau, Cardiff, C714 5EB B&M, Ashbourn Way, Llanishen, Cardiff, C714 5EB B&M, Ashbourn Way, Llanishen, Cardiff, C714 5EB B&M, Castle Mark, Cardiff, C714 3AT B&M, Castle Mark, C714 3AT B&M, Castle Mark, C714 3AT B&M, C714 3AT	Argos, Ynysangharad Road,	0.6%	2	4.1%	2	0.0%	0	0.0%	0	0.0%	0	0.0%	0
Asda, Dering Road, Pontprennau, Cardiff, CF23 8NL Asda, Pontygwindy Road, Caerphilly, CF83 3SX Asda, Pyle Industrial Estate, Pyle, Bridgend, CF33 6BU Asda, Riverside Retail Park, Aberdare, CF44 0AH B&M, Ashboum Way, Llanishen, Cardiff, CF14 5EB B&M, Ashboum Way, Llanishen, Cardiff, CF14 5EB B&M, Ashboum Way, Llanishen, Cardiff, CF14 5EB B&M, Mashboum Way, Llanishen, Cardiff, CF14 5EB B&M, Wastern Avenue Retail Park, Cardiff, CF14 5AT B&Q, Cowbridge Road West, Culverhouse Cross, Cardiff, CF5 5TG B&Q, Dering Road, Pontprennau, Cardiff, CF23 8NL B&Q, Glallagher Retail Park, Caephilly, CF83 3NL B&Q, Grangharad Road, Pontypriad, CF37 4DA Barnstaple Town Centre, EAS1 1 HG Bath City Centre, BA1 1 UG Bath City	Asda, Castle Street, Maesteg,	0.0%	0	0.0%	0	0.0%	0	0.0%	0	0.0%	0	0.0%	0
Asda, Pontygwindy Road, Caerphilly, CF83 3SX Asda, Pyle Industrial Estate, Pyle, Bridgend, CF33 6BU Asda, Pyle Industrial Estate, Pyle, Bridgend, CF33 6BU Asda, Ryteside Retail Park, Aberdare, CF44 0AH Asda, Riverside Retail Park, Aberdare, CF44 0AH B&M, Ashbourn Way, Lianishen, Cardiff, CF14 5EB B&M, Ashbourn Way, Lianishen, Cardiff, CF14 5EB B&M, Mon Street, O.0% 0 0.0	Asda, Dering Road, Pontprennau, Cardiff,	0.0%	0	0.0%	0	0.0%	0	0.0%	0	0.0%	0	0.0%	0
Asda, Pyle Industrial Estate, Pyle, Bridgend, CF33 6BU Asda, Riverside Retail Park, Aberdare, CF44 0AH B&M, Ashbourn Way, Llanishen, Cardiff, CF14 SEB B&M, John Street, O.0%	Asda, Pontygwindy Road,	0.0%	0	0.0%	0	0.0%	0	0.0%	0	0.0%	0	0.0%	0
Asda, Riverside Retail Park, Aberdare, CF44 0AH B&M, Ashbourn Way, 0.0% 0 0.0%	Asda, Pyle Industrial Estate,	0.0%	0	0.0%	0	0.0%	0	0.0%	0	0.0%	0	0.0%	0
B&M, Ashbourn Way, Llanishen, Cardiff, CF14 5EB 0.0% 0 0.0%	Asda, Riverside Retail Park,	0.0%	0	0.0%	0	0.0%	0	0.0%	0	0.0%	0	0.0%	0
B&M, John Street, Portheawl, CF36 3BA 0.0% 0	B&M, Ashbourn Way, Llanishen, Cardiff, CF14	0.0%	0	0.0%	0	0.0%	0	0.0%	0	0.0%	0	0.0%	0
B&M, Western Avenue 0.0% 0 0.0%	B&M, John Street,	0.0%	0	0.0%	0	0.0%	0	0.0%	0	0.0%	0	0.0%	0
B&Q, Cowbridge Road West, Culverhouse Cross, Cardiff, CF5 5TG B&Q, Dering Road, Pontprennau, Cardiff, CF23 8NL B&Q, Gallagher Retail Park, CF23 8NL B&Q, Gallagher Retail Park, CF3 8NL B&Q, Gallagher Retail Park, CF3 8NL B&Q, Sallagher Retail Park, CF3 8NL B&Q, Gallagher Retail Park, CAPTIFICATION OF COLORS OF C	B&M, Western Avenue Retail Park, Cardiff, CF14	0.0%	0	0.0%	0	0.0%	0	0.0%	0	0.0%	0	0.0%	0
B&Q, Dering Road, Pontprennau, Cardiff, CF23 8NL 0.0% 0 0.0%	B&Q, Cowbridge Road West, Culverhouse Cross,	0.6%	2	4.3%	2	0.0%	0	0.0%	0	0.0%	0	0.0%	0
B&Q, Gallagher Retail Park, Caerphilly, CF83 3NL 0.0% 0 0.0%	B&Q, Dering Road, Pontprennau, Cardiff,	0.0%	0	0.0%	0	0.0%	0	0.0%	0	0.0%	0	0.0%	0
B&Q, Ynysangharad Road, Pontypridd, CF37 4DA Barnstaple Town Centre, 0.0% 0 0.	B&Q, Gallagher Retail Park,	0.0%	0	0.0%	0	0.0%	0	0.0%	0	0.0%	0	0.0%	0
Barnstaple Town Centre,	B&Q, Ynysangharad Road,	0.0%	0	0.0%	0	0.0%	0	0.0%	0	0.0%	0	0.0%	0
Boots, Heath Park Way, Cardiff, CF14 4XW Bristol City Centre, BS1	Barnstaple Town Centre,	0.0%	0	0.0%	0	0.0%	0	0.0%	0	0.0%	0	0.0%	0
Bristol City Centre, BS1													
British Heart Foundation 1.0% 2 0.0% 0 5.8% 2 0.0% 0 0.0% 0 0.0% 0 0.0% 0 Furniture & Electrical, Wimborne Road, Bournemouth, BH9 2EY Brown Lennox Retail Park, 0.0% 0 0.0	Cardiff, CF14 4XW Bristol City Centre, BS1	0.0%	0	0.0%	0	0.0%	0	0.0%	0	0.0%	0	0.0%	0
Wimborne Road, Bournemouth, BH9 2EY Brown Lennox Retail Park, 0.0% 0 0.0	British Heart Foundation	1.0%	2	0.0%	0	5.8%	2	0.0%	0	0.0%	0	0.0%	0
Brown Lennox Retail Park, 0.0% 0 0.0%													
Caerphilly Town Centre 0.5% 1 0.0% 0 0.0% 0 1.0% 1 0.0% 0 0.0% 0 Canton Local Centre, 0.0% 0	Brown Lennox Retail Park, Ynysangharad Road,	0.0%	0	0.0%	0	0.0%	0	0.0%	0	0.0%	0	0.0%	0
Cardiff, CF5 1QY Cardiff Garden Centre, 0.0% 0 0.0	Caerphilly Town Centre												
Newport Road, St.	Cardiff, CF5 1QY												
2WJ	Newport Road, St. Mellons, Cardiff, CF3	0.070	J	0.070	J	0.070	J	5.070	J	0.070	J	0.070	Ť
Cardiff Gate Retail Park, 3.3% 8 2.9% 1 0.0% 0 5.2% 7 0.0% 0 0.0% 0 Dering Road,	Cardiff Gate Retail Park,	3.3%	8	2.9%	1	0.0%	0	5.2%	7	0.0%	0	0.0%	0

Weighted:					for	Ne	exus P	'lar	ınıng			February 2023
	Total		Zone 1		Zone 2		Zone 3		Zone 4		Zone 5	
Pontprennau, Cardiff,												
CF23 8NL Cardiff Lifestyle Shopping Park, Llanishen, Cardiff,	2.7%	7	0.0%	0	0.0%	0	5.0%	7	0.0%	0	0.0%	0
CF14 5DY Carpet Castle, Nantgarw Road, Caerphilly, CF83	1.8%	4	4.1%	2	3.8%	2	1.0%	1	0.0%	0	0.0%	0
1BW Central London / West End, WC2E 9JT	0.0%	0	0.0%	0	0.0%	0	0.0%	0	0.0%	0	0.0%	0
Cirencester Town Centre, GL7 1QA	0.0%	0	0.0%	0	0.0%	0	0.0%	0	0.0%	0	0.0%	0
Cribbs Causeway, Kessels Road, Patchway, Bristol, BS34 5DG	0.9%	2	0.0%	0	0.0%	0	1.7%	2	0.0%	0	0.0%	0
Currys, Newport Road, Cardiff, CF23 9AD	0.0%	0	0.0%	0	0.0%	0	0.0%	0	0.0%	0	0.0%	0
Cwmbran Town Centre, NP44 1PL	0.0%	0	0.0%	0	0.0%	0	0.0%	0	0.0%	0	0.0%	0
Cyfarthfa Retail Park, Merthyr Tydfil, CF48 1HY	0.0%	0	0.0%	0	0.0%	0	0.0%	0	0.0%	0	0.0%	0
District Shopping Centre, Excalibur Drive, Llanishen, Cardiff, CF14	0.0%	0	0.0%	0	0.0%	0	0.0%	0	0.0%	0	0.0%	0
9BB Dobbies Garden Centre, Siemens Way, Bon-y-maen, Swansea, SA7 9FT	0.0%	0	0.0%	0	0.0%	0	0.0%	0	0.0%	0	0.0%	0
Dragon Retail Park, Newport Road, Cardiff, CF23 9AD	0.0%	0	0.0%	0	0.0%	0	0.0%	0	0.0%	0	0.0%	0
Dunelm, Spytty Road, Newport, NP19 4QT	0.3%	1	0.0%	0	0.0%	0	0.0%	0	0.0%	0	3.8%	1
Ely Local Centre, Cardiff, CF5 4LL	0.0%	0	0.0%	0	0.0%	0	0.0%	0	0.0%	0	0.0%	0
Farmfoods, Cymmer Road, Porth, CF39 9BL	0.0%	0	0.0%	0	0.0%	0	0.0%	0	0.0%	0	0.0%	0
Farmfoods, Pentwyn Road, Cardiff, CF23 7XH	0.0%	0	0.0%	0	0.0%	0	0.0%	0	0.0%	0	0.0%	0
Farmfoods, Treseder Way, Ely, Cardiff, CF5 5NU	0.0%	0	0.0%	0	0.0%	0	0.0%	0	0.0%	0	0.0%	0
Fforestfach Retail Park, Pontardulais Road, Cadle, Fforest-fach, Swansea, SA5 4BA	0.0%	0	0.0%	0	0.0%	0	0.0%	0	0.0%	0	0.0%	0
Gallagher Retail Park, Parc Pontypandy, Caerphilly, CF83 3GX	4.3%	11	0.0%	0	0.0%	0	7.9%	11	0.0%	0	0.0%	0
Go Outdoors, Newport Road, Cardiff, CF23 9AE	0.0%	0	0.0%	0	0.0%	0	0.0%	0	0.0%	0	0.0%	0
Heathrow Airport, Longford, London, TW6 1AH	0.0%	0	0.0%	0	0.0%	0	0.0%	0	0.0%	0	0.0%	0
Home Bargains, Cowbridge Road West, Cardiff, CF5 5TD (Near Fitspace Gym abnd Domino's Pizza)	0.0%	0	0.0%	0	0.0%	0	0.0%	0	0.0%	0	0.0%	0
Home Bargains, Pontygwindy Road, Caerphilly, CF83 3HF	0.0%	0	0.0%	0	0.0%	0	0.0%	0	0.0%	0	0.0%	0
Iceland, Cowbridge Road East, Canon, Cardiff, CF5 1GW	0.0%	0	0.0%	0	0.0%	0	0.0%	0	0.0%	0	0.0%	0
In Stitches, New Road, Porthcawl, CF36 5DL	0.0%	0	0.0%	0	0.0%	0	0.0%	0	0.0%	0	0.0%	0
Kenfig Hill Village Centre, CF33 6DL	0.0%	0	0.0%	0	0.0%	0	0.0%	0	0.0%	0	0.0%	0
Kingston upon Thames Town Centre, KT1 1QY	0.0%	0	0.0%	0	0.0%	0	0.0%	0	0.0%	0	0.0%	0
Lidl, Colchester Avenue, Cardiff, CF23 9AN	0.0%	0	0.0%	0	0.0%	0	0.0%	0	0.0%	0	0.0%	0
Lidl, Cowbridge Road West, Cardiff, CF5 5TD	0.0%	0	0.0%	0	0.0%	0	0.0%	0	0.0%	0	0.0%	0
Lidl, Station Road, Cardiff,	0.0%	0	0.0%	0	0.0%	0	0.0%	0	0.0%	0	0.0%	0

Weighted:					for	Ne	exus P	lar	ning			February 2023
	Total		Zone 1		Zone 2		Zone 3		Zone 4		Zone 5	
CF14 2FB												
Llandaff North Local Centre, Cardiff, CF14 2LU	0.0%	0	0.0%	0	0.0%	0	0.0%	0	0.0%	0	0.0%	0
Lloyds Pharmacy, Pisgah Street, Kenfig Hill, CF33 6BY	0.0%	0	0.0%	0	0.0%	0	0.0%	0	0.0%	0	0.0%	0
Lloys Pharmacy, Ton-Y-Felin Road,	0.0%	0	0.0%	0	0.0%	0	0.0%	0	0.0%	0	0.0%	0
Caerphilly, CF83 1PA Lowestoft Town Centre, NR32 1JB	0.0%	0	0.0%	0	0.0%	0	0.0%	0	0.0%	0	0.0%	0
Marks and Spencer (M&S), Avenue Retail Park, Rhymney River Bridge	0.0%	0	0.0%	0	0.0%	0	0.0%	0	0.0%	0	0.0%	0
Road, Cardiff, CF23 9AF Merthyr Tydfil Town Centre,	0.0%	0	0.0%	0	0.0%	0	0.0%	0	0.0%	0	0.0%	0
CF47 8AP Mind, Cowbridge Road East, Cardiff, CF5 1HD	0.0%	0	0.0%	0	0.0%	0	0.0%	0	0.0%	0	0.0%	0
Morrisons Superstore, Castle Court, Caerphilly, CF83 1XP	0.0%	0	0.0%	0	0.0%	0	0.0%	0	0.0%	0	0.0%	0
Morrisons Superstore, Newport Road, Pen-y-lan, Cardiff, CF23 9UF	0.0%	0	0.0%	0	0.0%	0	0.0%	0	0.0%	0	0.0%	0
Morrisons Superstore, Ty-Glas Road, Llanishen, Cardiff, CF14 5EP	0.0%	0	0.0%	0	0.0%	0	0.0%	0	0.0%	0	0.0%	0
Neath Town Centre	0.0%	0	0.0%	0	0.0%	0	0.0%	0	0.0%	0	0.0%	0
Nottage Village Centre	0.0%	0	0.0%	0	0.0%	0	0.0%	0	0.0%	0	0.0%	0
Oxford City Centre, OX1 3JE	0.0%	0	0.0%	0	0.0%	0	0.0%	0	0.0%	0	0.0%	0
Pembroke Dock Town Centre	0.0%	0	0.0%	0	0.0%	0	0.0%	0	0.0%	0	0.0%	0
Pontardawe Town Centre, SA8 4EB Pontycymmer Village	0.6%	2	4.1% 0.0%	2	0.0%	0	0.0%	0	0.0%	0	0.0%	0
Centre, CF32 8NW Pontypridd Town Centre	0.0%	0	0.0%	0	0.0%	0	0.0%	0	0.9%	0	0.0%	0
Port Talbot Town Centre	0.0%	0	0.0%	0	0.0%	0	0.0%	0	0.0%	0	0.0%	0
Porth Town Centre, CF39 9PU	0.7%	2	0.0%	0	3.8%	2	0.0%	0	0.0%	0	0.0%	0
Porthcawl Town Centre Portsmouth City Centre, PO1	0.0% 0.0%	0	0.0% 0.0%	0	0.0% 0.0%	0	0.0% 0.0%	0	0.0% 0.0%	0	0.0% 0.0%	0 0
4RL	0.070	Ü	0.070		0.070		0.070	Ü	0.070		0.070	· ·
Pyle Garden Centre, Heol Mostyn, Pyle, Bridgend, CF33 6BJ	0.0%	0	0.0%	0	0.0%	0	0.0%	0	0.0%	0	0.0%	0
Raglan Garden Centre, Abergavenny Road, Raglan, Usk, NP15 2BH	0.0%	0	0.0%	0	0.0%	0	0.0%	0	0.0%	0	0.0%	0
Ross on Wye Town Centre	0.0%	0	0.0%	0	0.0%	0	0.0%	0	0.0%	0	0.0%	0
Sainsbury's Superstore, Brown Lennox Retail Park, Pontypridd, CF37	0.0%	0	0.0%	0	0.0%	0	0.0%	0	0.0%	0	0.0%	0
4DA Sainsbury's Superstore, Colchester Avenue,	0.0%	0	0.0%	0	0.0%	0	0.0%	0	0.0%	0	0.0%	0
Penylan, Cardiff, CF23 9XN	0.004		0.004		0.004		0.004		0.004		0.004	
Sainsbury's Superstore, District Shopping Centre, Excalibur Drive, Thornhill, Llanishen, Cardiff, CF14 9BB	0.0%	0	0.0%	0	0.0%	0	0.0%	0	0.0%	0	0.0%	0
Seager Retail Park, Newport Road, Cardiff, CF23 9AA	1.0%	3	0.0%	0	0.0%	0	1.7%	2	3.3%	0	0.0%	0
SofaSofa, Viaduct Works, Crumlin, Newport, NP11 3PL	0.1%	0	0.0%	0	0.0%	0	0.0%	0	1.6%	0	0.0%	0
Sunnyside Nursery, Chepstow Road,	0.0%	0	0.0%	0	0.0%	0	0.0%	0	0.0%	0	0.0%	0
Langstone, NP18 2JN Swansea City Centre	0.0%	0	0.0%	0	0.0%	0	0.0%	0	0.0%	0	0.0%	0

										,			=	
	Total	l	Zone	1	Zone	2	Zone	3	Zone	4	Zone	5		
Swansea Enterprise Park, Llansamlet, Swansea, SA7	0.0%	0	0.0%	0	0.0%	0	0.0%	0	0.0%	0	0.0%	0		
9RG Tesco Extra, Excelsior Road,	0.0%	0	0.0%	0	0.0%	0	0.0%	0	0.0%	0	0.0%	0		
Cardiff, CF14 3AT Tesco Superstore, Crickhowell Road, St. Mellons, Cardiff, CF3 0EF	0.0%	0	0.0%	0	0.0%	0	0.0%	0	0.0%	0	0.0%	0		
Tesco Superstore, Crossways Retail Park, Parc Pontypandy, Caerphilly, CF83 3NL	0.0%	0	0.0%	0	0.0%	0	0.0%	0	0.0%	0	0.0%	0		
Tesco Superstore, Depot Road, Aberdare, CF44 8DL	0.0%	0	0.0%	0	0.0%	0	0.0%	0	0.0%	0	0.0%	0		
The Avenue Retail Park, Newport Road, Cardiff, CF23 9AE	0.0%	0	0.0%	0	0.0%	0	0.0%	0	0.0%	0	0.0%	0		
Trago Mills, Swansea Road, Merthyr Tydfil, CF48 1HT	2.7%	7	0.0%	0	0.0%	0	5.0%	7	0.0%	0	0.0%	0		
Tredz Bikes, Enterprise Park, Castell Close, Llansamlet, Swansea, SA7 9FH	0.0%	0	0.0%	0	0.0%	0	0.0%	0	0.0%	0	0.0%	0		
Waitrose, Croescadarn Close, Pontprennau, Cardiff, CF23 8AN	0.0%	0	0.0%	0	0.0%	0	0.0%	0	0.0%	0	0.0%	0		
Wickes, Dragon Retail Park, Newport Road, Cardiff, CF23 9AD	0.0%	0	0.0%	0	0.0%	0	0.0%	0	0.0%	0	0.0%	0		
Wilko, Colchester Avenue, Pen-y-lan, Cardiff, CF23 9AN	0.0%	0	0.0%	0	0.0%	0	0.0%	0	0.0%	0	0.0%	0		
Others														
Other	0.0%	0	0.0%	0	0.0%	0	0.0%	0	0.0%	0	0.0%	0		
Abroad	0.0%	0	0.0%	0	0.0%	0	0.0%	0	0.0%	0	0.0%	0		
Internet / delivery (Don't do this type of shopping)	0.0% 0.0%	0	0.0% 0.0%	0	0.0% 0.0%	0	0.0% 0.0%	0	0.0% 0.0%	0	0.0% 0.0%	0		
(Don't know / can't remember)	0.0%	0	0.0%	0	0.0%	0	0.0%	0	0.0%	0	0.0%	0		
Weighted base:		246		37		43		134		9		23		
Sample:		225		51		39		45		37		53		
Q18 Which of the follow	ing form	s of s	hopping	j do y	ou carr	y out?	? [MR]							
Internet	77.5%		72.5%	44			78.5%	218	80.0%	19	89.1%	32		
Portable internet shopping (through mobile phone)	39.0%		55.4%	34			36.3%	101	43.0%	10	25.8%	9		
TV Shopping (None of these)	3.8% 15.2%	19 76	2.2% 8.1%	1 5	2.5% 21.2%	3 22	4.8% 15.7%	13 44	1.5% 12.8%	0	4.2% 8.4%	2 3		
Weighted base: Sample:		502 502		61 97		104 103		278 100		23 101		35 101		

Zone 2 Zone 3 **Total** Zone 1 Zone 4 Zone 5 Q19 Which goods or services do you currently purchase via Internet or TV shopping? [MR] Not asked to those who said 'None of these' at Q18 0.5% Antiques / ornaments / 0.0% 0.0% 0.0% 4.7% 3.3% 1 collectables / paintings / frames 0.9% Baby items 4 0.0% 0 3.0% 2 0.0% 0 6.9% 0.0% 0 Banking / finance / insurance 8.8% 38 8.8% 5 6.1% 5 8.9% 19.3% 8.8% 3 / utilities 1.3% 5 0.0% 0 0.0% 0 1.0% 2 10.8% 2 2.8% Batteries 1 55 Books 25.0% 106 38.3% 22 21.1% 17 23.4% 31.1% 6 19.6% CDs, DVDs, Vinyl (physical 20.0% 85 25.3% 17.7% 14 18.2% 43 19.5% 4 29.7% 10 products) Cleaning products 2.7% 11 3.3% 0.6% 0 3.0% 7.3% 1.9% 60.7% Clothes / shoes 59.0% 251 34 54.8% 45 143 47.2% 61.0% 66.9% 15 Computer / printer 3.8% 16 3.3% 2 3.0% 2 4.1% 10 9.2% 0.9% 0 2 accessories 2 Console / PC games 0.8% 3 2.8% 0.0% 0 0.0% 0 4.6% 2.8% Covid related items (e.g. 0.1% 0 0.0% 0 0.0% 0 0.0% 0 2.3% 0 0.0% 0 masks, gloves, sanitiser gel / spray, etc.) Craft / hobby items 4.3% 18 3.7% 2.2% 2 4.0% 12.3% 3 8.3% 3 (including stationary and cards) 10 9.2% 3 DIY / hardware goods / tools 10.4% 44 18.3% 3.6% 3 10.5% 25 15.4% Domestic electrical 27.9% 9 18.4% 27.6% 16 15.2% 16.0% 19.2% appliances (white goods) Downloadable / streaming 50 11.7% 8.3% 5 7.2% 12.8% 30 20.0% 4 15.7% 5 6 content (e.g. music / movies / tv / games / apps) Food / groceries / alcohol / 10.2% 10.7% 7.5% 2 43 11.0% 9.4% 22 19.4% 6 coffee pods (not takeaways) Furniture / soft furnishings / 6.7% 29 20.2% 11 4.6% 3.9% 7.8% 2 7.8% 3 floor coverings Garden items / flowers / 4.4% 19 5.1% 3 5.0% 4 1.1% 3 15.7% 3 17.9% 6 plants Gifts 14.5% 9.7% 5.0% 14.8% 35 39.3% 29.6% 10 62 5 8 Health / beauty / chemist 11.4% 49 11.0% 6 6.8% 6 12.9% 30 24.2% 5 5.5% 2 goods Holiday and / or Travel / 7.7% 3.7% 2 1.0% 10.3% 24 11.3% 2 10.8% 4 33 Event Tickets Jewellery / watches 4.2% 18 3.3% 2 6.6% 3.5% 8 8.4% 2 2 3% 4 9.2% 2 2 Mobile phone / tablet / pad 5.5% 23 6.5% 0.0% 0 6.9% 16 5.0% accessories 1.6% Musical instruments / 0.7% 3 0.0% 0 0.0% 0 7.3% 0.0% 0 1 1 accessories 9.0% 11.9% 10.9% 5.4% 2 Pet food / products 38 7.8% 8.6% 20 0 Photographs 0.5% 2. 0.0% 0 0.0% 0 0 0.0% 2 2.8% 2.4% Small electrical items (e.g. 25.2% 16.2% 69 26.2% 15 4.0% 3 16.1% 38 5 24.0% 8 kettles / toasters / hairdryers etc.) 14.3% 10 20.3% 17.6% Small household goods 61 18.6% 11.3% 13.4% 31 6 Sports goods (includes 10.5% 45 10.5% 4.8% 4 11.8% 28 11.4% 15.0% 5 fishing & cycling items) 5.7% 2.7% 2 4.0% 6.0% 6.9% 11.7% Takeaway food 24 3 14 1 7.9% 33 3 9.7% Toys 4.7% 7.7% 6 23 3.5% 1 3.3% 1 TVs, Hi-Fi's, computers 7.6% 32 17.2% 10 0.0% 0 6.4% 15 14.2% 3 13.9% 5 Vehicle parts 1.0% 0.9% 1 3.0% 2 0.0% 0 6.2% 0.5% 0 0 0.1% 0.0% 0 0.0% 0 0.0% 0 0.0% Vehicles 2.4% 0 0 Wood / Coal / Gas bottles 0.0% 0 0.0% 0 0.0% 0 0.0% 0 0.0% 0 0.0% 0 (e.g. home fuel items) Other 0.0% 0 0.0% 0 0.0% 0 0.0% 0 0.0% 0 0.0% 0 Solar Panels 0.0% 0 0.0% 0 0.0% 0.0% 0 0.0% 0.0% 0 0 0 (Don't know) 5.8% 25 3.7% 2 9.4% 8 5.9% 14 1.2% 2.6% (Nothing / Nothing else) 4 2 0.9% 3.2% 0.6% 0 0.5% 1 0.4% 0 0.5% 0 Weighted base: 425 56 82 235 20 32 75 75 Sample: 393 82 74 87

Page 109 February 2023

Total Zone 1 Zone 2 Zone 3 Zone 4 Zone 5

Q20 Excluding what you've already mentioned - Which other goods or services are you likely to purchase in the future via Internet or TV shopping? [MR]

Antiques / ornaments / collectables / paintings / frames Baby items Banking / finance / insurance / utilities Batteries Books CDs, DVDs, Vinyl (physical products) Cleaning products	0.2% 0.0% 0.0% 1.2%	0	0.0%	0	0.0%	0	0.0%	0	0.0%	0	2.7%	1
Banking / finance / insurance / utilities Batteries Books CDs, DVDs, Vinyl (physical products) Cleaning products	0.0%											
/ utilities Batteries Books CDs, DVDs, Vinyl (physical products) Cleaning products		_	0.0%	0	0.0%	0	0.0%	0	0.0%	0	0.0%	0
Books CDs, DVDs, Vinyl (physical products) Cleaning products	1.2%	0	0.0%	0	0.0%	0	0.0%	0	0.0%	0	0.0%	0
CDs, DVDs, Vinyl (physical products) Cleaning products		5	0.0%	0	3.4%	2	1.0%	2	0.0%	0	0.0%	0
products) Cleaning products	1.6%	6	0.0%	0	0.0%	0	2.0%	4	5.5%	1	2.7%	1
	0.5%	2	0.0%	0	0.0%	0	0.0%	0	4.7%	1	2.7%	1
C1 /1 / 1	0.0%	0	0.0%	0	0.0%	0	0.0%	0	0.0%	0	0.0%	0
Clothes / shoes	7.1%	28	0.0%	0	5.6%	4	9.8%	22	3.7%	1	6.6%	2
Computer / printer accessories	0.4%	2	0.0%	0	0.0%	0	0.0%	0	0.0%	0	5.5%	2
Console / PC games	0.4%	2	0.0%	0	0.0%	0	0.0%	0	0.0%	0	5.5%	2
Covid related items (e.g. masks, gloves, sanitiser gel / spray, etc.)	0.0%	0	0.0%	0	0.0%	0	0.0%	0	0.0%	0	0.0%	0
Craft / hobby items	0.6%	3	0.0%	0	0.0%	0	0.6%	1	2.3%	0	2.7%	1
(including stationary and cards)	0.070		0.070		0.070	Ü	0.070	-	2.570	Ü	21,7,0	•
DIY / hardware goods / tools	4.8%	19	3.8%	2	0.0%	0	6.1%	14	5.4%	1	8.4%	3
Domestic electrical appliances (white goods)	5.1%	20	0.0%	0	1.1%	1	6.7%	15	10.9%	2	8.4%	3
Downloadable / streaming content (e.g. music / movies / tv / games / apps)	0.4%	2	0.0%	0	0.0%	0	0.0%	0	0.0%	0	5.4%	2
Food / groceries / alcohol / coffee pods (not takeaways)	9.5%	38	9.1%	5	5.7%	4	11.5%	25	4.7%	1	8.3%	3
Furniture / soft furnishings / floor coverings	1.4%	6	2.8%	2	0.0%	0	0.0%	0	7.9%	2	8.4%	3
Garden items / flowers / plants	6.3%	25	1.9%	1	0.0%	0	8.9%	20	9.4%	2	8.4%	3
Gifts	4.3%	17	7.5%	4	0.0%	0	4.1%	9	10.6%	2	6.3%	2
Health / beauty / chemist goods	4.9%	20	5.7%	3	0.0%	0	6.1%	14	7.1%	1	5.7%	2
Holiday and / or Travel / Event Tickets	11.0%	44	19.9%	11	9.1%	7	10.0%	22	6.1%	1	10.8%	3
Jewellery / watches	0.7%	3	2.9%	2	0.0%	0	0.0%	0	2.3%	0	2.8%	1
Mobile phone / tablet / pad accessories	0.6%	3	2.9%	2	0.0%	0	0.0%	0	4.6%	1	0.0%	0
Musical instruments / accessories	0.0%	0	0.0%	0	0.0%	0	0.0%	0	0.0%	0	0.0%	0
Pet food / products	0.5%	2	0.0%	0	0.0%	0	0.6%	1	4.3%	1	0.0%	0
Photographs	0.0%	0	0.0%	0	0.0%	0	0.0%	0	0.0%	0	0.0%	0
Small electrical items (e.g. kettles / toasters / hairdryers etc.)	8.6%	35	0.9%	1	1.7%	1	13.3%	29	4.7%	1	8.3%	3
Small household goods	6.2%	25	3.7%	2	0.0%	0	9.2%	20	4.8%	1	5.5%	2
Sports goods (includes fishing & cycling items)	3.4%	14	5.7%	3	0.0%	0	3.2%	7	4.7%	1	8.3%	3
Takeaway food	0.6%	3	2.9%	2	0.0%	0	0.0%	0	4.6%	1	0.0%	0
Toys	0.9%	4	0.0%	0	0.0%	0	1.6%	4	0.4%	0	0.0%	0
TVs, Hi-Fi's, computers	2.3%	9	0.0%	0	0.0%	0	3.2%	7	2.4%	0	5.7%	2
Vehicle parts	0.0%	0	0.0%	0	0.0%	0	0.0%	0	0.0%	0	0.0%	0
Vehicles	0.5%	2	2.9%	2	0.0%	0	0.0%	0	2.3%	0	0.0%	0
Wood / Coal / Gas bottles (e.g. home fuel items)	0.0%	0	0.0%	0	0.0%	0	0.0%	0	0.0%	0	0.0%	0
Other	0.0%	0	0.0%	0	0.0%	0	0.0%	0	0.0%	0	0.0%	0
Solar Panels	0.1%	0	0.0%	0	0.0%	0	0.0%	0	1.5%	0	0.0%	0
(Don't know)	12.7%	51	10.5%	6	13.4%	10	13.5%	30	9.7%	2	11.5%	4
(Nothing / Nothing else)	46.3%	186	51.0%	28	64.6%	48	38.7%	85	42.6%	9	51.2%	16
Weighted base:		401 368		54 78		74 65		221 68		20 73		32

Page 110 February 2023

	Tota	ıl	Zone 1	i	Zone	2	Zone	3	Zone 4		Zone	5	
Q21 For your last Interne Not asked to those who					ı receive	∍ your	goods	? [MR]	l				
Collection at store	5.6%	24	4.6%	3	4.6%	4	7.0%	16	2.4%	0	1.4%	0	
Home delivery	94.0%	400		53	88.6%	72		224	95.7%	20	94.5%	31	
Delivery to place of work Collection at click and	0.4% 1.9%	2 8	0.0% 1.8%	0	1.0% 6.2%	1 5	0.0% 0.5%	0 1	0.0% 1.9%	0	2.8% 0.5%	1 0	
collect hub	1.570	O	1.070	•	0.270	3	0.570	1	1.770	Ü	0.570	Ü	
Collection at other location	0.1%	1	0.0%	0	0.0%	0	0.0%	0	0.0%	0	1.8%	1	
Don't know / can't remember)	1.1%	5	3.2%	2	0.6%	0	1.0%	2	0.0%	0	0.0%	0	
,		40.5				0.2		225		•			
Veighted base: ample:		425 393		56 82		82 75		235 74		20 75		32 87	
Q22 Which click and coll Asked to those who said							?						
Other .	0.0%	0		0	0.0%	0	0.0%	0	0.0%	0	0.0%	0	
A&S, Copthorne Way,	12.8%		100.0%	1	0.0%	0	0.0%	0	0.0%	0	0.0%	0	
Culverhouse Cross,													
Cardiff, CF5 6YZ Matalan, Vale Retail Park,	16.2%	1	0.0%	0	0.0%	0	100.0%	1	0.0%	0	0.0%	0	
A473, Pontyclun, CF72	10.270	1	0.070	U	0.070	U.	100.070	1	0.070	J	0.070	J	
8PZ													
ainsbury's Superstore,	10.4%	1	0.0%	0	16.2%	1	0.0%	0	0.0%	0	0.0%	0	
Derwen, Bridgend, CF32 9ST													
albot Green Shopping Park,	10.4%	1	0.0%	0	16.2%	1	0.0%	0	0.0%	0	0.0%	0	
Talbot Green, Pontyclun,													
CF72 8LW	2.10/	0	0.00/	0	0.00/	0	0.00/	0	0.00/	0	100 10/	0	
esco Express, Herbert Terrace, Penarth, CF64	2.1%	0	0.0%	0	0.0%	0	0.0%	0	0.0%	0 .	100.1%	0	
2AH													
esco Extra, Cowbridge	10.4%	1	0.0%	0	16.2%	1	0.0%	0	0.0%	0	0.0%	0	
Road, Bridgend, CF31 3SQ													
Vaitrose, Birds Lane,	1.1%	0	0.0%	0	0.0%	0	0.0%	0	22.3%	0	0.0%	0	
Cowbridge, CF71 7YP													
Don't know / can't	36.7%	3	0.0%	0	51.3%	3	0.0%	0	77.9%	0	0.0%	0	
remember)						_							
Veighted base: sample:		8 9		1		5 4		1 1		0 2		0 1	
-				•		•		1		2		•	
I would now like to a using other other to	ask you	some	auestio	ne ak									r shopping, leisure activities,
daning officer officer to	wii cem	re ser	vices.	iis ai	out you	ur viev	vs on c	ertain	Town Ce	entre	s as a p	lace fo	,
_		tre ser	rvices.			ur vie\	vs on c	ertain	Town Ce	entre	s as a p	lace fo	
Q23 Which of these cent		tre ser	rvices. sit most			ur viev 0	vs on ce	ertain 7	Town Ce 5.1%	entre:	s as a p	lace fo	
Q23 Which of these cent Barry - Holton Road Barry - High Street	6.6% 8.7%	you vis	37.5% 40.3%	often 23 25	0.0% 2.4%	0 2	2.5% 4.2%	7 12	5.1% 6.3%	1 1	5.0% 9.8%	2 3	6
A23 Which of these cent Barry - Holton Road Barry - High Street Cowbridge District Centre	6.6% 8.7% 16.1%	33 44 81	37.5% 40.3% 6.9%	23 25 4	0.0% 2.4% 29.9%	0 2 31	2.5% 4.2% 13.1%	7 12 37	5.1% 6.3% 38.2%	1 1 9	5.0% 9.8% 0.0%	2 3 0	6
Q23 Which of these cent Barry - Holton Road Barry - High Street Cowbridge District Centre Llantwit Major District	6.6% 8.7%	you vis	37.5% 40.3%	often 23 25	0.0% 2.4%	0 2	2.5% 4.2%	7 12	5.1% 6.3%	1 1	5.0% 9.8%	2 3	6
Q23 Which of these cent Barry - Holton Road Barry - High Street Cowbridge District Centre Llantwit Major District Centre	6.6% 8.7% 16.1%	33 44 81	37.5% 40.3% 6.9%	23 25 4	0.0% 2.4% 29.9%	0 2 31 4	2.5% 4.2% 13.1%	7 12 37	5.1% 6.3% 38.2%	1 1 9	5.0% 9.8% 0.0%	2 3 0	6
Barry - Holton Road Barry - High Street Cowbridge District Centre Clantwit Major District Centre Penarth District Centre	6.6% 8.7% 16.1% 3.4%	33 44 81 17	37.5% 40.3% 6.9% 1.8%	23 25 4 1	0.0% 2.4% 29.9% 4.1%	0 2 31 4	2.5% 4.2% 13.1% 0.5%	7 12 37 1	5.1% 6.3% 38.2% 45.2%	1 1 9 11	5.0% 9.8% 0.0% 0.0%	2 3 0 0	6
Darry - Holton Road Barry - High Street Cowbridge District Centre Clantwit Major District Centre Penarth District Centre None of these) Veighted base:	6.6% 8.7% 16.1% 3.4%	33 44 81 17 131 196 502	37.5% 40.3% 6.9% 1.8%	23 25 4 1 4 5	0.0% 2.4% 29.9% 4.1% 4.5%	0 2 31 4 5 61	2.5% 4.2% 13.1% 0.5% 33.8%	7 12 37 1 94 128 278	5.1% 6.3% 38.2% 45.2%	1 1 9 11 0 1 23	5.0% 9.8% 0.0% 0.0%	2 3 0 0 28 2 35	
darry - Holton Road darry - High Street Cowbridge District Centre Clantwit Major District Centre Cen	6.6% 8.7% 16.1% 3.4% 26.1% 39.1%	33 44 81 17 131 196 502 502	37.5% 40.3% 6.9% 1.8% 6.0% 7.5%	23 25 4 1 4 5 61 97	0.0% 2.4% 29.9% 4.1% 4.5% 59.2%	0 2 31 4 5 61 104 103	2.5% 4.2% 13.1% 0.5% 33.8% 45.9%	7 12 37 1 94 128 278 100	5.1% 6.3% 38.2% 45.2% 2.1% 3.1%	1 9 11 0 1 23 101	5.0% 9.8% 0.0% 0.0% 79.8% 5.4%	2 3 0 0 28 2 35 101	
darry - Holton Road darry - High Street Cowbridge District Centre Clantwit Major District Centre Cen	6.6% 8.7% 16.1% 3.4% 26.1% 39.1%	33 44 81 17 131 196 502 502	37.5% 40.3% 6.9% 1.8% 6.0% 7.5%	23 25 4 1 4 5 61 97	0.0% 2.4% 29.9% 4.1% 4.5% 59.2%	0 2 31 4 5 61 104 103	2.5% 4.2% 13.1% 0.5% 33.8% 45.9%	7 12 37 1 94 128 278 100	5.1% 6.3% 38.2% 45.2% 2.1% 3.1%	1 9 11 0 1 23 101	5.0% 9.8% 0.0% 0.0% 79.8% 5.4%	2 3 0 0 28 2 35 101	
Barry - Holton Road Barry - High Street Cowbridge District Centre Clantwit Major District Centre Tenarth District Centre None of these) Weighted base: The sample: Apart from (CENTRE Not asked to those who	6.6% 8.7% 16.1% 3.4% 26.1% 39.1%	33 44 81 17 131 196 502 502 IONEE	37.5% 40.3% 6.9% 1.8% 6.0% 7.5%	23 25 4 1 4 5 61 97	0.0% 2.4% 29.9% 4.1% 4.5% 59.2%	0 2 31 4 5 61 104 103	2.5% 4.2% 13.1% 0.5% 33.8% 45.9%	7 12 37 1 94 128 278 100	5.1% 6.3% 38.2% 45.2% 2.1% 3.1%	1 1 9 11 0 1 23 101	5.0% 9.8% 0.0% 0.0% 79.8% 5.4%	2 3 0 0 28 2 35 101	
Barry - Holton Road Barry - High Street Cowbridge District Centre Clantwit Major District Centre Penarth District Centre None of these) Veighted base: Lample: Apart from (CENTRE Not asked to those who Barry - Holton Road Barry - High Street	6.6% 8.7% 16.1% 3.4% 26.1% 39.1% E MENTI said 'Nor 10.1% 21.6%	33 44 81 17 131 196 502 502 IONEE me of th 31 66	37.5% 40.3% 6.9% 1.8% 6.0% 7.5% DAT Q23 dese' at Q2 39.2% 16.8%	23 25 4 1 4 5 61 97 8), wh	0.0% 2.4% 29.9% 4.1% 4.5% 59.2%	0 2 31 4 5 61 104 103 the oth	2.5% 4.2% 13.1% 0.5% 33.8% 45.9%	7 12 37 1 94 128 278 100 res do	5.1% 6.3% 38.2% 45.2% 2.1% 3.1% 9.8% 4.1%	1 1 9 11 0 1 23 101 iit sec	5.0% 9.8% 0.0% 0.0% 79.8% 5.4% cond mo	2 3 0 0 28 2 35 101 est ofte	
Barry - Holton Road Barry - High Street Cowbridge District Centre Clantwit Major District Centre Penarth District Centre None of these) Weighted base: Cample: 224 Apart from (CENTRE Not asked to those who Barry - Holton Road Barry - High Street Cowbridge District Centre	6.6% 8.7% 16.1% 3.4% 26.1% 39.1% E MENTI said 'Nor 10.1% 21.6% 16.4%	33 44 81 17 131 196 502 502 IONED ine of th 31 66 50	37.5% 40.3% 6.9% 1.8% 6.0% 7.5% DAT Q23 ese' at Q2 39.2% 16.8% 6.9%	23 25 4 1 4 5 61 97 83), wh	0.0% 2.4% 29.9% 4.1% 4.5% 59.2% hich of the control	0 2 31 4 5 61 104 103 the oth	2.5% 4.2% 13.1% 0.5% 33.8% 45.9% her cent	7 12 37 1 94 128 278 100 res do	5.1% 6.3% 38.2% 45.2% 2.1% 3.1% 5 you vis 9.8% 4.1% 24.1%	1 1 9 11 0 1 23 101 iit sec	5.0% 9.8% 0.0% 0.0% 79.8% 5.4% cond mo 19.1% 12.4% 23.2%	2 3 0 0 28 2 35 101 est ofte	
Barry - Holton Road Barry - High Street Cowbridge District Centre Llantwit Major District Centre Penarth District Centre None of these) Weighted base: Bample: D24 Apart from (CENTRE Not asked to those who Barry - Holton Road Barry - High Street Cowbridge District Centre Llantwit Major District	6.6% 8.7% 16.1% 3.4% 26.1% 39.1% E MENTI said 'Nor 10.1% 21.6%	33 44 81 17 131 196 502 502 IONEE me of th 31 66	37.5% 40.3% 6.9% 1.8% 6.0% 7.5% DAT Q23 dese' at Q2 39.2% 16.8%	23 25 4 1 4 5 61 97 8), wh	0.0% 2.4% 29.9% 4.1% 4.5% 59.2%	0 2 31 4 5 61 104 103 the oth	2.5% 4.2% 13.1% 0.5% 33.8% 45.9%	7 12 37 1 94 128 278 100 res do	5.1% 6.3% 38.2% 45.2% 2.1% 3.1% 9.8% 4.1%	1 1 9 11 0 1 23 101 iit sec	5.0% 9.8% 0.0% 0.0% 79.8% 5.4% cond mo	2 3 0 0 28 2 35 101 est ofte	
Barry - Holton Road Barry - High Street Cowbridge District Centre Llantwit Major District Centre Penarth District Centre None of these) Weighted base: Lample: Description (CENTRE Not asked to those who Barry - Holton Road Barry - High Street Cowbridge District Centre Llantwit Major District Centre	6.6% 8.7% 16.1% 3.4% 26.1% 39.1% E MENTI said 'Nor 10.1% 21.6% 16.4%	33 44 81 17 131 196 502 502 IONED ine of th 31 66 50	37.5% 40.3% 6.9% 1.8% 6.0% 7.5% DAT Q23 ese' at Q2 39.2% 16.8% 6.9%	23 25 4 1 4 5 61 97 83), wh	0.0% 2.4% 29.9% 4.1% 4.5% 59.2% hich of the control	0 2 31 4 5 61 104 103 the oth	2.5% 4.2% 13.1% 0.5% 33.8% 45.9% her cent	7 12 37 1 94 128 278 100 res do	5.1% 6.3% 38.2% 45.2% 2.1% 3.1% 5 you vis 9.8% 4.1% 24.1%	1 1 9 11 0 1 23 101 iit sec	5.0% 9.8% 0.0% 0.0% 79.8% 5.4% cond mo 19.1% 12.4% 23.2%	2 3 0 0 28 2 35 101 est ofte	
Barry - Holton Road Barry - High Street Cowbridge District Centre Llantwit Major District Centre Penarth District Centre None of these) Weighted base: Bample: D24 Apart from (CENTRE Not asked to those who Barry - Holton Road Barry - High Street Cowbridge District Centre Llantwit Major District Centre Penarth District Centre	6.6% 8.7% 16.1% 3.4% 26.1% 39.1% E MENTI said 'Nor 10.1% 21.6% 16.4% 5.3%	33 44 81 17 131 196 502 502 IONEE me of th 31 66 50 16	37.5% 40.3% 6.9% 1.8% 6.0% 7.5% DAT Q23 39.2% 16.8% 6.9% 1.4% 13.5%	23 25 4 1 4 5 61 97 83), wh	0.0% 2.4% 29.9% 4.1% 4.5% 59.2% hich of ti 0.0% 9.8% 12.8% 10.0%	0 2 31 4 5 61 104 103 che oth	2.5% 4.2% 13.1% 0.5% 33.8% 45.9% ner cent 0.0% 31.4% 18.3% 4.5%	7 12 37 1 94 128 278 100 res do	5.1% 6.3% 38.2% 45.2% 2.1% 3.1% 9.8% 4.1% 24.1% 19.9%	1 1 9 11 0 1 23 101 iit sec	5.0% 9.8% 0.0% 0.0% 79.8% 5.4% cond mo 19.1% 12.4% 23.2% 0.0%	2 3 0 0 28 2 35 101 est ofte	
Barry - Holton Road Barry - High Street Cowbridge District Centre Llantwit Major District Centre Penarth District Centre None of these) Weighted base: Sample: Q24 Apart from (CENTRE Not asked to those who Barry - Holton Road Barry - High Street Cowbridge District Centre Llantwit Major District	6.6% 8.7% 16.1% 3.4% 26.1% 39.1% E MENTI said 'Nor 10.1% 21.6% 16.4% 5.3%	33 44 81 17 131 196 502 502 IONEE ne of th 31 66 50 16 30	37.5% 40.3% 6.9% 1.8% 6.0% 7.5% DAT Q23 39.2% 16.8% 6.9% 1.4% 13.5%	23 25 4 1 4 5 61 97 8	0.0% 2.4% 29.9% 4.1% 4.5% 59.2% hich of the control	0 2 31 4 5 61 104 103 the oth	2.5% 4.2% 13.1% 0.5% 33.8% 45.9% mer cent 0.0% 31.4% 18.3% 4.5% 9.6%	7 12 37 1 94 128 278 100 res do 47 28 7	5.1% 6.3% 38.2% 45.2% 2.1% 3.1% 9.8% 4.1% 24.1% 19.9%	1 1 9 11 0 1 23 101 iit sec	5.0% 9.8% 0.0% 0.0% 79.8% 5.4% 19.1% 12.4% 23.2% 0.0% 9.8%	2 3 0 0 28 2 35 101 est ofte	

Page 111
February 2023

-												
	Tota	ıl	Zone 1	1	Zone 2	2	Zone	3	Zone 4	4	Zone	5
Q24X Composite of Q23 &	Q24 co	mbin	ed: [MR]									
Barry - Holton Road	12.7%	64	73.8%	45	0.0%	0	2.5%	7	14.6%	3	23.1%	8
Barry - High Street	21.8%	109	55.8%	34	6.4%	7	21.1%	59	10.2%	2	21.5%	8
Cowbridge District Centre	25.7%	129	13.3%	8	33.5%	35	23.0%	64	61.6%	14	21.9%	8
Llantwit Major District Centre	6.7%	33	3.1%	2	8.2%	8	2.9%	8	64.5%	15	0.0%	0
Penarth District Centre	32.0%	160	18.5%	11	6.0%	6	39.0%	108	16.4%	4	86.1%	31
(None of these)	39.1%	196	7.5%	5	59.2%	61	45.9%	128	3.1%	1	5.4%	2
Weighted base:		502		61		104		278		23		35
Sample:		502		97		103		100		101		101
Car / van / Motorcycle,	75.8%	232	73.4%	42	92.2%	39	78.9%	119	65.2%	15	52.3%	18
Q25 How do you usually Not asked to those who		•					,					
scooter or moped (as driver or passenger)												
Bus (including the busway or guided bus), minibus or coach	6.6%	20	4.7%	3	1.9%	1	10.7%	16	1.5%	0	1.3%	0
Walk	7.9%	24	13.7%	8	0.0%	0	0.0%	0	27.6%	6	29.8%	10
Taxi	0.1%	0	0.0%	0	0.0%	0	0.0%	0	0.0%	0	1.0%	0
Train	3.1%	9	0.0%	0	5.9%	2	4.5%	7	0.7%	0	0.0%	0
Bicycle	0.9%	3	0.0%	0	0.0%	0	1.5%	2	2.4%	1	0.0%	0
Mobility scooter / disability vehicle	0.0%	0	0.0%	0	0.0%	0	0.0%	0	0.0%	0	0.0%	0
Other	0.0%	0	0.0%	0	0.0%	0	0.0%	0	0.0%	0	0.0%	0
(Don't know / varies)	5.6%	17	8.2%	5	0.0%	0	4.5%	7	2.5%	1	15.6%	5
Weighted base:		306		57		42		150		23		34
Sample:		365		90		42		42		96		95

weighted:					101	1 11	Aus	Liai	mmg			
	Tota	1	Zone	1	Zone	2	Zone	3	Zone 4	ı	Zone	5
Q26 What do you like mo					ONED IN	I Q23)?					
Nice atmosphere / friendly people	14.4%	44	4.1%	2	8.1%	3	22.8%	34	7.4%	2	6.8%	2
Attractive environment / nice place	13.7%	42	5.1%	3	33.2%	14	13.4%	20	7.9%	2	8.8%	3
Close to home	12.7%	39	22.0%	12	2.2%	1	2.3%	4	34.6%	8	42.2%	14
Shops - good range of independent shops	10.5%	32	15.6%	9	6.9%	3	13.0%	20	0.4%	0	2.3%	1
Familiar / know where everything is	10.2%	31	23.2%	13	5.0%	2	4.7%	7	9.7%	2	19.7%	7
Shops - good range of supermarkets	5.0%	15	3.2%	2	5.0%	2	7.5%	11	0.4%	0	0.0%	0
Good cafés / restaurants	4.7%	14	2.3%	1	13.4%	6	2.3%	4	10.0%	2	4.7%	2
Close to work / en route to work	4.0%	12	0.0%	0	1.9%	1	7.5%	11	0.7%	0	0.0%	0
Shops - good range of non-food shops generally	3.1%	9	5.0%	3	3.1%	1	2.6%	4	4.2%	1	1.8%	1
Good for a day out	2.3%	7	0.0%	0	0.0%	0	4.7%	7	0.0%	0	0.0%	0
Close to family / friends	2.2%	7	0.0%	0	0.0%	0	4.5%	7	0.0%	0	0.0%	0
Close to other facilities and shops	2.2%	7	0.0%	0	0.0%	0	4.5%	7	0.0%	0	0.0%	0
Shops - good range of 'high street' retailers	1.6%	5	0.0%	0	0.0%	0	3.0%	4	0.4%	0	0.5%	0
Parking - it's easy to find a space	1.2%	4	0.5%	0	1.1%	0	0.9%	1	0.8%	0	3.9%	1
Traditional / quaint	1.1%	3	0.9%	1	6.9%	3	0.0%	0	0.0%	0	0.0%	0
Quiet / not busy	0.9%	3	0.0%	0	0.0%	0	1.7%	3	0.4%	0	0.0%	0
Good layout / shops close together	0.8%	3	0.0%	0	0.0%	0	0.9%	1	2.8%	1	1.9%	1
Shops - good range of bakers / butchers / greengrocers	0.7%	2	2.3%	1	1.9%	1	0.0%	0	0.0%	0	0.0%	0
You can get everything you need there	0.6%	2	0.0%	0	0.0%	0	0.9%	1	0.4%	0	1.8%	1
Parking - it's free	0.6%	2	0.9%	1	0.0%	0	0.0%	0	5.8%	1	0.0%	0
Good disabled access	0.5%	2	2.8%	2	0.0%	0	0.0%	0	0.0%	0	0.0%	0
Good market	0.5%	2	0.5%	0	3.1%	1	0.0%	0	0.0%	0	0.0%	0
Good for financial services (e.g. banks / building societies)	0.5%	2	2.8%	2	0.0%	0	0.0%	0	0.0%	0	0.0%	0
Shops - good range of clothing shops	0.4%	1	0.0%	0	1.9%	1	0.0%	0	2.0%	0	0.0%	0
Easy to get to by bus	0.4%	1	0.5%	0	0.0%	0	0.0%	0	2.0%	0	1.0%	0
Good pubs / bars	0.3%	1	0.0%	0	0.0%	0	0.0%	0	0.0%	0	2.7%	1
History / heritage	0.3%	1	0.0%	0	1.9%	1	0.0%	0	0.0%	0	0.0%	0
Easy to get to by car	0.2%	1	0.0%	0	0.0%	0	0.0%	0	2.1%	0	0.5%	0
Good leisure facilities (e.g. leisure centres, cinema, health and fitness clubs, etc)	0.2%	1	0.0%	0	1.1%	0	0.0%	0	0.7%	0	0.0%	0
Shops - good range of quality shops	0.2%	1	1.0%	1	0.0%	0	0.0%	0	0.0%	0	0.0%	0
Feels safe	0.2%	0	0.0%	0	0.0%	0	0.0%	0	2.1%	0	0.0%	0
Clean streets / well maintained	0.2%	0	0.0%	0	0.0%	0	0.0%	0	2.1%	0	0.0%	0
Shops - good range of affordable shops	0.2%	0	0.0%	0	1.1%	0	0.0%	0	0.0%	0	0.0%	0
Good range of other services (e.g. library, hairdresser, vets etc.)	0.1%	0	0.5%	0	0.0%	0	0.0%	0	0.0%	0	0.5%	0
(Don't know)	1.8%	5	0.5%	0	0.0%	0	3.0%	4	2.5%	1	0.0%	0
(Nothing)	1.6%	5	6.4%	4	1.9%	1	0.0%	0	0.8%	0	1.0%	0
Weighted base: Sample:		306 365		57 90		42 42		150 42		23 96		34 95
Weighted base: Sample:												

	Tota	l	Zone 1	[Zone	2	Zone	3	Zone 4		Zone	5
Q27 Why do you like leas Not asked to those who					NED IN	Q23)′	? [MR]					
Parking - not enough spaces available	28.3%		34.5%		33.9%	14	24.6%	37	15.8%	4	36.2%	12
Too many empty shops	10.0%	30	23.9%	14	1.9%	1	6.0%	9	4.2%	1	18.4%	6
Not enough / poor quality	5.4%	17	2.7%	2	0.0%	0	9.4%	14	4.5%	1	0.0%	0
public toilets												
Shops - need more 'high	5.4%	17	19.5%	11	0.0%	0	0.0%	0	8.2%	2	10.8%	4
street' retailers Shops - need more quality	5.0%	15	9.1%	5	0.0%	0	4.5%	7	6.5%	1	5.7%	2
shops	3.070	13	2.170	5	0.070	Ü	4.570	,	0.570	1	3.770	-
Too many charity shops	4.5%	14	17.7%	10	0.0%	0	0.0%	0	2.0%	0	9.7%	3
Shops - need more	3.8%	12	4.2%	2	0.0%	0	4.7%	7	2.0%	0	4.9%	2
independent shops	2.60/	1.1	0.00/		2.10/		4.50/	7	0.00/	2	1.70/	
Shops - need more affordable	3.6%	11	0.9%	1	3.1%	1	4.5%	7	8.9%	2	1.7%	1
shops Fraffic congestion	3.2%	10	2.8%	2	8.9%	4	0.0%	0	10.1%	2	6.1%	2
Shops - need more / better	3.1%	9	9.9%	6	0.0%	0	0.0%	0	5.5%	1	7.8%	3
range of non-food shops												
generally	2.0		F 00:	_	0.05:	_		_	4.40:	_	7.00	2
Shops - need more / better	3.0%	9	5.8%	3	0.0%	0	1.5%	2	4.1%	1	7.8%	3
clothes shops Dirty streets / poorly	2.5%	8	11.2%	6	0.0%	0	0.0%	0	4.8%	1	1.0%	0
maintained	2.5/0	O	11.2/0	U	0.070	U	0.070	U	1.070	1	1.0/0	U
Shops - need more / better	2.5%	8	2.3%	1	5.9%	2	0.0%	0	16.8%	4	0.0%	0
range of supermarkets												
Lack of pedestrianised areas	2.5%	8	0.0%	0	0.0%	0	4.7%	7	2.0%	0	0.0%	0
Γοο many takeaways	2.1%	6 4	5.9%	3 2	0.0%	0	0.0%	0	2.0%	0	7.8% 7.7%	3
Poor disabled access Not enough / poor quality	1.4% 1.4%	4	2.8% 5.6%	3	0.0% 0.0%	0	0.0% 0.0%	0	0.0% 4.2%	0 1	0.0%	0
pubs / bars	1.470		3.070	3	0.070	Ü	0.070	Ü	4.270	•	0.070	Ü
Poor atmosphere / unfriendly	1.2%	4	6.4%	4	0.0%	0	0.0%	0	0.8%	0	0.0%	0
people												
Not enough financial services (e.g. banks / building societies)	1.2%	4	2.8%	2	0.0%	0	0.0%	0	2.9%	1	4.0%	1
Needs an update / revamp	1.2%	4	3.3%	2	0.0%	0	0.0%	0	7.4%	2	0.0%	0
Parking - no free parking	1.0%	3	2.8%	2	1.1%	0	0.0%	0	0.0%	0	2.7%	1
Lack of security / don't feel	0.9%	3	4.6%	3	0.0%	0	0.0%	0	0.0%	0	0.5%	0
safe	0.00/	2	0.00/	0	2.00/	2	0.00/	0	0.70/		2.70/	
Parking - expensive parking Not enough / poor quality	0.9% 0.8%	3	0.0% 2.7%	0 2	3.9% 0.0%	2	0.0% 0.0%	0	0.7% 4.6%	0	2.7% 0.0%	1 0
cafés / restaurants	0.670	3	2.770	2	0.070	U	0.070	U	4.070	1	0.070	U
Hard to get to by train	0.8%	2	0.0%	0	5.9%	2	0.0%	0	0.0%	0	0.0%	0
Not attractive / poor	0.7%	2	3.7%	2	0.0%	0	0.0%	0	0.0%	0	0.0%	0
environment	0.501	_	4.00/		0.00/		0.004		4.40		0.004	
Not enough leisure facilities (e.g. leisure centres, cinema, health and fitness clubs, etc)	0.6%	2	1.8%	1	0.0%	0	0.0%	0	4.1%	1	0.0%	0
Hard to get to by bus	0.6%	2	0.0%	0	0.0%	0	0.9%	1	2.1%	0	0.0%	0
Pavements are uneven	0.5%	2	0.0%	0	0.0%	0	0.9%	1	0.0%	0	1.0%	0
Too many loading bays Poor nightlife	0.5% 0.3%	2	2.8% 0.0%	2	0.0% 0.0%	0	0.0% 0.0%	0	0.0% 4.2%	0	0.0% 0.0%	0
Foo many cafes	0.3%	1	0.0%	0	0.0%	0	0.0%	0	0.0%	0	1.7%	1
Shops - need more bakers /	0.2%	1	0.9%	1	0.0%	0	0.0%	0	0.0%	0	0.0%	0
butchers / greengrocers												
Γοο far away	0.2%	1	0.9%	1	0.0%	0	0.0%	0	0.0%	0	0.0%	0
Poor layout / shops too far apart	0.2%	0	0.0%	0	0.0%	0	0.0%	0	2.1%	0	0.0%	0
More pedestrian crossings	0.2%	0	0.0%	0	0.0%	0	0.0%	0	2.0%	0	0.0%	0
Shops - need longer opening hours / more open on	0.2%	0	0.0%	0	0.0%	Ö	0.0%	0	2.0%	0	0.0%	0
Sundays Not enough / poor quality seating areas	0.1%	0	0.5%	0	0.0%	0	0.0%	0	0.0%	0	0.0%	0
No petrol station	0.1%	0	0.0%	0	0.0%	0	0.0%	0	0.7%	0	0.0%	0
Γοο busy / noisy	0.0%	0	0.0%	0	0.0%	0	0.0%	0	0.4%	0	0.0%	0
	0.0%	0	0.0%	0	0.0%	0	0.0%	0	0.4%	0	0.0%	0
	0.007											
Not enough health facilities	0.0%	0 87	0.0%	0	0.0%	0 17	0.0%	0 54	0.4%	0	0.0%	0
Hard to get to by car Not enough health facilities (Nothing) (Don't know)	0.0% 28.5% 0.2%	0 87 1	0.0% 10.5% 0.9%	0 6 1	0.0% 40.4% 0.0%	17 0	0.0% 35.6% 0.0%	54 0	25.0% 0.4%	0 6 0	0.0% 14.8% 0.0%	5 0

Page 114
February 2023

	Total		Zone	1	Zone	2	Zone	3	Zone	4	Zone	5	
Sample:		365		90		42		42		96		95	
Q28 Are there any meas	urae that		ld onco	uraga	vou to	vicit (CENTO	E MEN	NTIONE	חוא כ	122) ma	ara ofta	n2 [MD]
Not asked to those who					you to	visit (CENTR		NIIONE	D IN C	(23), IIIC	ne one	nr [wix]
More parking	32.1%	98	27.6%	16	23.1%	10	37.2%	56	23.1%	5	34.1%	11	
Increased general choice and	12.7%	39	25.8%	15	1.1%	0	7.0%	11	13.4%	3	30.2%	10	
range of shops Improved quality of shops	6.9%	21	20.9%	12	8.9%	4	0.0%	0	8.5%	2	10.3%	3	
Improved non-food shops	6.7%	21	9.1%	5	9.8%	4	4.7%	7	0.0%	0	12.5%	4	
within the town centre													
Improved leisure facilities	5.0%	15	7.3%	4	3.9%	2	4.7%	7	6.9%	2	3.0%	1	
Better environment	2.3%	7	10.7%	6 1	0.0%	0	0.0% 2.3%	0 4	2.0% 4.8%	0	1.5%	0	
Increased public transport Improved food shops within	1.9% 1.8%	6 5	0.9% 2.3%	1	1.9% 1.9%	1	2.5% 0.9%	1	4.8% 7.5%	1 2	0.0% 0.8%	0 0	
the town centre	1.070	3	2.570	1	1.7/0	1	0.770	1	7.570	2	0.070	U	
Better security	1.4%	4	7.4%	4	0.0%	0	0.0%	0	0.0%	0	0.0%	0	
Improved street cleaning	1.2%	4	6.0%	3	0.0%	0	0.0%	0	0.7%	0	0.0%	0	
Discount foodstores within the town centre	1.1%	3	2.8%	2	0.0%	0	0.0%	0	5.8%	1	1.7%	1	
Cheaper parking	1.1%	3	1.0%	1	1.9%	1	0.9%	1	3.1%	1	0.0%	0	
Longer opening hours	0.6%	2	0.5%	0	0.0%	0	0.0%	0	2.7%	1	2.7%	1	
Better street maintenance	0.5%	2	2.3%	1	0.0%	0	0.0%	0	0.4%	0	0.5%	0	
Reduce business rates	0.4%	1	1.4%	1	0.0%	0	0.0%	0	0.0%	0	1.7%	1	
Improved market More pedestrianisation	0.4% 0.2%	1 1	0.5% 0.0%	0	1.9% 0.0%	1 0	0.0% 0.0%	0	0.0% 0.0%	0	0.0% 1.7%	0 1	
Less charity shops	0.2%	1	0.0%	1	0.0%	0	0.0%	0	0.0%	0	0.0%	0	
Less empty shops	0.2%	1	0.9%	1	0.0%	0	0.0%	0	0.0%	0	0.0%	0	
More affordable shops	0.2%	0	0.0%	0	0.0%	0	0.0%	0	2.0%	0	0.0%	0	
Better food store provision	0.2%	0	0.0%	0	0.0%	0	0.0%	0	2.0%	0	0.0%	0	
More / better health facilities	0.2%	0	0.0%	0	0.0%	0	0.0%	0	2.0%	0	0.0%	0	
More pedestrian crossings More financial institutions	0.2%	0	0.0%	0	0.0% 0.0%	0	0.0%	0	2.0% 0.4%	0	0.0% 0.8%	0	
More independent shops	0.1% 0.1%	0	0.0% 0.0%	0	0.0%	0	0.0% 0.0%	0	0.4%	0	0.8%	0	
Reduce toll road prices	0.1%	0	0.0%	0	0.0%	0	0.0%	0	1.4%	0	0.0%	0	
More high street retailers /	0.1%	0	0.5%	0	0.0%	0	0.0%	0	0.0%	0	0.0%	0	
department stores													
More seating areas	0.1%	0	0.0%	0	0.0%	0	0.0%	0	0.4%	0	0.5%	0	
Less cafes	0.1%	0	0.0% 0.0%	0	0.0% 0.0%	0	0.0% 0.0%	0	0.0% 0.4%	0	0.5% 0.0%	0 0	
More disabled parking Better public toilets / open	0.0% 0.0%	0	0.0%	0	0.0%	0	0.0%	0	0.4%	0	0.0%	0	
public toilets	0.070	Ü	0.070	Ü	0.070	Ü	0.070	Ü	0.470	Ü	0.070	O	
(Nothing)	30.7%	94	20.6%	12	51.3%	22	33.2%	50	23.2%	5	16.0%	5	
(Don't know)	0.3%	1	0.0%	0	0.0%	0	0.0%	0	0.4%	0	2.6%	1	
Weighted base:		306		57		42		150		23		34	
Sample:		365		90		42		42		96		95	
We now have a few	questior	ıs ab	out a rai	nge o	f differe	nt so	cial and	leisu	re activi	ties.			
Q29 Which of these leisu	ure activi	ities (do you p	artic	ipate in	? [MR]]						
Indoor sports or health and	31.2%	156	31.6%	19	27.3%	28	31.7%	88	39.9%	9	31.9%	11	
fitness activity	50.404	252	40.20/	20	42 10/	44	52 404	1.16	44.204	10	65 70/	22	
Cinema Restaurant	50.4% 72.1%		49.2% 78.4%	30 48	42.1% 53.8%	56	52.4% 75.5%	146 210	44.2% 75.6%	18	65.7% 85.9%	23 30	
Pub / bars / nightclubs	60.9%		59.4%		44.3%		64.9%	180	65.9%		76.7%	27	
Ten pin bowling	16.9%	85	10.1%	6	12.8%	13		58	16.7%	4	11.5%	4	
Casino	0.6%	3	0.8%	1	0.8%	1	0.0%	0	2.7%	1	2.5%	1	
Theatres / concert halls / museums / art galleries and other cultural facilities	55.3%	278	47.2%	29	45.2%	47	61.6%	171	47.1%	11	55.0%	19	
(None mentioned)	16.4%	82	10.8%	7	22.7%	23	17.3%	48	7.1%	2	7.5%	3	
Weighted base:		502		61		104		278		23		35	
Sample:		502		97		103		100		101		101	

Total Zone 1 Zone 2 Zone 3 Zone 4 Zone 5

Q30 Which centre / facility did you last visit for indoor sports or health and fitness activity?

A 1 11 1	· · . ITT 1.1	10. 111	. 020 437	N T 1 N 11 0 0	700
Asked to those who	visit Health and	i fitness clubs' a	t 029 ANL) Excl. Nulls & S) F I

Zone 1 Barry Leisure Centre, Greenwood Street, Barry,	10.2%	16	66.8%	13	0.0%	0	0.0%	0	15.6%	1	11.9%	1
CF63 4JJ Barry Town Centre	1.4%	2	10.8%	2	0.0%	0	0.0%	0	0.0%	0	0.0%	0
Briscombe Retail Park, Barry, CF63 2QW	0.0%	0	0.0%	0	0.0%	0	0.0%	0	0.0%	0	0.0%	0
Brynhill Barry Golf Club, Port Road East, Barry, CF62 8PN	0.1%	0	0.0%	0	0.0%	0	0.0%	0	0.0%	0	1.4%	0
Cadoxton Local Centre, Barry, CF63 1SD	0.3%	1	2.6%	1	0.0%	0	0.0%	0	0.0%	0	0.0%	0
Culverhouse Cross / Brooklands Retail Park, Cardiff, CF5 6YZ	0.0%	0	0.0%	0	0.0%	0	0.0%	0	0.0%	0	0.0%	0
Fontygary Leisure Park, Rhoose, Barry, CF62 3ZT	0.3%	0	0.0%	0	0.0%	0	0.0%	0	5.2%	0	0.0%	0
Rhoose Village Centre	0.5%	1	1.5%	0	0.0%	0	0.0%	0	5.2%	0	0.0%	0
Snap Fitness, The Pumphouse, North Dock, CF62 5QN	0.7%	1	5.2%	1	0.0%	0	0.0%	0	0.0%	0	0.0%	0
Ty Verlon Industrial Estate, Cardiff Road, Barry, CF63 2BE	0.0%	0	0.0%	0	0.0%	0	0.0%	0	0.0%	0	0.0%	0
Victoria Park Local Centre, Barry, CF63 1JX	0.1%	0	0.0%	0	0.0%	0	0.0%	0	0.0%	0	1.4%	0
Waterfront Retail Park, Heol Ceiniog, Barry, CF63 4BA Zone 2	0.0%	0	0.0%	0	0.0%	0	0.0%	0	0.0%	0	0.0%	0
Bridgend Designer Outlet, Derwen, Bridgend, CF32 9SU	0.0%	0	0.0%	0	0.0%	0	0.0%	0	0.0%	0	0.0%	0
Bridgend Retail Park, Cowbridge Road, Bridgend, CF31 3XX	0.0%	0	0.0%	0	0.0%	0	0.0%	0	0.0%	0	0.0%	0
Bridgend Town Centre	0.0%	0	0.0%	0	0.0%	0	0.0%	0	0.0%	0	0.0%	0
Canolfan Hamdden Tonyrefail Leisure Centre, Waunrhydd Road, Tonyrefail, Porth, CF39 8EW	0.0%	0	0.0%	0	0.0%	0	0.0%	0	0.0%	0	0.0%	0
Ewenny Village Centre	0.0%	0	0.0%	0	0.0%	0	0.0%	0	0.0%	0	0.0%	0
Energie Fitness, Brackla Street Centre, Brackla Street, Bridgend, CF31 1DD	0.5%	1	0.0%	0	3.0%	1	0.0%	0	0.0%	0	0.0%	0
Halo Bridgend Life Centre, Angel Street, Bridgend, CF31 4AH	3.1%	5	0.0%	0	17.1%	5	0.0%	0	1.0%	0	0.0%	0
Halo Ynysawdre Swimming Pool & Fitness Centre, Heol-Yr-Ysgol, Tondu, CF32 9ET	1.1%	2	0.0%	0	6.0%	2	0.0%	0	0.0%	0	0.0%	0
Halo Pencoed Swimming Pool, Felindre Road, Pencoed, CF35 5PB	0.1%	0	0.0%	0	0.0%	0	0.0%	0	1.0%	0	0.0%	0
Pencoed Town Centre	0.4%	1	0.0%	0	1.7%	0	0.0%	0	1.0%	0	0.0%	0
Kongs Gym, Litchard Industrial Estate, Main Avenue, Bridgend, CF31 2AL	0.0%	0	0.0%	0	0.0%	0	0.0%	0	0.0%	0	0.0%	0
Nuffield Health Bridgend Fitness & Wellbeing Gym, Waterton Retail Park, Waterton Road, Bridgend, CF31 3YW	2.3%	4	0.0%	0	11.2%	3	0.0%	0	5.2%	0	0.0%	0
Parc Plaza Retail Park, Waterton Road, Bridgend, CF31 3XX	0.0%	0	0.0%	0	0.0%	0	0.0%	0	0.0%	0	0.0%	0
Picton Court Retail Park, Bridgend, CF31 3XX	0.0%	0	0.0%	0	0.0%	0	0.0%	0	0.0%	0	0.0%	0

Weighted:					for	Ne	exus P	lar	ning			February 2023	3
	Total		Zone 1		Zone 2		Zone 3		Zone 4		Zone 5		
Pontyclun Town Centre	0.0%	0	0.0%	0	0.0%	0	0.0%	0	0.0%	0	0.0%	0	
Snap Fitness, The Rhiw, Bridgend, CF31 3BL	1.6%	2	0.0%	0	9.1%	2	0.0%	0	0.0%	0	0.0%	0	
Waterton Retail Park, Waterton Road, Bridgend, CF31 3TN	0.5%	1	0.0%	0	3.0%	1	0.0%	0	0.0%	0	0.0%	0	
Zone 3	1 40/	2	0.00/	0	0.00/	0	2.60/	2	0.00/	0	0.00/		
Aspire Fitness, Sanatorium Road, Cardiff, CF11 8DG	1.4%	2	0.0%	0	0.0%	0	2.6%	2	0.0%	0	0.0%	0	
Capital Retail Park, Leckwith Road, Cardiff, CF11 8AU	0.1%	0	0.0%	0	0.0%	0	0.0%	0	0.0%	0	1.4%	0	
Cardiff Bay Retail Park, Cardiff, CF11 0JR	1.7%	3	0.0%	0	9.4%	3	0.0%	0	0.0%	0	0.0%	0	
Cardiff City Centre Cardiff International Pool &	0.0% 2.7%	0 4	0.0% 0.0%	0	0.0% 0.0%	0	0.0% 4.0%	0 4	0.0% 0.0%	0	0.0% 5.0%	0 1	
Gym, Olympian Drive, Cardiff, CF11 0JS	2.770			U	0.070		4.070	7	0.070		3.070		
City Link Retail Park, Cardiff, CF24 1PQ	0.0%	0	0.0%	0	0.0%	0	0.0%	0	0.0%	0	0.0%	0	
Colosseum Gym, Fairfield Industrial Estate, Gwaelod-y-garth, Cardiff, CF15 8LA	0.0%	0	0.0%	0	0.0%	0	0.0%	0	0.0%	0	0.0%	0	
Dave's Gym, Cottrell Road,	0.0%	0	0.0%	0	0.0%	0	0.0%	0	0.0%	0	0.0%	0	
Roath, Cardiff, CF24 3EX Dragon Athletic, Norbury Road, Cardiff, CF5 3AU	4.6%	7	0.0%	0	0.0%	0	8.1%	7	0.0%	0	0.0%	0	
Elympia Fitness, Cowbridge Road West, Cardiff, CF5 5BY	0.0%	0	0.0%	0	0.0%	0	0.0%	0	0.0%	0	0.0%	0	
Fairwater Leisure Centre, Waterhall Road, Cardiff, CF5 3LL	2.9%	4	0.0%	0	0.0%	0	5.2%	4	0.0%	0	0.0%	0	
Hawthorn Leisure Centre, Fairfield Lane, Hawthorn, Pontypridd, CF37 5LN	1.4%	2	0.0%	0	0.0%	0	2.6%	2	0.0%	0	0.0%	0	
House of Sport, Clos Parc Morgannwg, Cardiff, CF11 8AW	0.7%	1	5.2%	1	0.0%	0	0.0%	0	0.0%	0	0.0%	0	
IHG Hotel, Havannah Street, Cardiff, CF10 5SD	0.2%	0	0.0%	0	0.0%	0	0.0%	0	0.0%	0	2.5%	0	
JD Gyms, Queen Street, Cardiff, CF10 2BH	0.6%	1	0.0%	0	0.0%	0	0.0%	0	0.0%	0	7.9%	1	
Llantrisant Leisure Centre, Tir Meirbon Lane, Southgate Park, CF72 8DJ	2.3%	4	0.0%	0	0.0%	0	4.0%	4	0.0%	0	0.0%	0	
Llantrisant Town Centre	0.1%	0	0.0%	0	0.0%	0	0.0%	0	1.7%	0	0.0%	0	
Community Club, Central Park, Church Village,	0.8%	1	0.0%	0	0.0%	0	1.5%	1	0.0%	0	0.0%	0	
CF38 1DN One To One Gym, Treforest Industrial Estate, Main Avenue, Pontypridd, CF37	4.6%	7	0.0%	0	0.0%	0	8.1%	7	0.0%	0	0.0%	0	
5UR Operation-Fitness, Havannah	0.0%	0	0.0%	0	0.0%	0	0.0%	0	0.0%	0	0.0%	0	
Street, Cardiff, CF10 5SD Pure Gym, Cardiff Bay	2.2%	3	0.0%	0	0.0%	0	0.0%	0	5.4%		25.2%	3	
Retail Park, Ferry Road, Cardiff, CF11 0JR Pure Gym, Stadium Plaza, Wood Street, Cardiff,	0.0%	0	0.0%	0	0.0%	0	0.0%	0	0.0%	0	0.0%	0	
CF10 1LA Radyr Local Centre, Cardiff	0.0%	0	0.0%	0	0.0%	0	0.0%	0	0.0%	0	0.0%	0	
Roc-Bloc, Penarth Road, Cardiff, CF11 8EQ	0.2%	0	0.0%	0	0.0%	0	0.0%	0	3.5%	0	0.0%	0	
Snap Fitness, Glamorgan Vale Retail Park,	0.6%	1	0.0%	0	0.0%	0	0.0%	0	0.0%	0	7.6%	1	
Pontyclun, CF72 8RP Sport Wales National Centre, Sophia Close, Pontcanna,	0.8%	1	0.0%	0	0.0%	0	1.5%	1	0.0%	0	0.0%	0	
Cardiff, CF11 9SW Talbot Green Shopping Park,	0.0%	0	0.0%	0	0.0%	0	0.0%	0	0.0%	0	0.0%	0	

Weighted:					for	Ne	exus P	lar	nning				February 2023
	Total		Zone 1		Zone 2		Zone 3		Zone 4		Zone 5		
Talbot Green, Pontyclun,													
CF72 8LW Talbot Green Town Centre	0.0%	0	0.0%	0	0.0%	0	0.0%	0	0.0%	0	0.0%	0	
Vale Resort, Hensol Road,	3.0%	5	0.0%	0	12.0%	3	1.5%	1	0.0%	0	0.0%	0	
Hensol, Pontyclun, CF72	2.070		0.070		12.070		110 70	•	0.070		0.070		
8JY													
Western Leisure Centre,	0.0%	0	0.0%	0	0.0%	0	0.0%	0	0.0%	0	0.0%	0	
Caerau Lane, Cardiff, CF5													
5HJ													
Zone 4 Church of The Resurrection,	0.8%	1	0.0%	0	0.0%	0	1.5%	1	0.0%	0	0.0%	0	
Grand Avenue, Cardiff,	0.670	1	0.0%	U	0.070	U	1.370	1	0.0%	U	0.0%	U	
CF5 4HX													
Cowbridge Leisure Centre,	0.5%	1	0.0%	0	0.0%	0	0.0%	0	9.1%	1	0.0%	0	
Bear Field, The Broad													
Shoard, Cowbridge, CF71													
7DA	0.20/		0.004		0.004		0.00/		a.		0.004		
Cowbridge Town Centre	0.3%	0	0.0%	0	0.0%	0	0.0%	0	5.4%	0	0.0%	0	
Llandow Trading Estate, Llandow, Cowbridge,	0.3%	0	0.0%	0	0.0%	0	0.0%	0	5.4%	0	0.0%	0	
CF71 7PB													
Llantwit Major Leisure	1.1%	2	0.0%	0	0.0%	0	0.0%	0	18.5%	2	0.0%	0	
Centre, Ham Lane East,													
Llantwit Major, CF61 1TQ													
Llantwit Major Town Centre	0.0%	0	0.0%	0	0.0%	0	0.0%	0	0.0%	0	0.0%	0	
St Athan Village Centre	0.0%	0	0.0%	0	0.0%	0	0.0%	0	0.0%	0	0.0%	0	
Studio Viva Ladies Fitness,	0.6%	1	0.0%	0	0.0%	0	0.0%	0	1.0%	0	7.6%	1	
Studio Eagle House,													
Cowbridge, CF71 7AQ Zone 5													
All Saints Church Lesser	0.1%	0	0.0%	0	0.0%	0	0.0%	0	0.0%	0	1.4%	0	
Hall, Victoria Square,	0.170	Ü	0.070		0.070		0.070	•	0.070	Ü	11.70		
Penarth, CF64 3EH													
Penarth Bowling Club,	0.2%	0	0.0%	0	0.0%	0	0.0%	0	0.0%	0	2.5%	0	
Rectory Road, Penarth,													
CF64 3AN	1.20/	2	0.00/		0.00/		0.00/	0	5.20/	0	12.20/		
Penarth Leisure Centre,	1.2%	2	0.0%	0	0.0%	0	0.0%	0	5.2%	0	12.2%	1	
Andrew Road, Cogan, Penarth, CF64 2NS													
Penarth Town Centre	0.9%	1	0.0%	0	0.0%	0	0.0%	0	0.0%	0	11.9%	1	
Outside Survey Area													
Aberavon Celtic Leisure	0.0%	0	0.0%	0	0.0%	0	0.0%	0	0.0%	0	0.0%	0	
Centre, The Princess													
Margaret Way, Port													
Talbot, SA12 6QW	0.00/	0	0.00/	0	0.00/	0	0.00/	0	0.00/	0	0.00/	0	
Bannatyne Health Club, Parc Ty Glas, Llanishen,	0.0%	0	0.0%	0	0.0%	0	0.0%	0	0.0%	0	0.0%	0	
Cardiff, CF14 5DU													
Caerphilly Town Centre	0.0%	0	0.0%	0	0.0%	0	0.0%	0	0.0%	0	0.0%	0	
Cardiff Gate Retail Park,	0.0%	0	0.0%	0	0.0%	0	0.0%	0	0.0%	0	0.0%	0	
Dering Road,													
Pontprennau, Cardiff,													
CF23 8NL													
Cardiff Lifestyle Shopping	0.0%	0	0.0%	0	0.0%	0	0.0%	0	0.0%	0	0.0%	0	
Park, Llanishen, Cardiff, CF14 5DY													
David Lloyd, Ipswich Road,	5.9%	9	7.9%	2	0.0%	0	8.1%	7	5.2%	0	0.0%	0	
Cardiff, CF23 9AQ	3.970	7	7.970	2	0.070	U	0.170	,	3.270	U	0.070	U	
David Lloyd, Llandarcy,	0.3%	0	0.0%	0	0.0%	0	0.0%	0	5.2%	0	0.0%	0	
Skewen, Neath, SA10													
6GZ													
Dragon Retail Park, Newport	0.0%	0	0.0%	0	0.0%	0	0.0%	0	0.0%	0	0.0%	0	
Road, Cardiff, CF23 9AD	0.00/		0.004		0.004		4 50/		0.004		0.004		
Eastern Leisure Centre,	0.8%	1	0.0%	0	0.0%	0	1.5%	1	0.0%	0	0.0%	0	
Llanrumney Avenue, Llanrumney, Cardiff, CF3													
4DN													
Halo Garw Valley Life	4.6%	7	0.0%	0	25.8%	7	0.0%	0	0.0%	0	0.0%	0	
Centre, Old Station Yard		,	0.070	0	20.070	,	0.070	0	0.070	Ü	3.370	•	
Pontycymmer, Bridgend,													
CF32 8ES													
Halo Maesteg Sports Centre,	0.0%	0	0.0%	0	0.0%	0	0.0%	0	0.0%	0	0.0%	0	
Old Forge Site Nant-y-Crynwydd,													

	Tota	l	Zone 1		Zone 2		Zone	3	Zone 4	4	Zone 5	
Maesteg, CF34 9EB												
JD Gyms, Llanishen Retail	22.1%	34	0.0%	0	0.0%	0	39.2%	34	0.0%	0	0.0%	0
Park, Cardiff, CF14 5DU												
Llanishen Leisure Centre,	0.0%	0	0.0%	0	0.0%	0	0.0%	0	0.0%	0	0.0%	0
Ty-Glas Avenue,												
Llanishen, Cardiff, CF14												
5EB												
Maindy Centre, Crown Way,	0.8%	1	0.0%	0	0.0%	0	1.5%	1	0.0%	0	0.0%	0
Cardiff, CF14 3AJ												
Neath Town Centre	0.0%	0	0.0%	0	0.0%	0	0.0%	0	0.0%	0	0.0%	0
Nottage Village Centre	0.0%	0	0.0%	0	0.0%	0	0.0%	0	0.0%	0	0.0%	0
Pembroke Dock Town	0.0%	0	0.0%	0	0.0%	0	0.0%	0	0.0%	0	0.0%	0
Centre												
Pontypridd Town Centre	0.0%	0	0.0%	0	0.0%	0	0.0%	0	0.0%	0	0.0%	0
Port Talbot Town Centre	0.0%	0	0.0%	0	0.0%	0	0.0%	0	0.0%	0	0.0%	0
Porthcawl Town Centre	0.3%	0	0.0%	0	1.7%	0	0.0%	0	0.0%	0	0.0%	0
Pure Gym, Western Avenue	0.8%	1	0.0%	0	0.0%	0	1.5%	1	0.0%	0	0.0%	0
Retail Park, Cardiff, CF14												
3AT	4.40/	7	0.0%	0	0.00/	0	7.8%	7	0.00/	0	0.00/	0
Quest Fitness Club,	4.4%	7	0.0%	0	0.0%	0	7.8%	7	0.0%	0	0.0%	0
Crossways Business Park,												
Caerphilly, CF83 3NL Rhondda Sports Centre,	0.0%	0	0.0%	0	0.0%	0	0.0%	0	0.0%	0	0.0%	0
Geligaled Park, Tyntyla	0.0%	U	0.070	U	0.070	U	0.070	U	0.070	U	0.070	U
Road, Ystrad, CF41 7SY												
Ross on Wye Town Centre	0.0%	0	0.0%	0	0.0%	0	0.0%	0	0.0%	0	0.0%	0
Seager Retail Park, Newport	0.0%	0	0.0%	0	0.0%	0	0.0%	0	0.0%	0	0.0%	0
Road, Cardiff, CF23 9AA	0.070	O	0.070	Ü	0.070	U	0.070	U	0.070	U	0.070	U
Swansea City Centre	0.0%	0	0.0%	0	0.0%	0	0.0%	0	0.0%	0	0.0%	0
Swansea Enterprise Park,	0.0%	0	0.0%	0	0.0%	0	0.0%	0	0.0%	0	0.0%	0
Llansamlet, Swansea, SA7	0.070	Ü	0.070	Ü	0.070	0	0.070	Ü	0.070	·	0.070	0
9RG												
The Avenue Retail Park,	0.0%	0	0.0%	0	0.0%	0	0.0%	0	0.0%	0	0.0%	0
Newport Road, Cardiff,												
CF23 9AE												
Others												
Other	0.0%	0	0.0%	0	0.0%	0	0.0%	0	0.0%	0	0.0%	0
Abroad	0.0%	0	0.0%	0	0.0%	0	0.0%	0	0.0%	0	0.0%	0
(Don't know / can't	0.0%	0	0.0%	0	0.0%	0	0.0%	0	0.0%	0	0.0%	0
remember)												
(Don't do this type of	0.0%	0	0.0%	0	0.0%	0	0.0%	0	0.0%	0	0.0%	0
activity)												
Weighted base:		154		19		27		87		9		11
Sample:		124		22		21		23		28		30
		121						23		20		50

Weighted:					101	1 110	caus i	lai	mmg			
	Total		Zone 1	1	Zone	2	Zone	3	Zone	4	Zone	5
Q31 Which centre / fac Asked to those who v				_								
Zone 1		2										
Barry Town Centre	0.1%	0	1.0%	0	0.0%	0	0.0%	0	0.0%	0	0.0%	0
Briscombe Retail Park,	0.0%	0	0.0%	0	0.0%	0	0.0%	0	0.0%	0	0.0%	0
Barry, CF63 2QW	0.00/	0	0.00/	0	0.00/	0	0.00/	0	0.00/	0	0.00/	0
Culverhouse Cross / Brooklands Retail Park, Cardiff, CF5 6YZ	0.0%	0	0.0%	0	0.0%	0	0.0%	0	0.0%	0	0.0%	0
Llancarfan Community Cinema, Llancarfan,	0.0%	0	0.0%	0	0.0%	0	0.0%	0	0.0%	0	0.0%	0
Barry, CF62 3AD Memo Arts Centre,	0.2%	1	1.7%	1	0.0%	0	0.0%	0	0.0%	0	0.0%	0
Gladstone Road, Barry, CF62 8NA	0.270	•	11,70	•	0.070	Ü	0.070		0.070	Ü	0.070	Ü
Rhoose Village Centre	0.0%	0	0.0%	0	0.0%	0	0.0%	0	0.0%	0	0.0%	0
Ty Verlon Industrial Estate, Cardiff Road, Barry, CF6 2BE		0	0.0%	0	0.0%	0	0.0%	0	0.0%	0	0.0%	0
Waterfront Retail Park, Hee	ol 0.0%	0	0.0%	0	0.0%	0	0.0%	0	0.0%	0	0.0%	0
Ceiniog, Barry, CF63 4B	A											
Zone 2 Bridgend Designer Outlet, Derwen, Bridgend, CF32	0.0%	0	0.0%	0	0.0%	0	0.0%	0	0.0%	0	0.0%	0
9SU Bridgend Retail Park, Cowbridge Road,	0.0%	0	0.0%	0	0.0%	0	0.0%	0	0.0%	0	0.0%	0
Bridgend, CF31 3XX												
Bridgend Town Centre	0.0%	0	0.0%	0	0.0%	0	0.0%	0	0.0%	0	0.0%	0
Ewenny Village Centre Odeon, The Pines, McArthu	0.0% ar 19.9%	0 49	0.0% 24.9%	0 7	0.0% 63.3%	0 26	0.0% 4.8%	0 7	0.0% 51.0%	0 5	0.0% 15.0%	0
Glen Retail Park, Bridgend, CF32 9ST	II 19.9%	49	24.9%	,	03.3%	20	4.6%	/	31.0%	3	13.0%	3
Parc Plaza Retail Park, Waterton Road, Bridgend CF31 3XX	0.0%	0	0.0%	0	0.0%	0	0.0%	0	0.0%	0	0.0%	0
Picton Court Retail Park, Bridgend, CF31 3XX	0.0%	0	0.0%	0	0.0%	0	0.0%	0	0.0%	0	0.0%	0
Pencoed Town Centre	0.0%	0	0.0%	0	0.0%	0	0.0%	0	0.0%	0	0.0%	0
Pontyclun Town Centre Sony Theatre, Cowbridge	0.0% 0.0%	0	0.0% 0.0%	0	0.0% 0.0%	0	0.0% 0.0%	0	0.0% 0.0%	0	0.0% 0.0%	0
Road, Bridgend, CF31 3DA	0.0%	U	0.0%	U	0.070	U	0.070	U	0.0%	U	0.0%	U
Waterton Retail Park, Waterton Road, Bridgeno CF31 3TN	0.0%	0	0.0%	0	0.0%	0	0.0%	0	0.0%	0	0.0%	0
Zone 3	0.10/	0	1.00/	0	0.00/	0	0.00/	0	0.00/	0	0.00/	0
Capital Retail Park, Leckwith Road, Cardiff, CF11 8AU	0.1%	0	1.0%	0	0.0%	0	0.0%	0	0.0%	0	0.0%	0
Cardiff Bay Retail Park, Cardiff, CF11 0JR	3.2%	8	1.7%	1	0.0%	0	5.0%	7	0.0%	0	1.2%	0
Cardiff City Centre	0.5%	1	0.0%	0	0.0%	0	0.0%	0	0.0%	0	5.8%	1
Chapter Arts Centre, Marke Road, Cardiff, CF5 1QE	et 1.7%	4	0.0%	0	0.0%	0	2.7%	4	0.9%	0	0.7%	0
Cineworld, Mary Ann Stree Cardiff, CF10 2EN		8	1.7%	1	0.0%	0	4.8%	7	4.5%	0	2.4%	1
City Link Retail Park, Cardiff, CF24 1PQ	0.0%	0	0.0%	0	0.0%	0	0.0%	0	0.0%	0	0.0%	0
Everyman Cinema, Mermai Quay, Cardiff, CF10 5BZ		33	8.4%	3	4.0%	2	14.5%	21	10.6%	1	29.6%	7
Insole Court, Fairwater Road, Cardiff, CF5 2LN	0.5%	1	0.0%	0	0.0%	0	0.9%	1	0.0%	0	0.0%	0
Llantrisant Town Centre Odeon, Hemingway Road, Cardiff Bay, Cardiff, CF 4JY	0.0% 25.0%	0 62	0.0% 46.1%	0 14	0.0% 6.3%	0 3	0.0% 25.7%	0 37	0.0% 20.7%	0 2	0.0% 28.5%	0 7
Radyr Local Centre, Cardif	f 0.0%	0	0.0%	0	0.0%	0	0.0%	0	0.0%	0	0.0%	0
Showcase Cinema, Heol Yr Odyn, Treforest Industria Estate, Nantgarw, Cardifi	16.0% l	39	1.0%	0	10.3%	4	23.9%	34	4.5%	0	2.5%	1
CF15 7QX Talbot Green Shopping Par	k, 0.0%	0	0.0%	0	0.0%	0	0.0%	0	0.0%	0	0.0%	0

Weighted:					101	LINE	exus .	Piai	mmg	<u> </u>			Fe
	Tota	l	Zone	1	Zone	2	Zone	3	Zone	4	Zone 5	5	
Talbot Green, Pontyclun, CF72 8LW													
Talbot Green Town Centre Vue Cinema, Stadium Plaza,	0.0% 11.6%	0 29	0.0% 7.7%	0	0.0% 14.1%	0 6	0.0% 13.1%	0 19	0.0% 0.0%	0	0.0% 8.3%	0 2	
Wood Street, Cardiff, CF10 1LA	11.070	2)	7.770	2	14.170	U	13.170	1)	0.070	O	0.570	2	
Zone 4													
Cowbridge Town Centre Llandow Trading Estate, Llandow, Cowbridge,	0.0% 0.0%	0	0.0% 0.0%	0	0.0% 0.0%	0	0.0% 0.0%	0	0.0% 0.0%	0	0.0% 0.0%	0	
CF71 7PB Llantwit Major Town Centre	0.0%	0	0.0%	0	0.0%	0	0.0%	0	0.0%	0	0.0%	0	
MOD, St Athan, CF62 4JD	0.0%	0	0.0%	0	0.0%	0	0.0%	0	1.5%	0	0.0%	0	
St Athan Village Centre Zone 5	0.0%	0	0.0%	0	0.0%	0	0.0%	0	0.9%	0	0.0%	0	
Penarth Town Centre	0.0%	0	0.0%	0	0.0%	0	0.0%	0	0.0%	0	0.0%	0	
Snowcat Cinema, The Esplanade, Penarth, CF64 3AU	0.2%	0	0.0%	0	0.0%	0	0.0%	0	0.0%	0	2.1%	0	
Outside Survey Area													
Caerphilly Town Centre Cardiff Gate Retail Park, Dering Road,	0.0% 0.0%	0	0.0% 0.0%	0	0.0% 0.0%	0	0.0% 0.0%	0	0.0% 0.0%	0	0.0% 0.0%	0	
Pontprennau, Cardiff, CF23 8NL													
Cardiff Lifestyle Shopping Park, Llanishen, Cardiff, CF14 5DY	0.0%	0	0.0%	0	0.0%	0	0.0%	0	0.0%	0	0.0%	0	
Dragon Retail Park, Newport Road, Cardiff, CF23 9AD	0.2%	0	0.0%	0	0.0%	0	0.0%	0	4.5%	0	0.0%	0	
Maxime Cinema, High Street, Blackwood, NP12 1AH	2.7%	7	0.0%	0	0.0%	0	4.8%	7	0.0%	0	0.0%	0	
Neath Town Centre	0.0%	0	0.0%	0	0.0%	0	0.0%	0	0.0%	0	0.0%	0	
Nottage Village Centre	0.0%	0	0.0%	0	0.0%	0	0.0%	0	0.0%	0	0.0%	0	
Odeon, Parc Tawe Retail Park, Quay Parade, Swansea, SA1 2BA	0.3%	1	0.0%	0	2.0%	1	0.0%	0	0.0%	0	0.0%	0	
Pembroke Dock Town Centre	0.0%	0	0.0%	0	0.0%	0	0.0%	0	0.0%	0	0.0%	0	
Pontypridd Town Centre	0.0%	0	0.0%	0	0.0%	0	0.0%	0	0.9%	0	0.0%	0	
Port Talbot Town Centre	0.0%	0	0.0%	0	0.0%	0	0.0%	0	0.0%	0	0.0%	0	
Porthcawl Town Centre Reel Cinema, Princess Margaret Way, Hollywood Park, Port Talbot, SA12 6QW	0.0% 0.0%	0	0.0% 0.0%	0	0.0% 0.0%	0	0.0% 0.0%	0	0.0% 0.0%	0	0.0% 0.0%	0	
Ross on Wye Town Centre	0.0%	0	0.0%	0	0.0%	0	0.0%	0	0.0%	0	0.0%	0	
Seager Retail Park, Newport Road, Cardiff, CF23 9AA	0.0%	0	0.0%	0	0.0%	0	0.0%	0	0.0%	0	0.0%	0	
Swansea City Centre Swansea Enterprise Park, Llansamlet, Swansea, SA7 9RG	0.0% 0.0%	0	0.0% 0.0%	0	0.0% 0.0%	0	0.0% 0.0%	0	0.0% 0.0%	0	0.0% 0.0%	0	
The Avenue Retail Park, Newport Road, Cardiff, CF23 9AE	0.0%	0	0.0%	0	0.0%	0	0.0%	0	0.0%	0	0.0%	0	
Vue Cinema, Merthyr Tydfil Leisure Village, Merthyr Tydfil, CF48 1UT Others	1.0%	2	5.0%	2	0.0%	0	0.0%	0	0.0%	0	3.9%	1	
Other	0.0%	0	0.0%	0	0.0%	0	0.0%	0	0.0%	0	0.0%	0	
Abroad	0.0%	0	0.0%	0	0.0%	0	0.0%	0	0.0%	0	0.0%	0	
(Don't know / can't remember)	0.0%	0	0.0%	0	0.0%	0	0.0%	0	0.0%	0	0.0%	0	
(Don't do this type of activity)	0.0%	0	0.0%	0	0.0%	0	0.0%	0	0.0%	0	0.0%	0	
Weighted base: Sample:		247 185		30 34		41 33		142 34		10 34		23 50	

Zone 2 Zone 3 **Total** Zone 1 Zone 4 Zone 5 Q32 Which centre / facility did you last visit to go to a restaurant? Asked to those who visit 'Restaurants' at Q29 AND Excl. Nulls & SFT Zone 1 Academy 297, Hood Road, 0.0% 0.0% 0.0% 0.0% 0 0.0% 0 0.0% 0 Barry, CF62 5QU Alium, Hood Road, Barry, 0.3% 2.1% 1 0.0% 0 0.0% 0 0.0% 0 0.0% 0 CF62 5BE Aubrey Arms, Swansea 0.1% 1.1% 0.0% 0.0% 0 0.0% 0.0% 0 0 0 Road, Bonvilston, CF5 6TO Barry Town Centre 3.3% 11 23.8% 0.0% 0.0% 1.1% 0.0% Bay 5 Coffee House, 0 0.3% 2.1% 0 0.0% 0 0.0% 0 0.0% 1 1 0.0% Promenade, Barry, CF62 Beefeater Walston Castle, 0.0% 0.0% 0 0.0% 0 0.0% 0 0.0% 0 0.0% 0 Port Road, Nant Isaf, Wenvoe, CF5 6DD Blue Anchor Inn, Fontygary 0.1% 0.6% 0 0.0% 0 0.0% 0 0.0% 0 0.0% 0 Road, East Aberthaw, CF62 3DD Bonvilston Village Centre, 0.0% 0 0.0% 0 0.0% 0 0.0% 0 0.0% 0 0.0% 0 CF5 6TR Brewers Fayre, Triangle Site, 0.2% 0.0% 0 0.0% 0 0.0% 0 0.5% 0 1 1.1% 1 Ffordd Y Mileniwm, Barry, CF62 5QN Brynhill Barry Golf Club, 0.0% 0 0.0% 0 0.0% 0 0.0% 0 0.0% 0 0.0% 0 Port Road East, Barry, CF62 8PN Cherry Orchard, Barry Road, 0.0% 0 0.0% 0 0.0% 0 0.0% 0 0.0% 0 0.0% 0 Barry, CF62 8EH East Aberthaw Village 0.1% 0 0.6% 0 0.0% 0 0.0% 0 0.0% 0 0.5% 0 Centre, CF62 3DD King William IV, Bridge 0.0% 0 0.0% 0 0.0% 0 0.0% 0 0.0% 0 0.0% 0 Street, Barry, CF63 1LD Penmark Village Centre, 0.1% 1.1% 0.0% 0 0.0% 0 0.0% 0 0.0% 0 CF62 3BP Raj Kinara, Fontygary Road, 0 0.1% 1.1% 0.0% 0 0.0% 0 0.0% 0 0.0% 1 1 Rhoose, Barry, CF62 3DS Rhoose Village Centre 0.3% 2.3% 0.0% 0.0% 0.0% 0.0% St Fagans Village Centre, 0 0 0.0% 0 0.0% 0.0% 0 0.0% 0 0.0% 0 0.0% CF5 6DU The Beech Tree, Old Port 0.0% 0 0.0% 0 0.0% 0 0.0% 0 0.0% 0 0.0% 0 Road, Wenvoe, CF5 6XN The Highwayman Inn, Port 0.0% 0.0% 0 0.0% 0.0% 0 0.0% 0 0.0% 0 Road, Nurston, Rhoose, Barry, CF62 3BH The Six Bells, Penmark, 0.1% 0.0% 0.0% 0.0% 0 1.9% 0.0% 0 Rhoose, Barry, CF62 3BP 0.0% 0 0.0% 0 0 The Wenvoe Arms, Old Port 0.0% 0 0 0.0% 0.0% 0 0.0% Road, Wenvoe, CF5 6AN Toby Carvery, Port Road 0.1% 0 0.6% 0 0.0% 0 0.0% 0 0.0% 0 0.0% 0 West, Barry, CF62 3BA Tynewydd, Tynewydd Road, 0.0% 0 0.0% 0 0.0% 0 0.0% 0 0.0% 0 0.0% 0 Barry, CF62 8BB Wenvoe Village Centre, CF5 0.0% 0 0.0% 0 0.0% 0 0.0% 0 0.0% 0 0.5% 0 6AG Whitmore and Jackson, 0.3% 2.1% 0.0% 0.0% 0 0.0% 0.0% 0 Friars Road, Barry, CF62 Zone 2 Aberkenfig Village Centre, 0.0% 0.0% 0.0% 0.0% 0.2% 1.5% 0 CF32 9BA Brackla Local Centre, 0.0% 0 0.0% 0 0.0% 0 0.0% 0 0.0% 0.0% 0 0 Bridgend, CF31 2LL Bridgend Town Centre 4.1% 14 0.0% 0 25.0% 14 0.0% 3.3% 0.0% 0 Cherry Laurel, Kingsway, 0.0% 0 0.0% 0 0.0% 0 0.0% 0 0.5% 0 0.0% 0 Bridgend Industrial Estate, Bridgend, CF31 3RY Coychurch Village Centre, 0.0% 0.0% 0.0% 0.0% 0.0% 0.0% 0 0 0 0 CF35 5HD Designer Outlet Bridgend, 0.1% 0 0.0% 0 0.9% 0 0.0% 0 0.0% 0 0.0% 0 Derwen, Bridgend, CF32

Weighted:					for	Ne	exus l	Plar	nning					February
	Total	l	Zone	1	Zone 2		Zone	3	Zone 4		Zone 5	5		
Ewenny Village Centre Golden Mile Inn, Corntown Road, Corntown,	0.0% 0.9%	0	0.0% 0.0%	0	0.0% 5.4%	0	0.0% 0.0%	0	0.0% 0.5%	0	0.0% 0.0%	0		
Bridgend, CF35 5BA Heronston Hotel & Leisure Club, Ewenny Road,	0.0%	0	0.0%	0	0.0%	0	0.0%	0	0.5%	0	0.0%	0		
Bridgend, CF35 5AW Frolics, Beach Road, Southerndown, Bridgend, CF32 0RP	0.5%	2	0.0%	0	3.0%	2	0.0%	0	0.0%	0	0.0%	0		
Great House Hotel, High Street, Laleston, CF32 0HP	0.2%	1	0.0%	0	1.5%	1	0.0%	0	0.0%	0	0.0%	0		
Harvester, Sarn Retail Park, New Street, Bridgend, CF32 9SH	0.4%	1	0.0%	0	0.0%	0	0.7%	1	0.0%	0	0.0%	0		
Ogmore-by-Sea Village Centre, CF32 0QP	0.0%	0	0.0%	0	0.0%	0	0.0%	0	0.0%	0	0.5%	0		
Pheasant, Church Road, Pen-y-fai, Bridgend, CF31 4LY	0.4%	1	0.0%	0	2.4%	1	0.0%	0	0.0%	0	0.0%	0		
Old Mill, Felindre Road, Pencoed, CF35 5HU	0.0%	0	0.0%	0	0.0%	0	0.0%	0	0.9%	0	0.0%	0		
Pencoed Rugby Football Club, Felindre Road, Pencoed, Bridgend, CF35 5PB	0.0%	0	0.0%	0	0.0%	0	0.0%	0	0.0%	0	0.0%	0		
Pencoed Town Centre Poco Poco, Elder Street,	1.3% 0.1%	4	0.0% 0.0%	0	5.4% 0.9%	3	0.7% 0.0%	1 0	0.5% 0.0%	0	0.0% 0.0%	0		
Bridgend, CF31 1AF														
Pontyclun Town Centre Red Dragon, High View, Litchard Hill, Litchard, CF31 1QJ	0.7% 0.0%	0	0.0% 0.0%	0	3.0% 0.0%	2	0.0% 0.0%	0	0.9% 0.0%	0	1.9% 0.0%	1		
Southerndown Village Centre, CF32 0RW	0.0%	0	0.0%	0	0.0%	0	0.0%	0	0.9%	0	0.0%	0		
The Black Rabbit, Wind Street, Laleston, CF32 0HS	0.2%	1	0.0%	0	1.5%	1	0.0%	0	0.0%	0	0.0%	0		
The Fox, Ewenny Road, Saint Brides Major, CF32 0SA	0.0%	0	0.0%	0	0.0%	0	0.0%	0	0.0%	0	0.0%	0		
The Star Inn, Treoes,	0.0%	0	0.0%	0	0.0%	0	0.0%	0	0.0%	0	0.0%	0		
Bridgend, CF35 5DH The Watermill, Ogmore Road, Ogmore-by-Sea, CF32 0OP	0.2%	1	0.0%	0	1.5%	1	0.0%	0	0.0%	0	0.0%	0		
The West House, West House Road, Bridgend, CF31 4RJ	0.0%	0	0.0%	0	0.0%	0	0.0%	0	0.0%	0	0.0%	0		
Toby Carvery, Bridgend Industrial Estate, South Road, Bridgend, CF31 3UL	0.6%	2	0.0%	0	3.9%	2	0.0%	0	0.0%	0	0.0%	0		
Tonyrefail Rugby Football Club, High Street, Tonyrefail, CF39 8PH	0.0%	0	0.0%	0	0.0%	0	0.0%	0	0.0%	0	0.0%	0		
Waterton Industrial Estate, Crack Hill, Bridgend, CF31 3PJ	0.1%	0	0.0%	0	0.0%	0	0.0%	0	1.9%	0	0.0%	0		
Zone 3 Bill's, Stuart Street, Cardiff,	0.2%	1	0.0%	0	1.5%	1	0.0%	0	0.0%	0	0.0%	0		
CF10 5BW Calabrisella, Cowbridge	0.4%	1	0.0%	0	0.0%	0	0.7%	1	0.0%	0	0.0%	0		
Road East, Pontcanna, Cardiff, CF11 9ND Cardiff Bay Local Centre,	4.7%	16	3.3%	2	0.0%	0	7.0%	14	0.0%	0	3.0%	1		
Cardiff, CF10 5BZ Cardiff Bay Retail Park, Cardiff, CF11 0JR	0.8%	3	0.0%	0	1.5%	1	0.7%	1	0.0%	0	1.9%	1		
Cardiff City Centre Cardiff West End Social Club, Cowbridge Road West, Cardiff, CF5 5BY	45.6% 0.0%	158 0	30.6% 0.0%	14 0	18.9% 0.0%	10 0	62.0% 0.0%	122 0	20.3% 0.0%	3	24.0% 0.0%	7 0		

Weighted:					for	Ne	xus P	lar	ning			
	Total		Zone 1		Zone 2		Zone 3		Zone 4		Zone 5	
Cathedral Road Local	0.1%	0	0.0%	0	0.0%	0	0.0%	0	0.0%	0	0.9%	0
Centre, Cardiff, CF11 9LL Church Village Centre, CF38	0.6%	2	0.0%	0	0.0%	0	1.1%	2	0.0%	0	0.0%	0
1PY Coopers Carvery, Cowbridge Road West, Cardiff, CF5 5TF	0.0%	0	0.0%	0	0.0%	0	0.0%	0	0.0%	0	0.0%	0
Cosy Club, Mermaid Quay, Cardiff, CF10 5BZ	0.1%	0	0.0%	0	0.0%	0	0.0%	0	0.0%	0	0.9%	0
Creigiau Village Centre, CF15 9NL	0.0%	0	0.0%	0	0.0%	0	0.0%	0	0.0%	0	0.0%	0
Culverhouse Cross, Cardiff, CF5 4UG	0.4%	1	0.0%	0	0.0%	0	0.7%	1	0.0%	0	0.0%	0
Deli Fuego, City Road, Cardiff, CF24 3BN	0.4%	1	0.0%	0	0.0%	0	0.7%	1	0.0%	0	0.0%	0
Elgano Italian Restaurant, Cathedral Road, Pontcanna, Cardiff, CF11	0.4%	1	0.0%	0	0.0%	0	0.7%	1	0.0%	0	0.0%	0
Ely Local Centre, Cardiff, CF5 4LL	0.0%	0	0.0%	0	0.0%	0	0.0%	0	0.0%	0	0.0%	0
Fairwater Conservative Club, Ely Road, Cardiff, CF5 2BY	0.0%	0	0.0%	0	0.0%	0	0.0%	0	0.0%	0	0.0%	0
Fairwater, St Fagans Road, Cardiff, CF5 3AH	0.0%	0	0.0%	0	0.0%	0	0.0%	0	0.0%	0	0.0%	0
Fox & Hounds, Old Church Road, Cardiff, CF14 1AD	0.0%	0	0.0%	0	0.0%	0	0.0%	0	0.0%	0	0.0%	0
Frankie & Benny's, Heol Yr Odyn, Parc Nantgarw, Nantgarw, Cardiff, CF15 7QX	0.4%	1	0.0%	0	0.0%	0	0.7%	1	0.0%	0	0.0%	0
Grangetown Local Centre, Cardiff, CF11 8AG	0.0%	0	0.0%	0	0.0%	0	0.0%	0	0.0%	0	0.0%	0
Harvester, Dunleavy Drive, Penarth, CF11 0SN	0.1%	0	0.6%	0	0.0%	0	0.0%	0	0.0%	0	0.0%	0
Hawthorn Inn, Cardiff Road, Hawthorn, Pontypridd, CF37 5AG	0.0%	0	0.0%	0	0.0%	0	0.0%	0	0.0%	0	0.0%	0
IHG Hotel, Havannah Street, Cardiff, CF10 5SD	0.1%	0	0.0%	0	0.0%	0	0.0%	0	0.0%	0	0.9%	0
Lake Spice, Lake Road West, Cardiff, CF23 5PG	0.4%	1	0.0%	0	0.0%	0	0.7%	1	0.0%	0	0.0%	0
Llandaff Local Centre, Cardiff, CF5 2LA	2.0%	7	0.0%	0	0.0%	0	3.6%	7	0.0%	0	0.0%	0
Llantrisant Town Centre Llantwit Fardre Rugby Football Club, The Parade, Church Village, CF38 1BU	1.7% 0.0%	6	0.0% 0.0%	0	0.0% 0.0%	0	2.9% 0.0%	6	0.0% 0.0%	0	0.0% 0.0%	0
Maltsters Arms Hotel, Cardiff Road, Cardiff, CF5 2DS	0.0%	0	0.0%	0	0.0%	0	0.0%	0	0.0%	0	0.0%	0
Nook, Cowbridge Road East, Cardiff, CF5 1BE	0.3%	1	2.1%	1	0.0%	0	0.0%	0	0.0%	0	0.0%	0
Otley Brewpub & Kitchen, Forest Road, Treforest, CF37 1SY	0.0%	0	0.0%	0	0.0%	0	0.0%	0	0.0%	0	0.0%	0
Pontcanna Local Centre, Cardiff, CF11 9EG	0.4%	1	0.0%	0	0.0%	0	0.7%	1	0.0%	0	0.0%	0
Radyr Local Centre, Cardiff	0.0% 0.0%	0	0.0% 0.0%	0	0.0% 0.0%	0	0.0% 0.0%	0	0.0% 0.0%	0	0.0% 0.0%	0
Sand Martin, Ffordd Fred Keenor, Cardiff, CF11 8ER												
Ship Inn, Crown Hill, Llantwit Fardre, Efail Isaf, Pontypridd, CF38 1BH	0.4%	1	0.0%	0	0.0%	0	0.7%	1	0.0%	0	0.0%	0
Sopra 73, Merthyr Road, Cardiff, CF14 1DD	0.4%	1	0.0%	0	0.0%	0	0.7%	1	0.0%	0	0.0%	0
Taff's Well Village Centre, CF15 7PL	0.0%	0	0.0%	0	0.0%	0	0.0%	0	0.0%	0	0.0%	0
Talbot Green Town Centre TGI Fridays, City Link Retail Park, Newport	1.0% 0.4%	3 2	3.2% 3.2%	2	0.9% 0.0%	0	0.7% 0.0%	1 0	0.5% 0.0%	0	0.0% 0.0%	0

Weighted:					for	Ne	exus P	lar	nning				
	Total		Zone 1		Zone 2		Zone 3		Zone 4		Zone 5		
Road, Cardiff, CF24 1PQ													
The Castell Mynach, Groesfaen, Llantrisant Road, Pontyclun, CF72 8PN	0.2%	1	0.0%	0	1.5%	1	0.0%	0	0.0%	0	0.0%	0	
The Great Western, St Mary	0.0%	0	0.0%	0	0.0%	0	0.0%	0	0.0%	0	0.0%	0	
Street, Cardiff, CF10 1FA The Lansdowne Pub, Beda	0.0%	0	0.0%	0	0.0%	0	0.0%	0	0.0%	0	0.0%	0	
Road, Cardiff, CF5 1LX The Longbow Beefeater, Magden Park, Gwaun Elai, CF72 8XL	0.5%	2	0.0%	0	3.0%	2	0.0%	0	0.0%	0	0.0%	0	
The New Penny Farthing, Cardiff Road, Llantrisant, CF72 8DG	0.6%	2	0.0%	0	0.0%	0	1.1%	2	0.0%	0	0.0%	0	
The Red Dragon Centre, Hemingway Road, Cardiff, CF10 4JY	0.1%	0	0.0%	0	0.0%	0	0.0%	0	2.9%	0	0.0%	0	
Three Elms Hotel, Merthyr Road, Cardiff, CF14 1JE	0.4%	1	0.0%	0	0.0%	0	0.7%	1	0.0%	0	0.0%	0	
Three Horse Shoes, Merthyr Road, Gabalfa, Cardiff, CF14 1DL	0.0%	0	0.0%	0	0.0%	0	0.0%	0	0.0%	0	0.0%	0	
Treforest Industrial Estate, Cardiff, CF15 7QT	0.0%	0	0.0%	0	0.0%	0	0.0%	0	0.0%	0	0.0%	0	
Whitchurch Village Centre, Cardiff, CF14 1DB Zone 4	0.0%	0	0.0%	0	0.0%	0	0.0%	0	0.0%	0	0.0%	0	
Aberthin Village Centre, CF71 7HB	0.0%	0	0.0%	0	0.0%	0	0.0%	0	0.5%	0	0.0%	0	
Boverton Village Centre, CF61 1TY	0.0%	0	0.0%	0	0.0%	0	0.0%	0	0.0%	0	0.0%	0	
Colwinston Village Centre, CF71 7NL	0.2%	1	0.0%	0	0.0%	0	0.0%	0	3.3%	1	0.0%	0	
Cowbridge Town Centre	4.1%	14	1.2%	1	7.4%	4	2.3%	4	30.1%	5	0.5%	0	
Fredwell, A48, Cowbridge, CF71 7GX	0.0%	0	0.0%	0	0.0%	0	0.0%	0	0.5%	0	0.0%	0	
Llantwit Major Town Centre	0.9%	3	1.1%	1	0.0%	0	0.0%	0	16.3%	3	0.0%	0	
St Athan Village Centre St Hilary Village Centre,	0.2% 0.1%	1	1.1% 0.6%	1 0	0.0% 0.0%	0	0.0% 0.0%	0	0.5% 0.0%	0	0.0% 0.0%	0	
CF71 7DP The Bear Hotel, High Street,	0.2%	1	0.0%	0	1.5%	1	0.0%	0	0.0%	0	0.0%	0	
Cowbridge, CF71 7AF The Blacksmiths Arms, Tyle House Close, Llanmaes, Llantwit Major, CF61 2XR	0.0%	0	0.0%	0	0.0%	0	0.0%	0	0.0%	0	0.0%	0	
The Farmers Arms, Cowbridge oad, Aberthin, Cowbridge, CF71 7LE	0.1%	0	0.0%	0	0.9%	0	0.0%	0	0.0%	0	0.0%	0	
The Old Swan Inn, Church Street, Llantwit Major, CF61 1SB	0.0%	0	0.0%	0	0.0%	0	0.0%	0	0.0%	0	0.0%	0	
The Three Horseshoes, Rectory Road, St Athan, CF62 4PF	0.0%	0	0.0%	0	0.0%	0	0.0%	0	0.0%	0	0.0%	0	
The Yard Pizzeria, High Street, Cowbridge, CF71 7AF	0.0%	0	0.0%	0	0.0%	0	0.0%	0	0.5%	0	0.0%	0	
Topstak, Vale Business Park, Llandow, Cowbridge, CF71 7PF	0.1%	0	0.0%	0	0.0%	0	0.0%	0	1.1%	0	0.0%	0	
Victoria Inn, Orchard Close, Sigingstone, Cowbridge, CF71 7LP	0.0%	0	0.0%	0	0.0%	0	0.0%	0	0.5%	0	0.0%	0	
Wick Village Centre, CF71 7QB Zone 5	0.1%	1	1.1%	1	0.0%	0	0.0%	0	0.0%	0	0.0%	0	
Cogan Coronation Club & Institute, Hewell Street, Penarth, CF64 2JZ	0.0%	0	0.0%	0	0.0%	0	0.0%	0	0.0%	0	0.0%	0	
Courts, Penarth Road, Llandough, Penarth, CF64 1ND	0.2%	1	0.0%	0	0.0%	0	0.0%	0	0.0%	0	2.4%	1	

Weighted:					for	Ne	xus P	lar	nning				
	Total		Zone 1		Zone 2		Zone 3		Zone 4		Zone 5	5	
Custom House, Paget Road,	0.1%	0	0.0%	0	0.0%	0	0.0%	0	0.0%	0	1.1%	0	
Cardiff, CF64 1TT Dinas Powys Town Centre,	0.1%	0	0.0%	0	0.0%	0	0.0%	0	0.0%	0	1.6%	0	
CF64 4AA Ego at The Schooner Inn, Lavernock Road, Lavernock, Penarth, CF64	0.9%	3	0.6%	0	0.0%	0	1.3%	3	0.0%	0	1.1%	0	
5UP Llandough Village Centre,	0.0%	0	0.0%	0	0.0%	0	0.0%	0	0.0%	0	0.0%	0	
CF64 2LT Penarth Rugby Football Club, Lavernock Road, Penarth, CF64 3QH	0.0%	0	0.0%	0	0.0%	0	0.0%	0	0.0%	0	0.0%	0	
Penarth Town Centre Penarth Yacht Club, The Esplanade, Penarth, CF64 3AU	6.5% 0.0%	23 0	10.3% 0.0%	5	0.0% 0.0%	0	0.0% 0.0%	0	5.7% 0.0%	1	55.1% 0.0%	17 0	
Star, Station Road, Dinas Powys, CF64 4DE	0.1%	0	0.6%	0	0.0%	0	0.0%	0	0.0%	0	0.0%	0	
Sully Constitutional Club, South Road, Sully, CF64 5SL	0.0%	0	0.0%	0	0.0%	0	0.0%	0	0.0%	0	0.0%	0	
Sully Village Centre, CF64 5TG	0.2%	1	1.2%	1	0.0%	0	0.0%	0	0.0%	0	0.0%	0	
Swanbridge Village Centre, CF64 5UG	0.0%	0	0.0%	0	0.0%	0	0.0%	0	0.0%	0	0.0%	0	
The Captains Wife, Beach Road, Swanbridge, Sully, CF64 5UG	0.1%	0	0.6%	0	0.0%	0	0.0%	0	0.0%	0	0.5%	0	
The Deck, Penarth Portway, Penarth, CF64 1TT	0.6%	2	0.0%	0	0.0%	0	1.1%	2	0.0%	0	0.0%	0	
The Sully Inn, Cog Road, Sully, CF64 5TD	0.1%	0	0.0%	0	0.0%	0	0.0%	0	0.0%	0	1.5%	0	
Three Horseshoes, Station Road, Dinas Powys, CF64 4DE	0.0%	0	0.0%	0	0.0%	0	0.0%	0	0.0%	0	0.0%	0	
Outside Survey Area Abercraf Village Centre, SA9 1XS	0.0%	0	0.0%	0	0.0%	0	0.0%	0	0.0%	0	0.0%	0	
Alfred's Bar & Grill, Market Street, Pontypridd, CF37 2ST	0.6%	2	0.0%	0	0.0%	0	1.1%	2	0.0%	0	0.0%	0	
Bistro 8, Park Terrace, Woodfieldside, Oakdale, Blackwood, NP12 0PN	0.7%	2	0.0%	0	4.6%	2	0.0%	0	0.0%	0	0.0%	0	
Bristol City Centre, BS1 1JQ	0.0%	0	0.0%	0	0.0%	0	0.0%	0	0.0%	0	0.0%	0	
Caerphilly Town Centre	1.0%	4	0.0%	0	0.0%	0	1.8%	4	0.0%	0	0.0%	0	
Central London / West End, WC2E 9JT Houghton Regis Town	0.2%	1 0	0.0%	0	0.0%	0	0.0%	0	3.4% 0.0%	0	0.0%	0	
Centre, LU5 5BJ McDonald's, Western	1.3%	4	0.0%	0	0.0%	0	2.3%	4	0.0%	0	0.0%	0	
Avenue, Cardiff, CF14 3AT													
Modo Italian, Whitchurch Road, Cardiff, CF14 3LZ	0.4%	1	0.0%	0	0.0%	0	0.7%	1	0.0%	0	0.0%	0	
Neath Town Centre	0.0%	0	0.0%	0	0.0%	0	0.0%	0	0.0%	0	0.0%	0	
Nottage Village Centre Pembroke Dock Town	0.0% 0.0%	0	0.0% 0.0%	0	0.0% 0.0%	0	0.0% 0.0%	0	0.0% 0.0%	0	0.0% 0.0%	0	
Centre Pontardawe Town Centre, SA8 4EB	0.4%	1	0.0%	0	0.0%	0	0.7%	1	0.0%	0	0.0%	0	
Pontypridd Town Centre	0.7%	3	0.0%	0	0.0%	0	1.3%	3	0.0%	0	0.0%	0	
Port Talbot Town Centre	0.0%	0	0.0%	0	0.0%	0	0.0%	0	0.0%	0	0.0%	0	
Porthcawl Town Centre	0.4%	1	0.0%	0	2.4%	1	0.0%	0	0.5%	0	0.0%	0	
Rafa Club, New Road, Porthcawl, CF36 5DN	0.0%	0	0.0%	0	0.0%	0	0.0%	0	0.0%	0	0.0%	0	
Ross on Wye Town Centre	0.0%	0	0.0%	0	0.0%	0	0.0%	0	0.0%	0	0.0%	0	
Swansea City Centre The Plough and Harrow, Oldway, Bishopston, Swansea, SA3 3DJ	0.0% 0.4%	0	0.0% 0.0%	0	0.0% 0.0%	0	0.0% 0.7%	0	0.0% 0.0%	0	0.0% 0.0%	0	
Others Other	0.0%	0	0.0%	0	0.0%	0	0.0%	0	0.0%	0	0.0%	0	

By Zone Wtd Filt Nulls & SFT [F] Weighted:

Vale of Glamorgan Household Survey for Nexus Planning

Page 126 February 2023

	Total	l	Zone 1	L	Zone 2	2	Zone	3	Zone 4		Zone 5	
Alexand	0.00/	0	0.00/	0	0.00/	0	0.00/	0	0.00/	0	0.00/	0
Abroad	0.0%	0	0.0%	0	0.0%	0	0.0%	0	0.0%	0	0.0%	0
(Don't know / can't remember)	0.0%	0	0.0%	0	0.0%	0	0.0%	0	0.0%	0	0.0%	0
(Don't do this type of activity)	0.0%	0	0.0%	0	0.0%	0	0.0%	0	0.0%	0	0.0%	0
Weighted base:		346		47		54		197		17		30
Sample:		346		69		59		63		69		86

Total Zone 1 Zone 2 Zone 3 Zone 4 Zone 5

Q33 Which centre / facility did you last visit to go to pubs, bars and nightclubs?

Zone 1												
Academy 297, Hood Road, Barry, CF62 5QU	0.3%	1	2.9%	1	0.0%	0	0.0%	0	0.0%	0	0.0%	
Alium, Hood Road, Barry, CF62 5BE	0.0%	0	0.0%	0	0.0%	0	0.0%	0	0.0%	0	0.0%	(
Aubrey Arms, Swansea Road, Bonvilston, CF5 6TQ	0.0%	0	0.0%	0	0.0%	0	0.0%	0	0.0%	0	0.0%	(
Barry Town Centre	7.4%	22	53.4%	19	0.0%	0	0.0%	0	10.0%	1	6.3%	
Bay 5 Coffee House, Promenade, Barry, CF62	0.0%	0	0.0%	0	0.0%	0	0.0%	0	0.0%	0	0.0%	(
5TJ Beefeater Walston Castle, Port Road, Nant Isaf, Wenvoe, CF5 6DD	0.2%	1	1.4%	1	0.0%	0	0.0%	0	0.0%	0	0.0%	(
Road, East Aberthaw, CF62 3DD	0.3%	1	0.0%	0	0.0%	0	0.0%	0	5.5%	1	0.0%	(
Bonvilston Village Centre, CF5 6TR	2.5%	8	0.0%	0	1.1%	0	4.0%	7	0.0%	0	0.0%	(
Brewers Fayre, Triangle Site, Ffordd Y Mileniwm, Barry, CF62 5QN	0.1%	0	0.8%	0	0.0%	0	0.0%	0	0.0%	0	0.0%	(
Brynhill Barry Golf Club, Port Road East, Barry, CF62 8PN	0.1%	0	0.0%	0	0.0%	0	0.0%	0	0.0%	0	0.6%	(
Cherry Orchard, Barry Road, Barry, CF62 8EH	0.1%	0	0.8%	0	0.0%	0	0.0%	0	0.0%	0	0.0%	(
East Aberthaw Village Centre, CF62 3DD	0.1%	0	0.8%	0	0.0%	0	0.0%	0	0.0%	0	0.0%	(
King William IV, Bridge Street, Barry, CF63 1LD	0.3%	1	2.9%	1	0.0%	0	0.0%	0	0.0%	0	0.0%	(
Penmark Village Centre, CF62 3BP	0.0%	0	0.0%	0	0.0%	0	0.0%	0	0.0%	0	0.0%	(
Raj Kinara, Fontygary Road, Rhoose, Barry, CF62 3DS	0.0%	0	0.0%	0	0.0%	0	0.0%	0	0.0%	0	0.0%	(
Rhoose Village Centre	0.9%	3	7.6%	3	0.0%	0	0.0%	0	0.0%	0	0.0%	(
St Fagans Village Centre, CF5 6DU	0.2%	1	1.4%	1	0.0%	0	0.0%	0	0.0%	0	0.0%	(
The Beech Tree, Old Port Road, Wenvoe, CF5 6XN	0.1%	0	0.8%	0	0.0%	0	0.0%	0	0.0%	0	0.0%	(
The Highwayman Inn, Port Road, Nurston, Rhoose, Barry, CF62 3BH	0.0%	0	0.0%	0	0.0%	0	0.0%	0	0.6%	0	0.0%	(
The Six Bells, Penmark, Rhoose, Barry, CF62 3BP	0.0%	0	0.0%	0	0.0%	0	0.0%	0	0.0%	0	0.0%	(
The Wenvoe Arms, Old Port Road, Wenvoe, CF5 6AN	0.3%	1	2.9%	1	0.0%	0	0.0%	0	0.0%	0	0.0%	(
Toby Carvery, Port Road West, Barry, CF62 3BA	0.1%	0	0.8%	0	0.0%	0	0.0%	0	0.0%	0	0.0%	(
Tynewydd, Tynewydd Road, Barry, CF62 8BB	0.1%	0	0.8%	0	0.0%	0	0.0%	0	0.0%	0	0.0%	(
Wenvoe Village Centre, CF5 6AG	0.0%	0	0.0%	0	0.0%	0	0.0%	0	0.0%	0	0.0%	(
Whitmore and Jackson, Friars Road, Barry, CF62 5TJ	0.0%	0	0.0%	0	0.0%	0	0.0%	0	0.0%	0	0.0%	(
Zone 2												
Aberkenfig Village Centre, CF32 9BA	0.0%	0	0.0%	0	0.0%	0	0.0%	0	0.0%	0	0.0%	(
Brackla Local Centre, Bridgend, CF31 2LL	0.6%	2	0.0%	0	3.8%	2	0.0%	0	0.0%	0	0.0%	(
Bridgend Town Centre Cherry Laurel, Kingsway,	3.5% 0.0%	10 0	0.0% 0.0%	0	24.1% 0.0%	10 0	0.0% 0.0%	0	0.0% 0.6%	0	0.0% 0.0%	(
Bridgend Industrial Estate, Bridgend, CF31 3RY	0.25		0.05:		4 46:	_	0.00:		0.00:	_	0.00	
Coychurch Village Centre, CF35 5HD	0.2%	0	0.0%	0	1.1%	0	0.0%	0	0.0%	0	0.0%	(
Designer Outlet Bridgend, Derwen, Bridgend, CF32 9SU	0.0%	0	0.0%	0	0.0%	0	0.0%	0	0.0%	0	0.0%	(

Weighted:					for	Ne	exus I	Plar	ning			F	ebruary 2023
	Total		Zone 1		Zone 2		Zone 3	3	Zone 4		Zone 5		
Ewenny Village Centre Golden Mile Inn, Corntown Road, Corntown,	0.0% 0.9%	0 3	0.0% 0.0%	0	0.0% 5.7%	0 2	0.0% 0.0%	0	0.0% 0.6%	0	0.0% 0.0%	0 0	
Bridgend, CF35 5BA Heronston Hotel & Leisure Club, Ewenny Road,	0.0%	0	0.0%	0	0.0%	0	0.0%	0	0.0%	0	0.0%	0	
Bridgend, CF35 5AW Frolics, Beach Road, Southerndown, Bridgend, CF32 0RP	0.0%	0	0.0%	0	0.0%	0	0.0%	0	0.0%	0	0.0%	0	
Great House Hotel, High Street, Laleston, CF32 0HP	0.0%	0	0.0%	0	0.0%	0	0.0%	0	0.0%	0	0.0%	0	
Harvester, Sarn Retail Park, New Street, Bridgend, CF32 9SH	0.8%	2	0.0%	0	5.7%	2	0.0%	0	0.0%	0	0.0%	0	
Ogmore-by-Sea Village Centre, CF32 0QP	0.0%	0	0.0%	0	0.0%	0	0.0%	0	0.0%	0	0.0%	0	
Pheasant, Church Road, Pen-y-fai, Bridgend, CF31 4LY	0.4%	1	0.0%	0	3.0%	1	0.0%	0	0.0%	0	0.0%	0	
Old Mill, Felindre Road, Pencoed, CF35 5HU	0.0%	0	0.0%	0	0.0%	0	0.0%	0	0.0%	0	0.0%	0	
Pencoed Rugby Football Club, Felindre Road, Pencoed, Bridgend, CF35 5PB	0.2%	0	0.0%	0	1.1%	0	0.0%	0	0.0%	0	0.0%	0	
Pencoed Town Centre Poco Poco, Elder Street,	0.0% 0.2%	0	0.0% 0.0%	0	0.0% 1.1%	0	0.0% 0.0%	0	0.0% 0.0%	0	0.0% 0.0%	0 0	
Bridgend, CF31 1AF Pontyclun Town Centre Red Dragon, High View, Litchard Hill, Litchard,	2.1% 0.6%	6 2	0.0% 0.0%	0	3.8% 3.8%	2 2	2.6% 0.0%	4 0	0.0% 0.0%	0	0.0% 0.0%	0 0	
CF31 1QJ Southerndown Village	0.0%	0	0.0%	0	0.0%	0	0.0%	0	0.0%	0	0.0%	0	
Centre, CF32 0RW The Black Rabbit, Wind Street, Laleston, CF32	0.0%	0	0.0%	0	0.0%	0	0.0%	0	0.0%	0	0.0%	0	
OHS The Fox, Ewenny Road, Saint Brides Major, CF32	0.3%	1	0.0%	0	1.9%	1	0.0%	0	0.0%	0	0.0%	0	
OSA The Star Inn, Treoes,	0.2%	0	0.0%	0	1.1%	0	0.0%	0	0.0%	0	0.0%	0	
Bridgend, CF35 5DH The Watermill, Ogmore Road, Ogmore-by-Sea, CF32 0OP	0.3%	1	0.0%	0	1.9%	1	0.0%	0	0.0%	0	0.0%	0	
The West House, West House Road, Bridgend, CF31 4RJ	0.8%	2	0.0%	0	5.7%	2	0.0%	0	0.0%	0	0.0%	0	
Toby Carvery, Bridgend Industrial Estate, South Road, Bridgend, CF31 3UL	0.0%	0	0.0%	0	0.0%	0	0.0%	0	0.0%	0	0.0%	0	
Tonyrefail Rugby Football Club, High Street, Tonyrefail, CF39 8PH	0.3%	1	0.0%	0	1.9%	1	0.0%	0	0.0%	0	0.0%	0	
Waterton Industrial Estate, Crack Hill, Bridgend, CF31 3PJ	0.0%	0	0.0%	0	0.0%	0	0.0%	0	0.0%	0	0.0%	0	
Zone 3 Bill's, Stuart Street, Cardiff,	0.0%	0	0.0%	0	0.0%	0	0.0%	0	0.0%	0	0.0%	0	
CF10 5BW Calabrisella, Cowbridge Road East, Pontcanna,	0.0%	0	0.0%	0	0.0%	0	0.0%	0	0.0%	0	0.0%	0	
Cardiff, CF11 9ND Cardiff Bay Local Centre, Cardiff, CF10 5BZ	0.3%	1	0.0%	0	0.0%	0	0.0%	0	0.0%	0	3.2%	1	
Cardiff Bay Retail Park, Cardiff, CF11 0JR	0.0%	0	0.0%	0	0.0%	0	0.0%	0	0.0%	0	0.0%	0	
Cardiff City Centre Cardiff West End Social Club, Cowbridge Road West, Cardiff, CF5 5BY	26.1% 0.4%	77 1	8.8% 0.0%	3 0	12.7% 0.0%	6	38.0% 0.7%	67 1	7.4% 0.0%	1 0	2.3% 0.0%	1 0	

Weighted:					for	Ne	exus P	lar	ning			
	Total		Zone 1		Zone 2		Zone 3		Zone 4		Zone 5	
Cathedral Road Local	0.0%	0	0.0%	0	0.0%	0	0.0%	0	0.0%	0	0.0%	0
Centre, Cardiff, CF11 9LL Church Village Centre, CF38	1.5%	4	0.0%	0	0.0%	0	2.6%	4	0.0%	0	0.0%	0
1PY Coopers Carvery, Cowbridge Road West, Cardiff, CF5	0.5%	1	0.0%	0	0.0%	0	0.7%	1	0.0%	0	0.6%	0
5TF Cosy Club, Mermaid Quay, Cardiff, CF10 5BZ	0.0%	0	0.0%	0	0.0%	0	0.0%	0	0.0%	0	0.0%	0
Creigiau Village Centre, CF15 9NL	0.2%	1	1.4%	1	0.0%	0	0.0%	0	0.0%	0	0.0%	0
Culverhouse Cross, Cardiff, CF5 4UG	0.0%	0	0.0%	0	0.0%	0	0.0%	0	0.0%	0	0.0%	0
Deli Fuego, City Road, Cardiff, CF24 3BN	0.0%	0	0.0%	0	0.0%	0	0.0%	0	0.0%	0	0.0%	0
Elgano Italian Restaurant, Cathedral Road, Pontcanna, Cardiff, CF11	0.0%	0	0.0%	0	0.0%	0	0.0%	0	0.0%	0	0.0%	0
Ely Local Centre, Cardiff, CF5 4LL	2.3%	7	0.0%	0	0.0%	0	3.8%	7	0.0%	0	0.0%	0
Fairwater Conservative Club, Ely Road, Cardiff, CF5 2BY	0.9%	3	0.0%	0	0.0%	0	1.5%	3	0.0%	0	0.0%	0
Fairwater, St Fagans Road, Cardiff, CF5 3AH	0.4%	1	0.0%	0	0.0%	0	0.7%	1	0.0%	0	0.0%	0
Fox & Hounds, Old Church Road, Cardiff, CF14 1AD	0.4%	1	0.0%	0	0.0%	0	0.7%	1	0.0%	0	0.0%	0
Frankie & Benny's, Heol Yr Odyn, Parc Nantgarw, Nantgarw, Cardiff, CF15 7QX	0.0%	0	0.0%	0	0.0%	0	0.0%	0	0.0%	0	0.0%	0
Grangetown Local Centre, Cardiff, CF11 8AG	0.2%	1	0.0%	0	0.0%	0	0.0%	0	0.0%	0	2.1%	1
Harvester, Dunleavy Drive, Penarth, CF11 0SN	0.0%	0	0.0%	0	0.0%	0	0.0%	0	0.0%	0	0.0%	0
Hawthorn Inn, Cardiff Road, Hawthorn, Pontypridd,	0.4%	1	0.0%	0	0.0%	0	0.7%	1	0.0%	0	0.0%	0
CF37 5AG IHG Hotel, Havannah Street, Cardiff, CF10 5SD	0.0%	0	0.0%	0	0.0%	0	0.0%	0	0.0%	0	0.0%	0
Lake Spice, Lake Road West, Cardiff, CF23 5PG	0.0%	0	0.0%	0	0.0%	0	0.0%	0	0.0%	0	0.0%	0
Llandaff Local Centre, Cardiff, CF5 2LA	0.0%	0	0.0%	0	0.0%	0	0.0%	0	0.0%	0	0.0%	0
Llantrisant Town Centre Llantwit Fardre Rugby Football Club, The Parade, Church Village, CF38 1BU	3.3% 0.3%	10 1	0.0% 0.0%	0	3.8% 1.9%	2	4.6% 0.0%	8	0.0% 0.0%	0	0.0% 0.0%	0
Maltsters Arms Hotel, Cardiff Road, Cardiff, CF5 2DS	1.5%	4	0.0%	0	0.0%	0	2.5%	4	0.0%	0	0.0%	0
Nook, Cowbridge Road East, Cardiff, CF5 1BE	0.0%	0	0.0%	0	0.0%	0	0.0%	0	0.0%	0	0.0%	0
Otley Brewpub & Kitchen, Forest Road, Treforest, CF37 1SY	0.4%	1	0.0%	0	0.0%	0	0.7%	1	0.0%	0	0.0%	0
Pontcanna Local Centre, Cardiff, CF11 9EG	0.0%	0	0.0%	0	0.0%	0	0.0%	0	0.0%	0	0.0%	0
Radyr Local Centre, Cardiff	1.5%	4	0.0%	0	0.0%	0	2.5%	4	0.0%	0	0.0%	0
Sand Martin, Ffordd Fred Keenor, Cardiff, CF11 8ER	0.4%	1	0.0%	0	0.0%	0	0.7%	1	0.0%	0	0.0%	0
Ship Inn, Crown Hill, Llantwit Fardre, Efail Isaf, Pontypridd, CF38 1BH	0.4%	1	0.0%	0	0.0%	0	0.7%	1	0.0%	0	0.0%	0
Sopra 73, Merthyr Road, Cardiff, CF14 1DD	0.0%	0	0.0%	0	0.0%	0	0.0%	0	0.0%	0	0.0%	0
Taff's Well Village Centre, CF15 7PL	2.4%	7	0.0%	0	0.0%	0	4.0%	7	0.0%	0	0.0%	0
Talbot Green Town Centre TGI Fridays, City Link Retail Park, Newport	0.9% 0.0%	3	4.3% 0.0%	2	0.0% 0.0%	0	0.7% 0.0%	1	0.0% 0.0%	0	0.0% 0.0%	0

Weighted:					for	Ne	xus P	lar	nning			
	Total		Zone 1		Zone 2		Zone 3		Zone 4		Zone 5	i
Road, Cardiff, CF24 1PQ The Castell Mynach, Groesfaen, Llantrisant	0.0%	0	0.0%	0	0.0%	0	0.0%	0	0.0%	0	0.0%	0
Road, Pontyclun, CF72 8PN												
The Great Western, St Mary Street, Cardiff, CF10 1FA	0.3%	1	0.0%	0	1.9%	1	0.0%	0	0.0%	0	0.0%	0
The Lansdowne Pub, Beda	0.4%	1	0.0%	0	0.0%	0	0.7%	1	0.0%	0	0.0%	0
Road, Cardiff, CF5 1LX The Longbow Beefeater, Magden Park, Gwaun Elai, CF72 8XL	0.0%	0	0.0%	0	0.0%	0	0.0%	0	0.0%	0	0.0%	0
The New Penny Farthing, Cardiff Road, Llantrisant, CF72 8DG	0.8%	2	0.0%	0	0.0%	0	1.3%	2	0.0%	0	0.0%	0
The Red Dragon Centre, Hemingway Road, Cardiff, CF10 4JY	0.0%	0	0.0%	0	0.0%	0	0.0%	0	0.0%	0	0.0%	0
Three Elms Hotel, Merthyr Road, Cardiff, CF14 1JE	0.4%	1	0.0%	0	0.0%	0	0.7%	1	0.0%	0	0.0%	0
Three Horse Shoes, Merthyr Road, Gabalfa, Cardiff, CF14 1DL	0.4%	1	0.0%	0	0.0%	0	0.7%	1	0.0%	0	0.0%	0
Treforest Industrial Estate,	0.4%	1	0.0%	0	0.0%	0	0.7%	1	0.0%	0	0.0%	0
Cardiff, CF15 7QT Whitchurch Village Centre, Cardiff, CF14 1DB	2.3%	7	0.0%	0	0.0%	0	3.8%	7	0.0%	0	0.0%	0
Zone 4 Aberthin Village Centre,	0.0%	0	0.0%	0	0.0%	0	0.0%	0	0.6%	0	0.0%	0
CF71 7HB Boverton Village Centre,	0.1%	0	0.0%	0	0.0%	0	0.0%	0	1.1%	0	0.0%	0
CF61 1TY Colwinston Village Centre,	0.0%	0	0.0%	0	0.0%	0	0.0%	0	0.6%	0	0.0%	0
CF71 7NL Cowbridge Town Centre	3.4%	10	0.0%	0	7.8%	3	1.3%	2	31.2%	4	0.6%	0
Fredwell, A48, Cowbridge, CF71 7GX	0.0%	0	0.0%	0	0.0%	0	0.0%	0	0.0%	0	0.0%	0
Llantwit Major Town Centre	2.7%	8	0.0%	0	0.0%	0	2.6%	4	25.1%	3	0.0%	0
St Athan Village Centre St Hilary Village Centre,	0.3% 0.0%	1	0.0% 0.0%	0	0.0% 0.0%	0	0.0% 0.0%	0	0.0% 0.0%	0	3.2% 0.0%	1 0
CF71 7DP The Bear Hotel, High Street,	0.0%	0	0.0%	0	0.0%	0	0.0%	0	0.0%	0	0.0%	0
Cowbridge, CF71 7AF												
The Blacksmiths Arms, Tyle House Close, Llanmaes, Llantwit Major, CF61 2XR	0.1%	0	0.0%	0	0.0%	0	0.0%	0	1.1%	0	0.0%	0
The Farmers Arms, Cowbridge oad, Aberthin, Cowbridge, CF71 7LE	0.2%	0	0.0%	0	1.1%	0	0.0%	0	0.0%	0	0.0%	0
The Old Swan Inn, Church Street, Llantwit Major, CF61 1SB	0.1%	0	0.0%	0	0.0%	0	0.0%	0	1.1%	0	0.0%	0
The Three Horseshoes, Rectory Road, St Athan, CF62 4PF	0.1%	0	0.0%	0	0.0%	0	0.0%	0	2.2%	0	0.0%	0
The Yard Pizzeria, High Street, Cowbridge, CF71 7AF	0.0%	0	0.0%	0	0.0%	0	0.0%	0	0.0%	0	0.0%	0
Topstak, Vale Business Park, Llandow, Cowbridge, CF71 7PF	0.0%	0	0.0%	0	0.0%	0	0.0%	0	0.0%	0	0.0%	0
Victoria Inn, Orchard Close, Sigingstone, Cowbridge, CF71 7LP	0.1%	0	0.0%	0	0.0%	0	0.0%	0	1.1%	0	0.0%	0
Wick Village Centre, CF71 7QB Zone 5	0.2%	1	0.0%	0	0.0%	0	0.0%	0	4.1%	1	0.0%	0
Cogan Coronation Club & Institute, Hewell Street, Penarth, CF64 2JZ	0.1%	0	0.0%	0	0.0%	0	0.0%	0	0.0%	0	0.6%	0
Courts, Penarth Road, Llandough, Penarth, CF64 1ND	0.0%	0	0.0%	0	0.0%	0	0.0%	0	0.0%	0	0.0%	0

Weighted:					for	Ne	xus P	lar	ning			
	Total		Zone 1		Zone 2		Zone 3		Zone 4		Zone 5	
Custom House, Paget Road,	0.0%	0	0.0%	0	0.0%	0	0.0%	0	0.0%	0	0.0%	0
Cardiff, CF64 1TT Dinas Powys Town Centre,	0.6%	2	0.0%	0	0.0%	0	0.0%	0	0.0%	0	6.8%	2
CF64 4AA Ego at The Schooner Inn, Lavernock Road,	0.0%	0	0.0%	0	0.0%	0	0.0%	0	0.0%	0	0.0%	0
Lavernock, Penarth, CF64 5UP												
Llandough Village Centre, CF64 2LT	0.1%	0	0.0%	0	0.0%	0	0.0%	0	0.0%	0	1.0%	0
Penarth Rugby Football Club, Lavernock Road, Penarth, CF64 3QH	0.2%	1	0.0%	0	0.0%	0	0.0%	0	0.0%	0	2.1%	1
Penarth Town Centre Penarth Yacht Club, The Esplanade, Penarth, CF64	6.8% 0.1%	20 0	4.3% 0.0%	2	0.0% 0.0%	0	0.0% 0.0%	0	3.5% 0.0%	0	66.7% 0.6%	18 0
3AU Star, Station Road, Dinas	0.0%	0	0.0%	0	0.0%	0	0.0%	0	0.0%	0	0.0%	0
Powys, CF64 4DE Sully Constitutional Club, South Road, Sully, CF64	0.1%	0	0.0%	0	0.0%	0	0.0%	0	0.0%	0	0.6%	0
5SL Sully Village Centre, CF64	0.1%	0	0.0%	0	0.0%	0	0.0%	0	0.0%	0	1.0%	0
5TG Swanbridge Village Centre, CF64 5UG	0.1%	0	0.0%	0	0.0%	0	0.0%	0	0.0%	0	0.6%	0
The Captains Wife, Beach Road, Swanbridge, Sully, CF64 5UG	0.0%	0	0.0%	0	0.0%	0	0.0%	0	0.0%	0	0.0%	0
The Deck, Penarth Portway, Penarth, CF64 1TT	0.0%	0	0.0%	0	0.0%	0	0.0%	0	0.0%	0	0.0%	0
The Sully Inn, Cog Road, Sully, CF64 5TD	0.1%	0	0.0%	0	0.0%	0	0.0%	0	0.0%	0	1.0%	0
Three Horseshoes, Station Road, Dinas Powys, CF64 4DE Outside Survey Area	0.1%	0	0.8%	0	0.0%	0	0.0%	0	0.0%	0	0.0%	0
Abercraf Village Centre, SA9 1XS	0.2%	0	0.0%	0	1.1%	0	0.0%	0	0.0%	0	0.0%	0
Alfred's Bar & Grill, Market Street, Pontypridd, CF37 2ST	0.0%	0	0.0%	0	0.0%	0	0.0%	0	0.0%	0	0.0%	0
Bistro 8, Park Terrace, Woodfieldside, Oakdale, Blackwood, NP12 0PN	0.0%	0	0.0%	0	0.0%	0	0.0%	0	0.0%	0	0.0%	0
Bristol City Centre, BS1 1JQ	0.2%	1	1.4%	1	0.0%	0	0.0%	0	0.0%	0	0.0%	0
Caerphilly Town Centre	4.7%	14	0.0%	0	0.0%	0	7.9%	14	0.0%	0	0.0%	0
Central London / West End, WC2E 9JT	0.2%	0	0.0%	0	0.0%	0	0.0%	0	3.5%	0	0.0%	0
Houghton Regis Town Centre, LU5 5BJ McDonald's, Western	0.0%	0	0.0%	0	0.0%	0	0.0%	0	0.0%	0	0.0%	0
Avenue, Cardiff, CF14 3AT												
Modo Italian, Whitchurch Road, Cardiff, CF14 3LZ	0.0%	0	0.0%	0	0.0%	0	0.0%	0	0.0%	0	0.0%	0
Neath Town Centre	0.0%	0	0.0%	0	0.0%	0	0.0%	0	0.0%	0	0.0%	0
Nottage Village Centre Pembroke Dock Town Centre	0.0% 0.0%	0	0.0% 0.0%	0	0.0% 0.0%	0	0.0% 0.0%	0	0.0% 0.0%	0	0.0% 0.0%	0 0
Pontardawe Town Centre, SA8 4EB	0.0%	0	0.0%	0	0.0%	0	0.0%	0	0.0%	0	0.0%	0
Pontypridd Town Centre	4.6%	13	0.0%	0	0.0%	0	7.7%	13	0.0%	0	0.0%	0
Port Talbot Town Centre	0.0%	0	0.0%	0	0.0%	0	0.0%	0	0.0%	0	0.0%	0
Porthcawl Town Centre	0.3%	1	0.0%	0	1.9%	1	0.0%	0	0.0%	0	0.0%	0
Rafa Club, New Road, Porthcawl, CF36 5DN	0.2%	0	0.0%	0	1.1%	0	0.0%	0	0.0%	0	0.0%	0
Ross on Wye Town Centre	0.2%	1	1.4%	1	0.0%	0	0.0%	0	0.0%	0	0.0%	0
Swansea City Centre The Plough and Harrow, Oldway, Bishopston, Swansea, SA3 3DJ	0.0% 0.0%	0	0.0% 0.0%	0	0.0% 0.0%	0	0.0% 0.0%	0	0.0% 0.0%	0	0.0% 0.0%	0
Others Other	0.0%	0	0.0%	0	0.0%	0	0.0%	0	0.0%	0	0.0%	0

By Zone Wtd Filt Nulls & SFT [F] Weighted:

Vale of Glamorgan Household Survey for Nexus Planning

Page 132 February 2023

	Total	l	Zone 1	-	Zone 2		Zone	3	Zone 4	4	Zone	5
Abroad	0.0%	0	0.0%	0	0.0%	0	0.0%	0	0.0%	0	0.0%	0
(Don't know / can't remember)	0.0%	0	0.0%	0	0.0%	0	0.0%	0	0.0%	0	0.0%	0
(Don't do this type of activity)	0.0%	0	0.0%	0	0.0%	0	0.0%	0	0.0%	0	0.0%	0
Weighted base: Sample:		295 252		35 46		43 39		176 52		14 46		27 69

Zone 3 **Total** Zone 1 Zone 2 Zone 4 Zone 5 Q34 Which centre / facility did you last visit to go ten-pin bowling? Asked to those who visit 'Bowling alleys' at Q29 AND Excl. Nulls & SFT Zone 1 0.0% 7.1% Barry Town Centre 1.0% 0 0.0% 0 0.0% 0.0% 0 Briscombe Retail Park, 0.0% 0 0.0% 0 0.0% 0 0.0% 0 0.0% 0.0% 0 0 Barry, CF63 2QW Culverhouse Cross / 0.0% 0.0% 0.0% 0.0% 0.0% 0.0% 0 Brooklands Retail Park, Cardiff, CF5 6YZ Fontygary Leisure Park, 0.7% 0.0% 0 0.0% 0 0.0% 0 15.2% 0.0% 0 Rhoose, Barry, CF62 3ZT 0 0 0.0% 0 0 0 0 Llantwit Major Town Centre 0.0% 0.0% 0.0% 0.0% 0.0% Rhoose Village Centre 0.0% 0 0.0% 0 0.0% 0 0.0% 0 0.0% 0 0.0% 0 0.0% Ty Verlon Industrial Estate, 0.0% 0.0% 0.0% 0.0% 0.0% 0 0 Cardiff Road, Barry, CF63 Waterfront Retail Park, Heol 0.0% 0 0.0% 0 0.0% 0 0.0% 0 0.0% 0 0.0% 0 Ceiniog, Barry, CF63 4BA Zone 2 Bridgend Designer Outlet, 0.0% 0 0.0% 0 0.0% 0 0.0% 0 0.0% 0 0.0% 0 Derwen, Bridgend, CF32 Bridgend Retail Park, 0.0% 0 0.0% 0.0% 0.0% 0 0.0% 0 0.0% 0 0 0 Cowbridge Road, Bridgend, CF31 3XX Bridgend Town Centre 0.0% 0 0.0% 0 0.0% 0 0.0% 0 0.0% 0 0.0% 0 Ewenny Village Centre 0.0% 0 0 0.0% 0 0 0.0% 0.0% 0 0.0% 0.0% 0 Parc Plaza Retail Park, 0.0% 0 0.0% 0 0.0% 0 0.0% 0 0.0% 0 0.0% 0 Waterton Road, Bridgend, CF31 3XX Pencoed Town Centre 0.0% 0 0.0% 0 0.0% 0 0.0% 0 0.0% 0 0.0% 0 Picton Court Retail Park, 0 0.0% 0 0.0% 0 0.0% 0 0.0% 0 0.0% 0 0.0% Bridgend, CF31 3XX 0 0 0.0% 0 0 Pontvclun Town Centre 0.0% 0.0% 0 0.0% 0.0% 0 0.0% Rhondda Bowl, Waunrhydd 0.0% 0 0.0% 0 0.0% 0 0.0% 0 0.0% 0 0.0% 0 Road, Tonyrefail, Porth, CF39 8EW Waterton Retail Park. 0.0% 0 0.0% 0 0.0% 0.0% 0 0.0% 0 0.0% 0 0 Waterton Road, Bridgend, CF31 3TN Zone 3 Capital Retail Park, 0.0% 0.0% 0.0% 0.0% 0.0% 0.0% 0 Leckwith Road, Cardiff, CF11 8AU 0.0% Cardiff Bay Retail Park, 7.4% 1 39.0% 2 6 42.0% 3 0 2.3% 1 15.3% Cardiff, CF11 0JR Cardiff City Centre 1.2% 8.1% 0.0% 0.0% 13.4% 0.0% 0 City Link Retail Park, 0.0% 0 0.0% 0 0.0% 0 0.0% 0 0.0% 0 0.0% 0 Cardiff, CF24 1PO Hollywood Bowl, The Red 25 41.8% 21.5% 28.9% 56.1% 2 43.0% 2 30.8% Dragon Centre, Hemingway Road, Cardiff, CF10 4JY 0.0% 0.0% 0.0% 0.0% Llantrisant Town Centre 0.0% 0.0% Play At Pins, The Hayes, St 8.6% 0.0% 0 0.0% 0 12.5% 7 0.0% 0 0.0% 0 7 Davids Centre, Cardiff, CF10 1AH Radyr Local Centre, Cardiff 0.0% 0.0% 0 0.0% 0.0% 0.0% 0.0% 0 Superbowl, Stadium Plaza, 0.0% 9.2% 8 8.1% 0.0% 0 12.5% 0 0.0% 0 Wood Street, Cardiff. CF10 1LA Talbot Green Shopping Park, 0.0% 0 0.0% 0.0% 0 0.0% 0 0.0% 0 0.0% 0 Talbot Green, Pontyclun, CF72 8LW Talbot Green Town Centre 0.0% 0 0.0% 0.0% 0.0% 0.0% 0.0% 0 Ten Pin, Parc Nantgarw, 25 36.2% 30 0.0% 0 42.9% 5 43.8% 0.0% 0 0.0% 0 Treforest Industrial Estate. Cardiff, CF15 7QX Zone 4 Cowbridge Town Centre 0.0% 0 0.0% 0 0.0% 0 0.0% 0 0.0% 0 0.0% 0 Llandow Trading Estate, 2.0% 2 0.0% 0 14.3% 2 0.0% 0 0.0% 0 0.0% 0 Llandow, Cowbridge, CF71 7PB

	Total		Zone 1	L	Zone 2		Zone 3		Zone 4		Zone 5	
St Athan Village Centre Zone 5	0.0%	0	0.0%	0	0.0%	0	0.0%	0	0.0%	0	0.0%	0
Penarth Town Centre	0.0%	0	0.0%	0	0.0%	0	0.0%	0	0.0%	0	0.0%	0
Outside Survey Area												
Caerphilly Town Centre	0.0%	0	0.0%	0	0.0%	0	0.0%	0	0.0%	0	0.0%	0
Cardiff Gate Retail Park, Dering Road, Pontprennau, Cardiff, CF23 8NL	0.2%	0	0.0%	0	0.0%	0	0.0%	0	0.0%	0	4.0%	0
Cardiff Lifestyle Shopping Park, Llanishen, Cardiff, CF14 5DY	0.0%	0	0.0%	0	0.0%	0	0.0%	0	0.0%	0	0.0%	0
Dragon Retail Park, Newport Road, Cardiff, CF23 9AD	0.0%	0	0.0%	0	0.0%	0	0.0%	0	0.0%	0	0.0%	0
Neath Town Centre	0.0%	0	0.0%	0	0.0%	0	0.0%	0	0.0%	0	0.0%	0
Nottage Village Centre	0.0%	0	0.0%	0	0.0%	0	0.0%	0	0.0%	0	0.0%	0
Pembroke Dock Town Centre	0.0%	0	0.0%	0	0.0%	0	0.0%	0	0.0%	0	0.0%	0
Pontypridd Town Centre	0.7%	1	0.0%	0	0.0%	0	0.0%	0	0.0%	0	14.0%	1
Port Talbot Town Centre	0.0%	0	0.0%	0	0.0%	0	0.0%	0	0.0%	0	0.0%	0
Porthcawl Town Centre	0.0%	0	0.0%	0	0.0%	0	0.0%	0	0.0%	0	0.0%	0
Ross on Wye Town Centre	0.0%	0	0.0%	0	0.0%	0	0.0%	0	0.0%	0	0.0%	0
Seager Retail Park, Newport Road, Cardiff, CF23 9AA	0.0%	0	0.0%	0	0.0%	0	0.0%	0	0.0%	0	0.0%	0
Swansea City Centre	2.0%	2	0.0%	0	14.3%	2	0.0%	0	0.0%	0	0.0%	0
Swansea Enterprise Park, Llansamlet, Swansea, SA7 9RG	0.0%	0	0.0%	0	0.0%	0	0.0%	0	0.0%	0	0.0%	0
The Avenue Retail Park, Newport Road, Cardiff, CF23 9AE	0.0%	0	0.0%	0	0.0%	0	0.0%	0	0.0%	0	0.0%	0
Others												
Other	0.0%	0	0.0%	0	0.0%	0	0.0%	0	0.0%	0	0.0%	0
Abroad	0.0%	0	0.0%	0	0.0%	0	0.0%	0	0.0%	0	0.0%	0
(Don't know / can't remember)	0.0%	0	0.0%	0	0.0%	0	0.0%	0	0.0%	0	0.0%	0
(Don't do this type of activity)	0.0%	0	0.0%	0	0.0%	0	0.0%	0	0.0%	0	0.0%	0
Weighted base:		82		6		12		56		4		4
Sample:		46		7		7		12		11		9
Sumpic.		40		,		,		14		11		,

Weighted:					101	116	Aus 1	iai	mmg			
	Total		Zone 1		Zone 2	;	Zone 3	3	Zone 4		Zone 5	5
Q35 Which centre / facili						Г						
	Casaros	u. g	27 111 (12 12)									
Zone 1 Barry Town Centre	0.0%	0	0.0%	0	0.0%	0	0.0%	0	0.0%	0	0.0%	0
Briscombe Retail Park,	0.0%	0		0	0.0%	0	0.0%	0	0.0%	0	0.0%	0
Barry, CF63 2QW												
Culverhouse Cross / Brooklands Retail Park, Cardiff, CF5 6YZ	0.0%	0	0.0%	0	0.0%	0	0.0%	0	0.0%	0	0.0%	0
Rhoose Village Centre	0.0%	0	0.0%	0	0.0%	0	0.0%	0	0.0%	0	0.0%	0
Ty Verlon Industrial Estate, Cardiff Road, Barry, CF63 2BE	0.0%	0	0.0%	0	0.0%	0	0.0%	0	0.0%	0	0.0%	0
Waterfront Retail Park, Heol Ceiniog, Barry, CF63 4BA Zone 2	0.0%	0	0.0%	0	0.0%	0	0.0%	0	0.0%	0	0.0%	0
Bridgend Designer Outlet, Derwen, Bridgend, CF32 9SU	0.0%	0	0.0%	0	0.0%	0	0.0%	0	0.0%	0	0.0%	0
Bridgend Retail Park, Cowbridge Road,	0.0%	0	0.0%	0	0.0%	0	0.0%	0	0.0%	0	0.0%	0
Bridgend, CF31 3XX Bridgend Town Centre	0.0%	0	0.0%	0	0.0%	0	0.0%	0	0.0%	0	0.0%	0
Casino Bridgend - Best	0.0%	0		0	0.0%	0	0.0%	0	0.0%	0	0.0%	0
Casino, The Rhiw,												
Bridgend, CF31 3BL	0.00/	0	0.00/	0	0.00/	0	0.00/	0	0.00/	0	0.00/	0
Ewenny Village Centre Pencoed Town Centre	0.0% 0.0%	0		0	0.0% 0.0%	0	0.0% 0.0%	0	0.0% 0.0%	0	0.0% 0.0%	0
Parc Plaza Retail Park,	0.0%	0		0	0.0%	0	0.0%	0	0.0%	0	0.0%	0
Waterton Road, Bridgend, CF31 3XX												
Picton Court Retail Park, Bridgend, CF31 3XX Pontyclun Town Centre	0.0%	0		0	0.0%	0	0.0%	0	0.0%	0	0.0%	0
Waterton Retail Park, Waterton Road, Bridgend, CF31 3TN	0.0%	0		0	0.0%	0	0.0%	0	0.0%	0	0.0%	0
Zone 3 Be Lucky, Duke Street,	0.0%	0	0.0%	0	0.0%	0	0.0%	0	0.0%	0	0.0%	0
Cardiff, CF10 1AY Capital Retail Park,	0.0%	0		0	0.0%	0	0.0%	0	0.0%	0	0.0%	0
Leckwith Road, Cardiff, CF11 8AU	0.007	0	0.007	0	0.00/	0	0.00/	0	0.004	0	0.00/	0
Cardiff Bay Retail Park, Cardiff, CF11 0JR	0.0%	0	0.0%	0	0.0%	0	0.0%	0	0.0%	0	0.0%	0
Cardiff City Centre	23.0%	1	100.0%	1	0.0%	0	0.0%	0	24.1%	0	0.0%	0
Casino Cardiff - Best Casino, St Davids Way, St Davids Centre, Cardiff, CF10 2EF	0.0%	0	0.0%	0	0.0%	0	0.0%	0	0.0%	0	0.0%	0
City Link Retail Park, Cardiff, CF24 1PQ	0.0%	0	0.0%	0	0.0%	0	0.0%	0	0.0%	0	0.0%	0
Grosvenor Casino, The Red Dragon Centre, Hemingway Road, Cardiff, CF10 4JY	31.4%	1	0.0%	0	0.0%	0	0.0%	0	0.0%	0	100.0%	1
Les Croupiers Casino, Capital Shopping Park, Leckwith Road, Cardiff, CF11 8EG	45.7%	1	0.0%	0	100.0%	1	0.0%	0	76.0%	0	0.0%	0
Llantrisant Town Centre	0.0%	0	0.0%	0	0.0%	0	0.0%	0	0.0%	0	0.0%	0
Radyr Local Centre, Cardiff	0.0%	0		0	0.0%	0	0.0%	0	0.0%	0	0.0%	0
Reel Kingdom Casino, Capital Tower, Greyfriars Road, Cardiff, CF10 3AG	0.0%	0	0.0%	0	0.0%	0	0.0%	0	0.0%	0	0.0%	0
Talbot Green Shopping Park, Talbot Green, Pontyclun, CF72 8LW	0.0%	0	0.0%	0	0.0%	0	0.0%	0	0.0%	0	0.0%	0
Talbot Green Town Centre Zone 4	0.0%	0	0.0%	0	0.0%	0	0.0%	0	0.0%	0	0.0%	0
Casino Vale of Glamorgan - Best Casino, High Street, Cowbridge, CF71 7AE	0.0%	0	0.0%	0	0.0%	0	0.0%	0	0.0%	0	0.0%	0
Cowbridge Town Centre	0.0%	0	0.0%	0	0.0%	0	0.0%	0	0.0%	0	0.0%	0

8													
	Total		Zone 1		Zone 2		Zone 3		Zone 4		Zone 5		
Llandow Trading Estate,	0.0%	0	0.0%	0	0.0%	0	0.0%	0	0.0%	0	0.0%	0	
Llandow, Cowbridge, CF71 7PB													
Llantwit Major Town Centre	0.0%	0	0.0%	0	0.0%	0	0.0%	0	0.0%	0	0.0%	0	
St Athan Village Centre	0.0%	0	0.0%	0	0.0%	0	0.0%	0	0.0%	0	0.0%	0	
Zone 5													
Penarth Town Centre	0.0%	0	0.0%	0	0.0%	0	0.0%	0	0.0%	0	0.0%	0	
Outside Survey Area													
Caerphilly Town Centre	0.0%	0	0.0%	0	0.0%	0	0.0%	0	0.0%	0	0.0%	0	
Cardiff Gate Retail Park,	0.0%	0	0.0%	0	0.0%	0	0.0%	0	0.0%	0	0.0%	0	
Dering Road, Pontprennau, Cardiff, CF23 8NL													
Cardiff Lifestyle Shopping Park, Llanishen, Cardiff, CF14 5DY	0.0%	0	0.0%	0	0.0%	0	0.0%	0	0.0%	0	0.0%	0	
Casino Neath Port Talbot - Best Casino, Commercial Road, Resolven, Neath,	0.0%	0	0.0%	0	0.0%	0	0.0%	0	0.0%	0	0.0%	0	
SA11 4HF													
Casino Rhondda, Cynon, Taff - Best Casino, Porth Street, Porth, CF39 9NP	0.0%	0	0.0%	0	0.0%	0	0.0%	0	0.0%	0	0.0%	0	
Dragon Retail Park, Newport Road, Cardiff, CF23 9AD	0.0%	0	0.0%	0	0.0%	0	0.0%	0	0.0%	0	0.0%	0	
Neath Town Centre	0.0%	0	0.0%	0	0.0%	0	0.0%	0	0.0%	0	0.0%	0	
Nottage Village Centre	0.0%	0	0.0%	0	0.0%	0	0.0%	0	0.0%	0	0.0%	0	
Pembroke Dock Town Centre	0.0%	0	0.0%	0	0.0%	0	0.0%	0	0.0%	0	0.0%	0	
Pontypridd Town Centre	0.0%	0	0.0%	0	0.0%	0	0.0%	0	0.0%	0	0.0%	0	
Port Talbot Town Centre	0.0%	0	0.0%	0	0.0%	0	0.0%	0	0.0%	0	0.0%	0	
Porthcawl Town Centre	0.0%	0	0.0%	0	0.0%	0	0.0%	0	0.0%	0	0.0%	0	
Ross on Wye Town Centre	0.0%	0	0.0%	0	0.0%	0	0.0%	0	0.0%	0	0.0%	0	
Seager Retail Park, Newport Road, Cardiff, CF23 9AA	0.0%	0	0.0%	0	0.0%	0	0.0%	0	0.0%	0	0.0%	0	
Swansea City Centre	0.0%	0	0.0%	0	0.0%	0	0.0%	0	0.0%	0	0.0%	0	
Swansea Enterprise Park, Llansamlet, Swansea, SA7 9RG	0.0%	0	0.0%	0	0.0%	0	0.0%	0	0.0%	0	0.0%	0	
The Avenue Retail Park, Newport Road, Cardiff, CF23 9AE	0.0%	0	0.0%	0	0.0%	0	0.0%	0	0.0%	0	0.0%	0	
Others												_	
Other	0.0%	0	0.0%	0	0.0%	0	0.0%	0	0.0%	0	0.0%	0	
Abroad	0.0%	0	0.0%	0	0.0%	0	0.0%	0	0.0%	0	0.0%	0	
(Don't know / can't remember)	0.0%	0	0.0%	0	0.0%	0	0.0%	0	0.0%	0	0.0%	0	
(Don't do this type of activity)	0.0%	0	0.0%	0	0.0%	0	0.0%	0	0.0%	0	0.0%	0	
Weighted base:		3		1		1		0		1		1	
Sample:		5		1		1		0		2		1	

Page 137 February 2023

Total Zone 1 Zone 2 Zone 3 Zone 4 Zone 5

Zone 1												
Barry Town Centre	0.2%	0	1.0%	0	0.0%	0	0.0%	0	0.0%	0	0.8%	0
Llantwit Major Town Centre	0.0%	0	0.0%	0	0.0%	0	0.0%	0	0.0%	0	0.0%	0
Memo Arts Centre, Gladstone Road, Barry, CF62 8NA	0.4%	1	3.6%	1	0.0%	0	0.0%	0	0.0%	0	0.0%	0
Penarth Town Centre	0.0%	0	0.0%	0	0.0%	0	0.0%	0	0.0%	0	0.0%	0
Rhoose Village Centre	0.0%	0	0.0%	0	0.0%	0	0.0%	0	0.0%	0	0.0%	0
St. Fagans National Museum of History, Cardiff, CF5 6XB	6.7%	18	1.8%	1	0.0%	0	9.7%	16	11.0%	1	0.8%	0
The Turner House, Plymouth Road, Penarth, CF64 3DH	0.0%	0	0.0%	0	0.0%	0	0.0%	0	0.0%	0	0.0%	0
Zone 2												
Bridgend Town Centre	0.2%	0	0.0%	0	1.1%	0	0.0%	0	0.0%	0	0.0%	0
Ewenny Village Centre	0.0%	0	0.0%	0	0.0%	0	0.0%	0	0.0%	0	0.0%	0
Giles Gallery, Old Methodist Chapel, Cowbridge Road, Pontyclun, CF72 9EG	0.0%	0	0.0%	0	0.0%	0	0.0%	0	0.0%	0	0.0%	0
Pencoed Town Centre	0.0%	0	0.0%	0	0.0%	0	0.0%	0	0.0%	0	0.0%	0
Pontyclun Town Centre	0.0%	0	0.0%	0	0.0%	0	0.0%	0	0.0%	0	0.0%	0
Rob Parslow Galleries, Derwen Road, Bridgend, CF31 1LH	0.0%	0	0.0%	0	0.0%	0	0.0%	0	0.0%	0	0.0%	0
The Savoy Theatre, Collenna Road, Tonyrefail, Porth, CF39 8EL	0.0%	0	0.0%	0	0.0%	0	0.0%	0	0.0%	0	0.0%	0
Zone 3												
Albany Gallery, Albany Road, Cardiff, CF24 3RS	0.0%	0	0.0%	0	0.0%	0	0.0%	0	0.0%	0	0.0%	0
BayArt Gallery, Contemporary Art Gallery, Bute Street, Cardiff, CF10 5AF	0.8%	2	0.0%	0	0.0%	0	1.3%	2	0.0%	0	0.0%	0
Blackwater Gallery, Pendeen House, Cardiff, CF11 0AW	0.0%	0	0.0%	0	0.0%	0	0.0%	0	0.0%	0	0.0%	0
Cardiff Bay Local Centre, Cardiff, CF10 5BZ	0.3%	1	0.0%	0	0.0%	0	0.0%	0	0.0%	0	3.8%	1
Cardiff City Centre	20.6%	56	9.1%	3	24.8%	11	21.4%	36	21.0%	2	20.9%	4
Cardiff International Arena, Mary Ann Street, Cardiff, CF10 2EO	3.3%	9	3.6%	1	1.9%	1	4.2%	7	0.0%	0	0.0%	0
CITOZEQ	0.60/	_	5 60/	_	0.00/	0	0.00/		0.00/		0.00/	0

Castle Fine Art, St Davids

Museum of the Welsh Soldier, Castle Street, Cardiff, CF10 3RB Llantrisant Gallery, Bull

Ring, Llantrisant, Pontyclun, CF72 8EB

Llantrisant Town Centre

CF10 3DD

CF10 1BH

CF10 3NP New Theatre, Park Place,

CF10 1NS

Martin Tinney Gallery, St

Andrew's Cresent, Cardiff,

Museum of Cardiff, The Old

Library, The Hayes, St Davids Centre, Cardiff,

National Museum, Cardiff,

Cardiff, CF10 3LN Principality Stadium,

Westgate Street, Cardiff,

Radyr Local Centre, Cardiff

Music and Drama, North

Royal Welsh College of

Way, St Davids Centre, Cardiff, CF10 2ER Firing Line Cardiff Castle 0.6%

0.0%

0.0%

0.0%

0.0%

3.2%

4.4%

16.2%

0.3%

0.0%

0.8%

5.6%

0.0%

0.0%

0.0%

8.6%

0.0%

0.0%

44 10.9%

0.0%

0 0.0%

0

9

12

1

0

2 0.0%

0.0%

0.0%

0.0%

0.0%

2.9%

6.7%

1.9%

0.0%

0.0%

0 19.8%

0.0%

3

0

0

0

0.0%

0.0%

0.0%

0.0%

0.0%

4.2%

0.0%

0.0%

1.3%

3 20.1%

0

0

0 0.0%

0.0%

0.0%

0.0%

0.0%

0.0%

7 11.7%

6.3%

0.0%

0.0%

0.0%

0

0

34

0.0%

0.0%

0.0%

0.0%

0.0%

0.0%

0.0%

0.0%

1 17.1%

0 0.0%

0.0%

0.0%

0

0

0

0

0

0

0

0

3

0

0

0

Weighted:					101	110	exus i	'lai	ınıng			February 2	.023
	Total		Zone	1	Zone 2		Zone 3	3	Zone 4		Zone 5		
Road, Cardiff, CF10 3ER	0.50		~ 40.		0.004		0.004		4.504		0.004		
Sherman Theatre, Senghennydd Road, Cardiff, CF24 4YE	0.7%	2	5.4%	2	0.0%	0	0.0%	0	4.6%	0	0.0%	0	
St David's Hall, The Hayes, St Davids Centre, Cardiff, CF10 1AH	1.2%	3	0.0%	0	1.1%	0	1.5%	3	0.0%	0	0.8%	0	
Talbot Green Town Centre The Shed Gallery, Harold	0.0% 0.0%	0	0.0% 0.0%	0	0.0% 0.0%	0		0	0.0% 0.0%	0	0.0% 0.0%	0 0	
Street, Cardiff, CF24 1NZ Wales Millennium Centre, Bute Place, Cardiff, CF10	30.3%	82	35.0%	10	20.2%	9	30.6%	52	31.7%	3	43.0%	8	
5AL Whitewall Galleries, Town Wall, St Davids Centre, Cardiff, CF10 2EW	0.0%	0	0.0%	0	0.0%	0	0.0%	0	0.0%	0	0.0%	0	
Zone 4 Cowbridge Town Centre Kingfisher Gallery, Willow Walk, Cowbridge, CF71	0.0% 0.0%	0	0.0% 0.0%	0	0.0% 0.0%	0		0	0.0% 0.0%	0	0.0% 0.0%	0 0	
7EE Museum of Cowbridge, Town Hall Square,	0.0%	0	0.0%	0	0.0%	0	0.0%	0	0.0%	0	0.0%	0	
Cowbridge, CF71 7DD St Athan Village Centre	0.0%	0	0.0%	0	0.0%	0	0.0%	0	0.0%	0	0.0%	0	
Outside Survey Area Aber Valley Heritage Museum, Gwern Avenue, Senghenydd, Caerphilly, CF83 4HA	0.0%	0	0.0%	0	0.0%	0	0.0%	0	0.0%	0	0.0%	0	
Birmingham City Centre, B3 2QB	0.5%	1	0.0%	0	0.0%	0	0.8%	1	0.0%	0	0.0%	0	
Brecon Town Centre, LD3 7AL	0.4%	1	3.6%	1	0.0%	0	0.0%	0	0.0%	0	0.0%	0	
Bristol City Centre, BS1 4SB Bristol Hippodrome, St Augustine's Parade,	0.8% 0.6%	2 2	5.4% 0.0%	0	0.0% 3.7%	0 2		0	0.0% 0.0%	0	2.9% 0.0%	1 0	
Bristol, BS1 4UZ Caerleon Roman Fortress Baths, High Street, Caerleon, Newport, NP18 1AE	0.5%	1	0.0%	0	0.0%	0	0.8%	1	0.0%	0	0.0%	0	
Caerphilly Town Centre Central London / West End,	0.0% 4.5%	0 12	0.0% 2.0%	0 1	0.0% 7.4%	0		0 6	0.0% 9.1%	0 1	0.0% 9.0%	0 2	
WC2E 9JT Coliseum Theatre, Mount Pleasant Street, Trecynon,	0.0%	0	0.0%	0	0.0%	0	0.0%	0	0.0%	0	0.0%	0	
Aberdare, CF44 8NG Cynon Valley Museum Trust, Depot Road, Gadlys, Aberdare, CF44	0.0%	0	0.0%	0	0.0%	0	0.0%	0	0.0%	0	0.0%	0	
8DL Grand Pavilion, Esplanade,	0.2%	0	0.0%	0	1.1%	0	0.0%	0	0.0%	0	0.0%	0	
Porthcawl, CF36 3YW Guildford Town Centre, GU1 3RR	0.1%	0	1.0%	0	0.0%	0	0.0%	0	0.0%	0	0.0%	0	
Gwyn Hall, Orchard Street, Neath, SA11 1DU	0.0%	0	0.0%	0	0.0%	0	0.0%	0	0.0%	0	0.0%	0	
Janz Art, Well Street,	0.0%	0	0.0%	0	0.0%	0	0.0%	0	0.0%	0	0.0%	0	
Porthcawl, CF36 3BE Kidderminster Railway Museum, Station Approach, Comberton Hill, Kidderminster, DY10	0.4%	1	3.6%	1	0.0%	0	0.0%	0	0.0%	0	0.0%	0	
1QX Margam Stones Museum, Abbey Road, Port Talbot,	0.0%	0	0.0%	0	0.0%	0	0.0%	0	0.0%	0	0.0%	0	
SA13 2TA National Waterfront Museum, Oystermouth Road, Maritime Quarter, Swansea, SA1 3RD	0.0%	0	0.0%	0	0.0%	0	0.0%	0	0.0%	0	0.0%	0	
Neath Town Centre Newark Town Centre, NG24	0.0% 0.1%	0	0.0% 0.0%	0	0.0% 0.0%	0		0	0.0% 0.0%	0	0.0% 0.8%	0	
	J.1 /U		3.070		0.070	0	5.070		0.070	,	0.070		

												•
Tota	l	Zone 1	1	Zone 2	2	Zone	3	Zone 4		Zone	5	
0.0% 0.3%	0 1	0.0% 0.0%	0	0.0% 1.9%	0 1	0.0% 0.0%	0	0.0% 0.0%	0	0.0% 0.0%	0	
0.0%	0	0.0%	0	0.0%	0	0.0%	0	0.0%	0	0.0%	0	
0.0%	0	0.0%	0	0.0%	0	0.0%	0	0.0%	0	0.0%	0	
0.0%	0	0.0%	0	0.0%	0	0.0%	0	0.0%	0	0.0%	0	
0.0%	0	0.0%	0	0.0%	0	0.0%	0	0.0%	0	0.0%	0	
0.0%	0	0.0%	0	0.0%	0	0.0%	0	0.0%	0	0.0%	0	
0.0%	0	0.0%	0	0.0%	0	0.0%	0	0.0%	0	0.0%	0	
0.2% 0.0%	0	0.0% 0.0%	0	1.1% 0.0%	0	0.0% 0.0%	0	0.0% 0.0%	0	0.0% 0.0%	0	
0.00/	0	0.00/	0	0.00/	0	0.00/	0	0.00/	0	0.00/	0	
0.2%	0	0.0%	0	0.0%	0	0.0%	0	4.7%	0	0.0%	0	
0.0%	0	0.0%	0	0.0%	0	0.0%	0	0.0%	0	0.0%	0	
0.2%	0	0.0%	0	1.1%	0	0.0%	0	0.0%	0	0.0%	0	
0.0%	0	0.0%	0	0.0%	0	0.0%	0	0.0%	0	0.0%	0	
0.0%	0	0.0%	0	0.0%	0	0.0%	0	0.0%	0	0.0%	0	
0.3%	1	0.0%	0	1.9%	1	0.0%	0	0.0%	0	0.0%	0	
0.0%	0	0.0%	0	0.0%	0	0.0%	0	0.0%	0	0.0%	0	
0.3%	1	0.0%	0	1.9%	1	0.0%	0	0.0%	0	0.0%	0	
0.0%	0	0.0%	0	0.0%	0	0.0%	0	0.0%	0	0.0%	0	
0.00%	0	0.004	0	0.00%	0	0.00%	0	0.00%	0	0.004	0	
0.0%	0	0.0%	0	0.0%	0	0.0%	0	0.0%	0	0.0%	0	
0.0%	0	0.0%	0	0.0%	0	0.0%	0	0.0%	0	0.0%	0	
	271		28		41		160		10		10	
	236		43		45		54		36		58	
	0.0% 0.3% 0.0% 0.0% 0.0% 0.0% 0.0% 0.0%	0.3% 1 0.0% 0 0.0% 0 0.0% 0 0.0% 0 0.0% 0 0.0% 0 0.0% 0 0.0% 0 0.5% 1 0.2% 0 0.0% 0 0.2% 0 0.0% 0 0.3% 1 0.0% 0 0.3% 1 0.0% 0 0.3% 1 0.0% 0 0.3% 1 0.0% 0 0.3% 1 0.0% 0 0.3% 1 0.0% 0 0.3% 1 0.0% 0 0.3% 1	0.0% 0 0.0% 0.3% 1 0.0% 0.0% 0 0.0% 0.0% 0 0.0% 0.0% 0 0.0% 0.0% 0 0.0% 0.0% 0 0.0% 0.0% 0 0.0% 0.0% 0 0.0% 0.0% 0 0.0% 0.5% 1 0.0% 0.2% 0 0.0% 0.2% 0 0.0% 0.2% 0 0.0% 0.5% 1 0.0% 0.2% 0 0.0% 0.3% 1 0.0% 0.3% 1 0.0% 0.3% 1 0.0% 0.3% 1 0.0% 0.3% 1 0.0% 0.3% 1 0.0% 0.3% 1 0.0% 0.3% 1 0.0% 0.3% 1 0.0% 0.3% 1 0.0% 0.0% 0 0.0% 0.3% 1 0.0% 0.0% 0 0.0% 0.0% 0 0.0% 0.0% 0 0.0% 0.0% 0 0.0% 0.0% 0 0.0% 0.0% 0 0.0% 0.0% 0 0.0%	0.0% 0 0.5% 1 0.0% 0 0.2% 0 0.0% 0 0.2% 0 0.0% 0 0.2% 0 0.0% 0 0.2% 0 0.0% 0 0.2% 0 0.0% 0 0.2% 0 0.0% 0 0.3% 1 0.0% 0 0.0% 0 0.0% 0 0.3% 1 0.0% 0 0.3% 1 0.0% 0 0.3% 1 0.0% 0 0.3% 1 0.0% 0 0.3% 1 0.0% 0 0.0% 0 0.0% 0 0.3% 1 0.0% 0	0.0% 0 0.0% 0 0.0% 0.3% 1 0.0% 0 1.9% 0.0% 0 0.0% 0 0.0% 0.0% 0 0.0% 0 0.0% 0.0% 0 0.0% 0 0.0% 0.0% 0 0.0% 0 0.0% 0.0% 0 0.0% 0 0.0% 0.0% 0 0.0% 0 0.0% 0.0% 0 0.0% 0 0.0% 0.0% 0 0.0% 0 0.0% 0.0% 0 0.0% 0 0.0% 0.2% 0 0.0% 0 0.0% 0.2% 0 0.0% 0 0.0% 0.2% 0 0.0% 0 0.0% 0.2% 0 0.0% 0 0.0% 0.0% 0 0.0% 0 0.0% 0.0% 0 0.0% 0 0.0% 0.0% 0 0.0% 0 0.0%	0.0% 0 0.0% 0 0.0% 0 0.3% 1 0.0% 0 1.9% 1 0.0% 0 0.0% 0 0.0% 0 0.0% 0 0.0% 0 0.0% 0 0.0% 0 0.0% 0 0.0% 0 0.0% 0 0.0% 0 0.0% 0 0.0% 0 0.0% 0 0.0% 0 0.0% 0 0.0% 0 0.0% 0 0.0% 0 0.0% 0 0.0% 0 0.0% 0 0.0% 0 0.0% 0 0.0% 0 0.0% 0 0.0% 0 0.0% 0 0.0% 0 0.0% 0 0.2% 0 0.0% 0 0.0% 0 0.2% 0 0.0% 0 0.0% 0 0.0% 0 0.0% 0 0.0% 0 0.0% 0 0.0% 0	0.0% 0 0.0% 0 0.0% 0 0.0% 0.3% 1 0.0% 0 1.9% 1 0.0% 0.0% 0 0.0% 0 0.0% 0 0.0% 0.0% 0 0.0% 0 0.0% 0 0.0% 0.0% 0 0.0% 0 0.0% 0 0.0% 0.0% 0 0.0% 0 0.0% 0 0.0% 0.0% 0 0.0% 0 0.0% 0 0.0% 0.0% 0 0.0% 0 0.0% 0 0.0% 0.0% 0 0.0% 0 0.0% 0 0.0% 0.0% 0 0.0% 0 0.0% 0 0.0% 0.0% 0 0.0% 0 0.0% 0 0.0% 0.2% 0 0.0% 0 0.0% 0 0.0% 0.2% 0 0.0% 0 0.0% 0 0.0% 0.0% 0 0.0% 0	0.0% 0 0.0% 0 0.0% 0 0.0% 0 0.3% 1 0.0% 0 1.9% 1 0.0% 0 0.0% 0 0.0% 0 0.0% 0 0.0% 0 0.0% 0 0.0% 0 0.0% 0 0.0% 0 0.0% 0 0.0% 0 0.0% 0 0.0% 0 0.0% 0 0.0% 0 0.0% 0 0.0% 0 0.0% 0 0.0% 0 0.0% 0 0.0% 0 0.0% 0 0.0% 0 0.0% 0 0.0% 0 0.0% 0 0.0% 0 0.0% 0 0.0% 0 0.0% 0 0.0% 0 0.0% 0 0.0% 0 0.0% 0 0.0% 0 0.0% 0 0.0% 0 0.0% 0 0.0% 0 0.0% 0 0.0% 0 0.0%	0.0% 0 0.0%	0.0% 0 0.0%	0.0% 0 0.0% 0	0.0% 0 0.0%

	Tota	l	Zone	1	Zone	2	Zone	3	Zone	4	Zone	5
37 Which leisure facili	ties wou	ld yοι	ı like to	see n	nore of i	in the	area? [MR]				
Bars / pubs	5.6%	28	19.4%	12	0.8%	1	4.8%	13	6.8%	2	0.8%	0
Better shopping facilities	12.5%	63	21.5%	13	8.2%	8	11.5%	32	10.4%	2	18.2%	6
Bowling alley	2.0%	10	6.8%	4	1.6%	2	0.5%	1	11.7%	3	0.9%	0
Cinema	9.2%	46		17	1.6%	2	6.5%	18	27.7%	6	7.3%	3
Concert hall / venue	0.9%	5	1.7%	1	0.5%	0	0.8%	2	0.0%	0	2.9%	1
Cycle paths / area	4.6%	23	6.0%	4	0.0%	0	6.3%	18	4.0%	1	2.4%	1
Dance facilities	0.1%	0	0.0%	0	0.0%	0	0.0%	0	2.0%	0	0.0%	0
Extreme sports	1.4%	7	0.0%	0	0.0%	0	2.5%	7	0.0%	0	0.0%	0
Health and fitness (gym)	8.3%	42	4.2%	3	3.0%	3	11.2%	31	9.9%	2	6.9%	2
Hotels	0.2%	1	0.0%	0	0.0%	0	0.0%	0	0.0%	0	2.5%	1
ce rink	0.1%	0	0.5%	0	0.0%	0	0.0%	0	0.0%	0	0.0%	0
Karting	0.0%	0	0.0%	0	0.0%	0	0.0%	0	0.0%	0	0.0%	0
Leisure centre	3.8%	19	6.8%	4	6.9%	7	2.1%	6	6.6%	2	1.3%	0
More children facilities / activities	6.8%	34	12.0%	7	7.4%	8	4.4%	12	7.7%	2	14.6%	5
More sports facilities (football pitches, tennis courts)	1.7%	9	5.4%	3	0.8%	1	0.8%	2	0.0%	0	6.4%	2
Museum / art galleries	1.0%	5	3.1%	2	2.4%	2	0.0%	0	2.0%	0	0.5%	0
Skateboarding	0.0%	0	0.0%	0	0.0%	0	0.0%	0	0.7%	0	0.0%	0
ndoor soft play areas	0.4%	2	0.0%	0	0.0%	0	0.0%	0	5.9%	1	2.4%	1
Play spaces / park facilities	2.6%	13	3.3%	2	0.0%	0	3.8%	11	2.0%	0	0.0%	0
Paintballing	1.7%	9	2.5%	2	0.0%	0	2.5%	7	0.0%	0	0.0%	0
Restaurants	10.9%	55	17.2%	11	3.3%	3	11.3%	32	9.5%	2	19.4%	7
Swimming pool	6.7%	33	5.3%	3	11.0%	11	5.0%	14	17.0%	4	3.0%	1
Theatre	2.1%	11	3.4%	2	3.2%	3	1.3%	4	2.3%	1	3.4%	1
Bingo	0.0%	0	0.0%	0	0.0%	0	0.0%	0	0.0%	0	0.0%	0
Other	0.0%	0	0.0%	0	0.0%	0	0.0%	0	0.0%	0	0.0%	0
Bowls	0.5%	3	0.0%	0	0.0%	0	0.9%	3	0.0%	0	0.0%	0
Oog trails	0.3%	1	0.0%	0	0.8%	1	0.0%	0	0.0%	0	1.6%	1
Fishing	0.0%	0	0.0%	0	0.0%	0	0.0%	0	0.4%	0	0.0%	0
Golf ourse	0.2%	1	0.0%	0	0.8%	1	0.0%	0	0.0%	0	0.0%	0
More elderly facilities / activities	0.2%	1	0.0%	0	0.8%	1	0.0%	0	0.4%	0	0.0%	0
More teenage facilities / activities	0.4%	2	0.8%	1	0.0%	0	0.5%	1	0.0%	0	0.9%	0
Theme park	1.4%	7	0.0%	0	0.0%	0	2.5%	7	0.0%	0	0.0%	0
Wildlife park / zoo	1.4%	7	0.0%	0	0.0%	0	2.5%	7	0.0%	0	0.0%	0
Don't know)	4.3%	21	2.5%	2	8.7%	9	3.0%	8	3.1%	1	5.4%	2
Nothing)	49.9%	251	31.5%	19	56.9%	59	53.4%	149	30.2%	7	47.0%	17
Weighted base: Sample:		502 502		61 97		104 103		278 100		23 101		35 101
Q38 How do you norma Not asked to those that		when		j leisi	ure dest		ns?	100		101		101
Private Vehicle (car / van /	72.1%		72.5%	~	81.3%	65	70.5%	162	72.3%	16	59.6%	20
Motorcycle, scooter or moped; as passenger or driver; or taxi)	72.170	302	12.370	40	81.370	03	70.3%	102	12.370	10	39.0%	20
Bus, minibus or coach	5.2%	22	1.4%	1	11.6%	9	4.7%	11	0.8%	0	2.4%	1
Walk	9.0%	38	7.1%	4	6.5%	5	8.5%	20	13.6%	3	18.7%	6
Train	0.9%	4	2.0%	1	0.0%	0	1.0%	2	0.0%	0	1.7%	1
Bicycle	0.7%	3	0.0%	0	0.6%	0	1.0%	2	0.7%	0	0.0%	0
Mobility scooter / disability vehicle	0.0%	0	0.0%	0	0.0%	0	0.0%	0	0.0%	0	0.0%	0
VCITICIC												
Other	0.0%	0	0.0%	0	0.0%	0	0.0%	0	0.0%	0	0.0%	0
	0.0% 12.1%	0 51	0.0% 16.9%	0 9	0.0% 0.0%	0 0	0.0% 14.4%	0 33	0.0% 12.6%	0 3	0.0% 17.5%	0 6

	Tota	ıl	Zone	1	Zone	2	Zone 3		Zone Zone		Zone	5
Q39 Which other comr	nunity fac	ilities	and bu	sines	ses wou	ıld yo	u like to	see i	see in the ar		MR]	
Hotels	5.3%	27	16.7%	10	2.5%	3	2.5%	7	5.4%	1	16.1%	6
Cultural centres	12.3%	62	16.3%	10	3.3%	3	13.3%	37	6.3%	1	28.5%	10
Religious institutions	0.7%	4	0.0%	0	1.6%	2	0.0%	0	0.4%	0	5.6%	2
Tourist attractions	16.7%	84	38.1%	23	5.8%	6	14.9%	41	18.5%	4	24.8%	9
Other	0.0%	0	0.0%	0	0.0%	0	0.0%	0	0.0%	0	0.0%	0
Bank	0.5%	3	0.0%	0	2.1%	2	0.0%	0	1.3%	0	0.9%	0
Discount food retailers	0.3%	2	0.0%	0	1.6%	2	0.0%	0	0.0%	0	0.0%	0
Health facilities / leisure facilities	0.5%	3	0.0%	0	0.8%	1	0.5%	1	2.1%	0	0.5%	0
Library	0.4%	2	0.0%	0	0.8%	1	0.5%	1	0.0%	0	0.0%	0
Non-food shops	2.8%	14	3.7%	2	6.4%	7	1.4%	4	3.8%	1	0.9%	0
Post office	0.0%	0	0.0%	0	0.0%	0	0.0%	0	0.0%	0	0.5%	0
Pub / bars / cafes / restaurants	2.5%	13	2.5%	2	1.2%	1	3.3%	9	2.6%	1	0.0%	0
Recycling centre	0.1%	0	0.0%	0	0.0%	0	0.0%	0	2.1%	0	0.0%	0
Sports facilities	0.3%	1	0.0%	0	0.0%	0	0.5%	1	0.0%	0	0.0%	0
Supermarket	0.8%	4	0.0%	0	1.6%	2	0.8%	2	1.3%	0	0.0%	0
Youth Clubs	0.0%	0	0.0%	0	0.0%	0	0.0%	0	0.4%	0	0.0%	0
(None)	58.6%	294	44.3%	27	65.9%	68	61.1%	170	48.9%	11	47.8%	17
(Don't know)	7.9%	39	0.5%	0	9.8%	10	9.1%	25	12.4%	3	2.2%	1
Weighted base:		502		61		104		278		23		35
Sample:		502		97		103		100		101		101
GEN Gender of respon	dent.											
Male	34.9%	175	29.9%	18	46.7%	48	32.6%	91	29.7%	7	30.5%	11
Female	65.1%	327	70.1%	43	53.3%	55	67.4%	187	70.3%	16	69.5%	25
Weighted base:		502		61		104		278		23		35
Sample:		502		97		103		100		101		101
Sample.		302		21		103		100		101		101
AGE Could I ask how o	ld you are	plea	se?									
18 – 24 years	5.3%	27	5.0%	3	7.2%	7	4.9%	14	7.9%	2	2.4%	1
25 – 34 years	17.8%	89	17.4%	11	9.6%	10	19.4%	54	29.6%	7	21.8%	8
35 – 44 years	19.5%	98	20.7%	13	10.0%	10	22.8%	63	22.6%	5	17.7%	6
45 – 54 years	16.0%	80	14.9%	9	28.7%	30	11.3%	31	13.1%	3	19.3%	7
55 – 64 years	18.9%	95	20.5%	13	25.3%	26	17.6%	49	9.1%	2	13.6%	5
65+ years	22.5%	113	21.7%	13	19.1%	20	24.0%	67	17.6%	4	25.3%	9
(Refused)	0.0%	0	0.0%	0	0.0%	0	0.0%	0	0.0%	0	0.0%	0
,		502				104		270		22		
Weighted base:		502		61 97		104		278		23		35 101
Sample:		502		97		103		100		101		101

Vale of Glamorgan Household Survey for Nexus Planning

	Total		Zone	1	Zone	2	Zone	3	Zone	4	Zone	5
PC Postcode Sector:												
	0.40/	2	0.00/	0	0.00/	0	0.00/	2	0.00/	0	0.00/	0
CF10 3 CF10 5	0.4% 6.8%	2 34	0.0% 0.0%	0	0.0% 0.0%	0	0.8% 12.4%	2 34	0.0% 0.0%	0	0.0% 0.0%	0
CF11 8	3.0%	15	0.0%	0	0.0%	0	5.4%	15	0.0%	0	0.0%	0
F11 9	1.2%	6	0.0%	0	0.0%	0	2.2%	6	0.0%	0	0.0%	0
F14 1	3.0%	15	0.0%	0	0.0%	0	5.4%	15	0.0%	0	0.0%	0
F14 2	1.2%	6	0.0%	0	0.0%	0	2.2%	6	0.0%	0	0.0%	0
F15 7	2.4%	12	0.0%	0	0.0%	0	4.3%	12	0.0%	0	0.0%	0
F15 8	1.3%	7	0.0%	0	0.0%	0	2.4%	7	0.0%	0	0.0%	0
F15 9	2.2%	11	0.0%	0	0.0%	0	4.0%	11	0.0%	0	0.0%	0
F23 5 F24 0	0.7% 0.3%	4 1	0.0% 0.0%	0	0.0% 0.0%	0	1.3% 0.5%	4 1	0.0% 0.0%	0	0.0% 0.0%	0
F24 1	0.4%	2	0.0%	0	0.0%	0	0.8%	2	0.0%	0	0.0%	0
F24 2	1.0%	5	0.0%	0	0.0%	0	1.7%	5	0.0%	0	0.0%	0
F31 1	1.5%	8	0.0%	0	7.4%	8	0.0%	0	0.0%	0	0.0%	0
F31 2	2.8%	14	0.0%	0	13.4%	14	0.0%	0	0.0%	0	0.0%	0
F31 3	0.3%	1	0.0%	0	1.2%	1	0.0%	0	0.0%	0	0.0%	0
F31 4	2.4%	12	0.0%	0	11.6%	12	0.0%	0	0.0%	0	0.0%	0
F31 5	1.6%	8	0.0%	0	7.7%	8	0.0%	0	0.0%	0	0.0%	0
F32 0 F32 9	1.3% 2.8%	6 14	0.0% 0.0%	0	6.1% 13.8%	6 14	0.0% 0.0%	0	0.0% 0.0%	0	0.0% 0.0%	0
F35 5	0.7%	4	0.0%	0	3.4%	4	0.0%	0	0.0%	0	0.0%	0
F35 6	1.1%	5	0.0%	0	5.1%	5	0.0%	0	0.0%	0	0.0%	ő
F37 1	0.7%	4	0.0%	0	0.0%	0	1.3%	4	0.0%	0	0.0%	0
F37 5	2.6%	13	0.0%	0	0.0%	0	4.7%	13	0.0%	0	0.0%	0
F38 1	4.2%	21	0.0%	0	0.0%	0	7.6%	21	0.0%	0	0.0%	0
F38 2	4.2%	21	0.0%	0	0.0%	0	7.5%	21	0.0%	0	0.0%	0
39 8	2.8%	14	0.0%	0	13.3%	14	0.0%	0	0.0%	0	0.0%	0
5 1 5 2	1.5% 1.1%	8	0.0% 0.0%	0	0.0% 0.0%	0	2.8% 2.1%	8 6	0.0% 0.0%	0	0.0% 0.0%	0
5 3	2.7%	14	0.0%	0	0.0%	0	5.0%	14	0.0%	0	0.0%	0
5 4	2.8%	14	0.0%	0	0.0%	0	5.1%	14	0.0%	0	0.0%	0
75 5	5.2%	26	0.0%	0	0.0%	0	9.3%	26	0.0%	0	0.0%	0
F5 6	0.8%	4	6.2%	4	0.0%	0	0.0%	0	0.0%	0	0.0%	0
61 1	0.8%	4	0.0%	0	0.0%	0	0.0%	0	17.3%	4	0.0%	0
61 2	1.0%	5	0.0%	0	0.0%	0	0.0%	0	20.7%	5	0.0%	0
62 3	3.0%	15	24.5%	15	0.0%	0	0.0%	0	0.0%	0	0.0%	0
662 4 662 5	1.2%	6 5	0.0% 8.7%	0 5	0.0%	0	0.0%	0	25.3% 0.0%	6 0	0.0% 0.0%	0
62 6	1.1% 1.4%	7	11.5%	7	0.0% 0.0%	0	0.0% 0.0%	0	0.0%	0	0.0%	0
62 7	1.0%	5	7.9%	5	0.0%	0	0.0%	0	0.0%	0	0.0%	0
62 8	1.1%	6	9.2%	6	0.0%	0	0.0%	0	0.0%	0	0.0%	0
F62 9	0.7%	3	5.6%	3	0.0%	0	0.0%	0	0.0%	0	0.0%	0
F63 1	1.2%	6		6		0	0.0%	0		0	0.0%	0
F63 2	0.8%	4	6.5%	4	0.0%	0	0.0%	0	0.0%	0	0.0%	0
F63 3	0.2%	1	1.8%	1	0.0%	0	0.0%	0	0.0%	0	0.0%	0
F63 4 F64 1	1.0% 0.7%	5	8.6% 0.0%	5	0.0% 0.0%	0	0.0% 0.0%	0	0.0% 0.0%	0	0.0% 9.3%	0
F64 2	2.2%	11	0.0%	0	0.0%	0	0.0%	0	0.0%	0	31.6%	11
F64 3	1.2%	6	0.0%	0	0.0%	0	0.0%	0	0.0%	0	16.6%	6
F64 4	1.8%	9	0.0%	0	0.0%	0	0.0%	0	0.0%	0	25.4%	9
F64 5	1.2%	6	0.0%	0	0.0%	0	0.0%	0	0.0%	0	17.1%	6
F71 7	1.7%	9	0.0%	0	0.0%	0	0.0%	0	36.6%	9	0.0%	0
F72 8	2.6%	13	0.0%	0	0.0%	0	4.7%	13	0.0%	0	0.0%	0
F72 9	3.5%	17	0.0%	0	16.9%	17	0.0%	0	0.0%	0	0.0%	0
F83 2	3.7%	19	0.0%	0	0.0%	0	6.7%	19	0.0%	0	0.0%	0
eighted base:		502		61		104		278		23		35
mple:		502		97		103		100		101		101
QUOTA Zone:												
Cone 1	12.2%		100.0%	61	0.0%	0	0.0%	0	0.0%	0	0.0%	0
Cone 2	20.6%	104	0.0%		100.0%	104	0.0%	0	0.0%	0	0.0%	0
one 3 one 4	55.4% 4.7%	278	0.0%	0	0.0%	0	100.0%	278	0.0% 100.0%	0 23	0.0% 0.0%	0
one 5	4.7% 7.1%	23 35	0.0% 0.0%	0	0.0% 0.0%	0	0.0% 0.0%	0	0.0%		100.0%	0 35
	7.1/0		0.070		0.070		3.070		5.070		200.070	
Veighted base: ample:		502 502		61 97		104 103		278 100		23 101		35 101
p10.		502		,,		100		100		101		101

Appendix 2:

Data Tabulations
By Q23 (Weighted)

Weighted:

Page 144 February 2023

Vale of Glamorgan Household Survey for Nexus Planning

Total Q23: Barry - Q23: Barry - Q23: Q23: Llantwit Q23: Penarth Holton Road High Street Cowbridge Major District District Centre Centre

I would now like to ask you some questions about your views on certain Town Centres as a place for shopping, leisure activities, and using other other town centre services.

Q23	Which of these centres do you visit most often?

Barry - Holton Road	6.6%	33 1	100.0%	33	0.0%	0	0.0%	0	0.0%	0	0.0%	0	
Barry - High Street	8.7%	44	0.0%	0	100.0%	44	0.0%	0	0.0%	0	0.0%	0	
Cowbridge District Centre	16.1%	81	0.0%	0	0.0%	0	100.0%	81	0.0%	0	0.0%	0	
Llantwit Major District	3.4%	17	0.0%	0	0.0%	0	0.0%	0	100.0%	17	0.0%	0	
Centre													
Penarth District Centre	26.1%	131	0.0%	0	0.0%	0	0.0%	0	0.0%	0	100.0%	131	
(None of these)	39.1%	196	0.0%	0	0.0%	0	0.0%	0	0.0%	0	0.0%	0	
Weighted base:		502		33		44		81		17		131	
Sample:		502		58		46		97		52		112	

Q24 Apart from (CENTRE MENTIONED AT Q23), which of the other centres do you visit second most often?

Not asked to those who said 'None of these' at Q23

Barry - Holton Road	10.1%	31	0.0%	0	45.7%	20	3.4%	3	8.2%	1	5.1%	7
Barry - High Street	21.6%	66	27.5%	9	0.0%	0	3.3%	3	2.0%	0	41.0%	54
Cowbridge District Centre	16.4%	50	4.3%	1	13.1%	6	2.1%	2	37.3%	6	26.6%	35
Llantwit Major District	5.3%	16	18.7%	6	0.0%	0	12.5%	10	0.0%	0	0.0%	0
Centre												
Penarth District Centre	9.9%	30	22.5%	7	9.6%	4	20.9%	17	4.5%	1	0.8%	1
(Nowhere else)	36.7%	112	26.9%	9	31.6%	14	57.8%	47	48.0%	8	26.4%	35
Weighted base:		306		33		44		81		17		131
Sample:		365		58		46		97		52		112

Q24X Composite of Q23 & Q24 combined: [MR]

Barry - Holton Road	12.7%	64	100.0%	33	45.7%	20	3.4%	3	8.2%	1	5.1%	7
Barry - High Street	21.8%	109	27.5%	9	100.0%	44	3.3%	3	2.0%	0	41.0%	54
Cowbridge District Centre	25.7%	129	4.3%	1	13.1%	6	100.0%	81	37.3%	6	26.6%	35
Llantwit Major District	6.7%	33	18.7%	6	0.0%	0	12.5%	10	100.0%	17	0.0%	0
Centre												
Penarth District Centre	32.0%	160	22.5%	7	9.6%	4	20.9%	17	4.5%	1	100.0%	131
(None of these)	39.1%	196	0.0%	0	0.0%	0	0.0%	0	0.0%	0	0.0%	0
Weighted base:		502		33		44		81		17		131
Sample:		502		58		46		97		52		112

Q25 How do you usually travel to (CENTRE MENTIONED IN Q23)?

Not asked to those who said 'None of these' at Q23

Car / van / Motorcycle, scooter or moped (as driver or passenger)	75.8%	232	69.4%	23	76.1%	33	92.6%	75	71.8%	12	67.4%	88
Bus (including the busway or guided bus), minibus or coach	6.6%	20	21.7%	7	0.0%	0	1.0%	1	2.0%	0	9.1%	12
Walk	7.9%	24	8.5%	3	11.4%	5	2.9%	2	23.0%	4	7.6%	10
Taxi	0.1%	0	0.0%	0	0.0%	0	0.0%	0	0.0%	0	0.2%	0
Train	3.1%	9	0.5%	0	0.0%	0	0.0%	0	0.0%	0	7.1%	9
Bicycle	0.9%	3	0.0%	0	0.0%	0	2.8%	2	3.2%	1	0.0%	0
Mobility scooter / disability vehicle	0.0%	0	0.0%	0	0.0%	0	0.0%	0	0.0%	0	0.0%	0
Other	0.0%	0	0.0%	0	0.0%	0	0.0%	0	0.0%	0	0.0%	0
(Don't know / varies)	5.6%	17	0.0%	0	12.6%	5	0.7%	1	0.0%	0	8.5%	11
Weighted base:		306		33		44		81		17		131
Sample:		365		58		46		97		52		112

Vale of Glamorgan Household Survey for Nexus Planning

Page 145 February 2023

	Total	I	Q23: Bai Holton R				Q23: Cowbrid Distric Centro	lge :	Q23: Llar Major Dis Centr	strict	Q23: Per Distri Centi	ct
Q26 What do you like mo Not asked to those who					ONED IN	N Q23)?					
Nice atmosphere / friendly	14.4%	44	0.0%	0	3.0%	1	2.2%	2	19.4%	3	28.7%	38
people Attractive environment / nice place	13.7%	42	11.7%	4	4.5%	2	25.5%	21	9.2%	2	10.5%	14
Close to home	12.7%	39	37.1%	12	9.4%	4	6.6%	5	25.2%	4	9.8%	13
Shops - good range of independent shops	10.5%	32	1.5%	1	13.0%	6	15.4%	12		0	10.4%	14
Familiar / know where everything is	10.2%	31	0.9%	0		17	3.0%	2		0	8.4%	11
Shops - good range of supermarkets	5.0%	15	4.9%	2	0.0%	0	16.9%	14		0	0.0%	0
Good cafés / restaurants	4.7%	14	0.0%	0		1	11.3%	9		1	2.6%	3
Close to work / en route to work	4.0%	12	0.0%	0	0.0%	0	1.2%	1		0	8.6%	11
Shops - good range of non-food shops generally	3.1%	9	5.7%	2	4.5%	2	3.4%	3		2	0.5%	1
Good for a day out	2.3%	7	0.0%	0	0.0%	0	0.0%	0		0	5.4%	7
Close to family / friends	2.2%	7	0.0%	0	15.5%	7	0.0%	0		0	0.0%	0
Close to other facilities and shops	2.2%	7	0.0%	0	0.0%	0	0.0%	0		0	5.2%	7
Shops - good range of 'high street' retailers Parking - it's easy to find a	1.6%	5 4	14.1% 3.3%	5 1	0.0% 2.9%	0	0.1%	0		0	0.0%	0
space Traditional / quaint	1.1%	3	0.0%	0	1.1%	1	3.1%	2		0	0.2%	0
Quiet / not busy	0.9%	3	0.0%	0	0.0%	0	1.7%	1		0	1.0%	1
Good layout / shops close together	0.8%	3	0.0%	0	0.0%	0	0.1%	0		1	1.5%	2
Shops - good range of bakers / butchers / greengrocers	0.7%	2	3.1%	1	2.5%	1	0.0%	0	0.0%	0	0.0%	0
You can get everything you need there	0.6%	2	3.9%	1	0.0%	0	0.1%	0	0.0%	0	0.5%	1
Parking - it's free	0.6%	2	0.0%	0	1.1%	1	0.1%	0	7.2%	1	0.0%	0
Good disabled access	0.5%	2	0.0%	0	0.0%	0	0.0%	0		0	1.2%	2
Good market	0.5%	2	0.9%	0	0.0%	0	1.6%	1		0	0.0%	0
Good for financial services (e.g. banks / building societies)	0.5%	2	3.3%	1	0.0%	0	0.0%	0	0.0%	0	0.4%	1
Shops - good range of clothing shops	0.4%	1	0.0%	0	0.0%	0	1.6%	1	0.0%	0	0.0%	0
Easy to get to by bus	0.4%	1	0.9%	0	0.0%	0	0.0%	0	2.7%	0	0.2%	0
Good pubs / bars	0.3%	1	0.0%	0	0.0%	0	0.0%	0	0.0%	0	0.7%	1
History / heritage	0.3%	1	0.0%	0	0.0%	0	1.0%	1	0.0%	0	0.0%	0
Easy to get to by car	0.2%	1	0.5%	0	0.0%	0	0.0%	0		0	0.0%	0
Good leisure facilities (e.g. leisure centres, cinema, health and fitness clubs, etc)	0.2%	1	0.0%	0	0.0%	0	0.2%	0	0.0%	0	0.4%	0
Shops - good range of quality shops	0.2%	1	0.0%	0	1.3%	1	0.0%	0	0.0%	0	0.0%	0
Feels safe	0.2%	0	0.0%	0		0	0.6%	0		0	0.0%	0
Clean streets / well maintained	0.2%	0	0.0%	0		0	0.6%	0		0	0.0%	0
Shops - good range of affordable shops	0.2%	0	0.0%	0		0	0.6%	0		0	0.0%	0
Good range of other services (e.g. library, hairdresser, vets etc.)	0.1%	0	0.0%	0	0.0%	0	0.0%	0	1.7%	0	0.1%	0
(Don't know)	1.8%	5	0.9%	0	0.0%	0	0.6%	0	0.5%	0	3.4%	4
(Nothing)	1.6%	5	7.4%	2	0.7%	0	1.7%	1		0	0.5%	1
Weighted base:		306		33		44		81		17		131
Sample:		365		58		46		97		52		112

Vale of Glamorgan Household Survey for Nexus Planning

Page 146
February 2023

Weighted:	for Nexus Planning											
	Total		Q23: Bar Holton R	•	•	•	Q23 Cowbri Distri Centi	dge I ct	Q23: Llar Major Dis Centr	strict	Q23: Per Distri Centr	ct
Q27 Why do you like leas					NED IN	Q23)	? [MR]					
Parking - not enough spaces available	28.3%	87	8.1%	3	33.2%	15	25.5%	21	0.0%	0	37.2%	49
Too many empty shops Not enough / poor quality	10.0% 5.4%	30 17	36.9% 0.0%	12 0	20.7% 5.6%	9 2	3.9% 0.0%	3 0	0.0% 0.5%	0	4.7% 10.7%	6 14
public toilets Shops - need more 'high street' retailers	5.4%	17	10.3%	3	28.7%	13	0.6%	0	0.0%	0	0.1%	0
Shops - need more quality shops	5.0%	15	1.5%	1	17.8%	8	0.0%	0	0.5%	0	5.3%	7
Too many charity shops Shops - need more	4.5% 3.8%	14 12	17.2% 5.7%	6 2	12.0% 1.1%	5 1	0.4% 8.7%	0 7	0.0% 2.7%	0	1.9% 1.2%	3 2
independent shops Shops - need more affordable	3.6%	11	1.5%	1	0.0%	0	2.9%	2	5.5%	1	5.6%	7
shops Traffic congestion	3.2%	10	0.0%	0	0.0%	0	4.7%	4	0.9%	0	4.4%	6
Shops - need more / better range of non-food shops generally	3.1%	9	15.5%	5	3.1%	1	0.8%	1	3.7%	1	1.3%	2
Shops - need more / better clothes shops	3.0%	9	5.4%	2	9.5%	4	3.3%	3	2.7%	0	0.0%	0
Dirty streets / poorly maintained	2.5%	8	14.6%	5	4.9%	2	0.0%	0	2.7%	0	0.2%	0
Shops - need more / better range of supermarkets	2.5%	8	3.0%	1	0.0%	0	0.2%	0	37.4%	6	0.0%	0
Lack of pedestrianised areas	2.5%	8	0.0%	0	0.0%	0	0.6%	0	0.0%	0	5.4%	7
Too many takeaways	2.1%	6	0.9%	0		6	0.0%	0	0.0%	0	0.0%	0
Poor disabled access	1.4%	4	4.8%	2		0	0.0%	0	0.0%	0	2.0%	3
Not enough / poor quality pubs / bars	1.4%	4	9.6%	3	0.0%	0	1.2%	1	0.0%	0	0.0%	0
Poor atmosphere / unfriendly people	1.2%	4		4	0.0%	0	0.2%	0	0.0%	0	0.0%	0
Not enough financial services (e.g. banks / building societies)	1.2%	4	5.9%	2	0.0%	0	0.7%	1	0.0%	0	0.8%	1
Needs an update / revamp	1.2%	4	5.9%	2	0.0%	0	1.7%	1	1.0%	0	0.0%	0
Parking - no free parking	1.0%	3	4.8%	2	0.0%	0	0.6%	0	0.0%	0	0.7%	1
Lack of security / don't feel safe	0.9%	3	7.9%	3		0	0.0%	0	0.0%	0	0.1%	0
Parking - expensive parking Not enough / poor quality	0.9% 0.8%	3	0.0% 4.6%	0 2	0.0% 0.0%	0	2.2% 1.2%	2 1	0.0% 0.5%	0	0.7% 0.0%	1
cafés / restaurants Hard to get to by train	0.8%	2	0.0%	0	0.0%	0	0.0%	0	0.0%	0	1.9%	2
Not attractive / poor environment	0.7%	2	4.6%	2	1.3%	1	0.0%	0	0.0%	0	0.0%	0
Not enough leisure facilities (e.g. leisure centres, cinema, health and fitness clubs, etc)	0.6%	2	0.0%	0	2.3%	1	1.1%	1	0.0%	0	0.0%	0
Hard to get to by bus	0.6%	2	0.0%	0	0.0%	0	2.2%	2	0.0%	0	0.0%	0
Pavements are uneven	0.5%	2	0.0%	0		0	0.0%	0	0.0%	0	1.2%	2
Too many loading bays	0.5%	2	0.0%	0	0.0%	0	0.0%	0	0.0%	0	1.2%	2
Poor nightlife	0.3%	1	0.0%	0	0.0%	0	1.2%	1	0.0%	0	0.0%	0
Too many cafes	0.2%	1	0.0%	0	0.0%	0	0.0%	0	0.0%	0	0.4%	1
Shops - need more bakers / butchers / greengrocers	0.2%	1	1.5%	1	0.0%	0	0.0%	0	0.0%	0	0.0%	0
Too far away	0.2%	1	0.0%	0		0	0.6%	1	0.0%	0	0.0%	0
Poor layout / shops too far apart	0.2%	0	1.5%	0		0	0.0%	0	0.0%	0	0.0%	0
More pedestrian crossings Shops - need longer opening hours / more open on Sundays	0.2% 0.2%	0	0.0% 0.0%	0		0	0.0% 0.0%	0	2.7% 2.7%	0	0.0% 0.0%	0
Not enough / poor quality seating areas	0.1%	0	0.9%	0	0.0%	0	0.0%	0	0.0%	0	0.0%	0
No petrol station	0.1%	0	0.0%	0	0.0%	0	0.0%	0	0.9%	0	0.0%	0
Too busy / noisy	0.0%	0	0.0%	0	0.0%	0	0.0%	0	0.5%	0	0.0%	0
Hard to get to by car	0.0%	0	0.0%	0	0.0%	0	0.0%	0	0.5%	0	0.0%	0
Not enough health facilities	0.0%	0	0.0%	0	0.0%	0	0.0%	0	0.5%	0	0.0%	0
(Nothing)	28.5%	87	26.1%	9		9	50.3%	41	36.6%	6	17.0%	22
(Don't know)	0.2%	1	0.0%	0	0.0%	0	0.0%	0	3.4%	1	0.0%	0

Weighted:

Page 147 February 2023

Vale of Glamorgan Household Survey for Nexus Planning

	Total		Q23: Barry - High Street		Q23: Llantwit (Major District Centre	Q23: Penarth District Centre
Weighted base:	306	33	3 44	8	1 17	131
Sample:	365	58	3 46	9	7 52	112

Q28 Are there any measures that would encourage you to visit (CENTRE MENTIONED IN Q23), more often? [MR]

Not	asked	to	those	who	said	'None	ot	these'	at	023

Not asked to those who	said 'Nor	ne of th	ese' at Q	23	,						,,	
More parking	32.1%	98	8.6%	3	42.0%	18	20.0%	16	3.2%	1	45.9%	60
Increased general choice and	12.7%	39	34.2%	11	13.4%	6	15.0%	12	11.3%	2	5.8%	8
range of shops	12.770	37	31.270		13.170	Ü	13.070		11.570	_	5.070	Ü
Improved quality of shops	6.9%	21	8.1%	3	31.3%	14	1.6%	1	19.8%	3	0.0%	0
Improved quanty of shops	6.7%	21	10.0%	3	5.6%	2	10.8%	9	0.0%	0	4.7%	6
within the town centre	0.770		10.070		21070	_	10.070		0.070	Ü	,,0	Ü
Improved leisure facilities	5.0%	15	4.6%	2	7.8%	3	1.7%	1	5.9%	1	6.1%	8
Better environment	2.3%	7	16.7%	5	1.3%	1	0.0%	0	2.6%	0	0.4%	0
Increased public transport	1.9%	6	1.4%	0	5.1%	2	3.4%	3	0.0%	0	0.4%	1
Improved food shops within	1.8%	5	3.9%	1	2.9%	1	1.0%	1	11.6%	2	0.0%	0
the town centre	-10,1			_		_		_		_	,.	_
Better security	1.4%	4	12.7%	4	0.0%	0	0.0%	0	0.0%	0	0.0%	0
Improved street cleaning	1.2%	4	4.8%	2	4.1%	2	0.0%	0	0.9%	0	0.0%	0
Discount foodstores within	1.1%	3	0.0%	0	0.0%	0	0.1%	0	7.2%	1	1.6%	2
the town centre												
Cheaper parking	1.1%	3	1.7%	1	0.0%	0	3.5%	3	0.0%	0	0.0%	0
Longer opening hours	0.6%	2	0.9%	0	0.0%	0	0.2%	0	2.7%	0	0.7%	1
Better street maintenance	0.5%	2	3.1%	1	0.7%	0	0.1%	0	0.0%	0	0.1%	0
Reduce business rates	0.4%	1	0.9%	0	1.1%	1	0.0%	0	0.0%	0	0.4%	1
Improved market	0.4%	1	0.9%	0	0.0%	0	1.0%	1	0.0%	0	0.0%	0
More pedestrianisation	0.2%	1	0.0%	0	0.0%	0	0.0%	0	0.0%	0	0.4%	1
Less charity shops	0.2%	1	0.0%	0	0.0%	0	0.6%	1	0.0%	0	0.0%	0
Less empty shops	0.2%	1	0.0%	0	0.0%	0	0.6%	1	0.0%	0	0.0%	0
More affordable shops	0.2%	0	0.0%	0	0.0%	0	0.0%	0	2.7%	0	0.0%	0
Better food store provision	0.2%	0	0.0%	0	0.0%	0	0.0%	0	2.7%	0	0.0%	0
More / better health facilities	0.2%	0	0.0%	0	0.0%	0	0.6%	0	0.0%	0	0.0%	0
More pedestrian crossings	0.2%	0	0.0%	0	0.0%	0	0.0%	0	2.7%	0	0.0%	0
More financial institutions	0.1%	0	0.3%	0	0.0%	0	0.0%	0	0.0%	0	0.2%	0
More independent shops	0.1%	0	0.0%	0	0.0%	0	0.1%	0	0.5%	0	0.1%	0
Reduce toll road prices	0.1%	0	0.0%	0	0.0%	0	0.0%	0	1.8%	0	0.0%	0
More high street retailers /	0.1%	0	0.9%	0	0.0%	0	0.0%	0	0.0%	0	0.0%	0
department stores												
More seating areas	0.1%	0	0.0%	0	0.0%	0	0.0%	0	0.5%	0	0.1%	0
Less cafes	0.1%	0	0.0%	0	0.0%	0	0.0%	0	0.0%	0	0.1%	0
More disabled parking	0.0%	0	0.0%	0	0.2%	0	0.0%	0	0.0%	0	0.0%	0
Better public toilets / open public toilets	0.0%	0	0.0%	0	0.0%	0	0.0%	0	0.5%	0	0.0%	0
(Nothing)	30.7%	94	31.4%	10	19.4%	8	52.8%	43	35.2%	6	20.2%	26
(Don't know)	0.3%	1	0.0%	0	0.0%	0	0.0%	0	0.5%	0	0.7%	1
Weighted base:		306		33		44		81		17		131
Sample:		365		58		46		97		52		112
*												

Appendix 3:

Sample Questionnaire

JN: 020A23

The Vale of Glamorgan Council - Retail Capacity Study:

Good morning / afternoon / evening, I am from NEMS market research, an independent market research company, and we are conducting a short survey in your area on behalf of The Vale of Glamorgan Council about shopping and leisure habits. Do you have time to answer some questions please? It will take about 6-7 minutes.

QΑ Are you the person responsible, or jointly responsible, for the main food shopping in your household?

> Yes No

> > IF 'YES' - CONTINUE INTERVIEW.

IF 'NO' - ASK, COULD I SPEAK TO THE PERSON WHO IS RESPONSIBLE FOR MOST OF THE FOOD SHOPPING, IF NOT AVAILABLE THANK AND CLOSE INTERVIEW

READ OUT: We now have a few questions about where you go Food shopping. In answering these questions the location may be a store, a town, a specific road or area, or it could be the internet

Q01 Where did you last undertake your main food and grocery shopping?

DO NOT READ OUT. ONE ANSWER ONLY.

#CONV Convenience List

NOT ASKED TO THOSE WHO SAID "INTERNET / DELIVERY" AT Q01

How do you normally travel to (STORE / LOCATION MENTIONED AT Q01)? Q02

DO NOT READ OUT. ONE ANSWER ONLY.

- 1 Private Vehicle (car / van / Motorcycle, scooter or moped; as passenger or driver; or taxi)
- 2 Bus (including the busway or guided bus), minibus or coach
- 3 Walk
- 4 Train
- 5 Bicvcle
- 6 Mobility scooter / disability vehicle
- Other (PLEASE WRITE IN) 7
- 8 (Don't know / varies)

NOT ASKED TO THOSE WHO SAID "INTERNET / DELIVERY" AT Q01

Q03 How long did your last journey to (STORE / LOCATION MENTIONED AT Q01) take?

DO NOT PROMPT. ONE ANSWER ONLY.

- Amount of time taken to nearest whole minute (PLEASE WRITE IN) Х
- (Don't know / can't remember)
- z (Refused)

How much did you spend on your last main food and grocery shopping at (STORE MENTIONED AT Q01)? DO NOT PROMPT. ONE ANSWER ONLY. Q04

- To the nearest £: (PLEASE WRITE IN)
- (Don't know / can't remember)
- 7 (Refused)

How often do you do your main food shopping at (STORE MENTIONED AT Q01)? DO NOT PROMPT. ONE ANSWER ONLY. Q05

- 7 times a week
- 4-6 times a week
- 2 3 4 5 2-3 times a week Once a week
- Once a fortnight
- Once a month
- Less than once a month
- 6 7 8 Have only used once
- 9 (Don't know / varies)

Do you make 'top up' shopping trips in between your main food shopping trip? Top up grocery shopping includes 'basket 006 shops' in foodstores, purchases from speciality retailers such as bakers, butchers and greengrocers, and snacks bought

from shops.
DO NOT READ OUT. ONE ANSWER ONLY.

- Yes
- 2 No

ASKED TO THOSE WHO DO TOP UP SHOPPING AT Q06

Where did you last undertake your 'top up' shopping? Q07

DO NOT READ OUT. ONE ANSWER ONLY.

#CONV Convenience List

How much did you spend on your last top-up food and grocery shopping at (STORE MENTIONED AT Q07)? DO NOT PROMPT. ONE ANSWER ONLY. 008 To the nearest £: (PLEASE WRITE IN) Х (Don't know / varies) Ζ (Refused) How often do you do your top-up food shopping at (STORE MENTIONED AT Q07)? DO NOT PROMPT. ONE ANSWER ONLY. 009 7 times a week 2 4-6 times a week 2-3 times a week Once a week 4 5 Once a fortnight Once a month 7 Less than once a month 8 Have only used once 9 (Don't know / varies) READ OUT: We now have a few questions about where you go for non-food shopping. In answering these questions, the location may be a town centre, a retail park, a free-standing store, or it could be facilities such as the internet, TV shopping Q10 Where did you last buy clothing or footwear goods? DO NOT PROMPT. ONE ANSWER ONLY, IF IN STORE IN A SUPERMARKET WRITE IN NAME OF SUPERMARKET AND TOWN. #COMP Comparison List Q11 Where do you usually buy books, stationery, CDs, DVDs? DO NOT PROMPT. ONE ANSWER ONLY. IF IN STORE IN A SUPERMARKET WRITE IN NAME OF SUPERMARKET AND TOWN #COMP Comparison List Where did you last buy small household goods such as home furnishings, jewellery, glass and china items? DO NOT PROMPT. ONE ANSWER ONLY. IF IN STORE IN A SUPERMARKET WRITE IN NAME OF SUPERMARKET AND Q12 #COMP Comparison List Where did you last buy goods such as toys, games, bicycles and recreational goods? DO NOT PROMPT. ONE ANSWER ONLY. IF IN STORE IN A SUPERMARKET WRITE IN NAME OF SUPERMARKET AND Q13 TOWN. #COMP Comparison List Where did you last buy chemist goods, including health and beauty products? DO NOT PROMPT. ONE ANSWER ONLY. IF IN STORE IN A SUPERMARKET WRITE IN NAME OF SUPERMARKET AND Q14 TOWN. #COMP Comparison List Q15 Where did you last buy electrical items, such as televisions, washing machines and computers? DO NOT PROMPT. ONE ANSWER ONLY. IF IN STORE IN A SUPERMARKET WRITE IN NAME OF SUPERMARKET AND TOWN. #COMP Comparison List Q16 Where did you last buy DIY or gardening goods? DO NOT PROMPT. ONE ANSWER ONLY. IF IN STORE IN A SUPERMARKET WRITE IN NAME OF SUPERMARKET AND TOWN. #COMP Comparison List Q17 Where did you last buy furniture, carpets and floor coverings? DO NOT PROMPT. ONE ANSWER ONLY. IF IN STORE IN A SUPERMARKET WRITE IN NAME OF SUPERMARKET AND TOWN #COMP Comparison List Q18 Which of the following forms of shopping do you carry out? READ OUT. CAN BE MULTICODED Internet Portable internet shopping (through mobile phone) 3 TV Shopping 4 (None of these) Which goods or services do you currently purchase via Internet or TV shopping? DO NOT READ OUT. CAN BE MULTICODED Q19 #ONLINE Online Goods List

ASKED TO THOSE WHO DO TOP UP SHOPPING AT Q06

Excluding what you've already mentioned - Which other goods or services are you likely to purchase in the future via Internet or TV shopping? Q20 DO NOT READ OUT. CAN BE MULTICODED #ONLINE Online Goods List Q21 For your last Internet or TV order, how did you receive your goods? DO NOT READ OUT. CAN BE MULTICODED Collection at store 2 Home delivery 3 Delivery to place of work 4 Collection at click and collect hub 5 Collection at other location (Don't know / can't remember) ASKED TO THOSE WHO SAID "COLLECTION AT CLICK AND COLLECT HUB" AT Q21 **Q22** Which click and collect hub did you collect your order from? DO NOT READ OUT. ONE ANSWER ONLY. (PLEASE WRITE IN FULL ADDRESS DETAILS OF THE CLICK AND COLLECT HUB) 500 (Don't know / can't remember) 505 READ OUT: I would now like to ask you some questions about your views on certain Town Centres as a place for shopping, leisure activities, and using other other town centre services. Which of these centres do you visit most often? Q23 READ OUT. ONE ANSWER ONLY. Barry - Holton Road 1 2 Barry - High Street 3 Cowbridge District Centre Llantwit Major District Centre 4 5 Penarth District Centre 6 **Q24** Apart from [CENTRE MENTIONED AT Q23], which of the other centres do you visit second most often? READ OUT. ONE ANSWER ONLY. Barry - Holton Road 2 Barry - High Street 3 Cowbridge District Centre 4 Llantwit Major District Centre Penarth District Centre 5 6 None of these THOSE WHO VISIT ONE OF THE CENTRES AT Q23 How do you usually travel to (CENTRE MENTIONED IN Q23)? Q25 DO NOT READ OUT. ONE ANSWER ONLY. Car / van / Motorcycle, scooter or moped (as driver or passanger) 1 2 Bus (including the busway or guided bus), minibus or coach 3 Walk 4 Taxi 5 Train 6 Bicycle Α Mobility scooter / disability vehicle Other (PLEASE WRITE IN) В С (Don't know / varies)

THOSE WHO VISIT ONE OF THE CENTRES AT Q23

Q26 What do you like most about (CENTRE MENTIONED IN Q23)?

DO NOT READ OUT. ONE ANSWER ONLY.

001 Attractive environment / nice place 002 Clean streets / well maintained

003 Close to home

004 Close to work / en route to work

005 Easy to get to by bus 006 Easy to get to by car 007 Easy to get to by train

008 Familiar / know where everything is

009 Good cafés / restaurants 010 Good disabled access 011 Good for a day out

O12 Good for financial services (e.g. banks / building societies)

013 Good layout / shops close together

O14 Good leisure facilities (e.g. leisure centres, cinema, health and fitness clubs, etc)

015 Good market016 Good pubs / bars

O17 Good range of other services (e.g. library, hairdresser, vets etc.)

018 Has undercover shopping
019 Nice atmosphere / friendly people
020 Parking - it's cheap
021 Parking - it's easy to find a space

022 Parking - it's free 023 Quiet / not busy

024 Shops - good opening hours / open on Sundays

025 Shops - good range of affordable shops

026 Shops - good range of bakers / butchers / greengrocers

027 Shops - good range of clothing shops
028 Shops - good range of 'high street' retailers
029 Shops - good range of independent shops
030 Shops - good range of non-food shops generally

030 Shops - good range of non-food shops
031 Shops - good range of quality shops
032 Shops - good range of supermarkets

033 Traditional / quaint

Traffic free areas / pedestrianisation
 You can get everything you need there

500 Other (PLEASE WRITE IN)

505 (Don't know) 509 (Nothing)

	THOSE WHO VISIT ONE OF THE CENTRES AT Q23
Q27	Why do you like least about CENTRE MENTIONED IN Q23?
	DO NOT READ OUT. CAN BE MULTICODED
001	Dirty streets / poorly maintained
002	Hard to get to by bus
003	Hard to get to by train
004	Lack of pedestrianised areas
005	Lack of security / don't feel safe
006 007	Lack of undercover shopping Needs an update / revamp
007	Not attractive / poor environment
009	Not enough / poor quality cafés / restaurants
010	Not enough / poor quality cales / restaurants
011	Not enough / poor quality pubs / bars
012	Not enough / poor quality seating areas
013	Not enough financial services (e.g. banks / building societies)
014	Not enough leisure facilities (e.g. leisure centres, cinema, health and fitness clubs, etc)
015	Not enough other services (e.g. library, hairdresser, vets etc.)
016	Parking - expensive parking
017	Parking - no free parking
018	Parking - not enough spaces available
019	Poor atmosphere / unfriendly people
020	Poor disabled access
021	Poor layout / shops too far apart
022	Poor market
023	Poor nightlife
024	Shops - need longer opening hours / more open on Sundays
025	Shops - need more / better clothes shops
026	Shops - need more / better range of non-food shops generally
027	Shops - need more / better range of supermarkets
028	Shops - need more affordable shops
029	Shops - need more bakers / butchers / greengrocers
030	Shops - need more 'high street' retailers
031 032	Shops - need more independent shops
032	Shops - need more quality shops Too busy / noisy
034	Too many betting shops
035	Too many charity shops
036	Too many empty shops
037	Too many takeaways
038	Traffic congestion
500	Other (PLEASE WRITE IN)
505	(Don't know)
509	(Nothing)
	THOSE WHO VISIT ONE OF THE CENTRES AT Q23
Q28	Are there any measures that would encourage you to visit (CENTRE MENTIONED IN Q23), more often?
	DO NOT PROMPT. CODE FIRST 3 MENTIONS
001	Potter on irrognest
001	Better environment
002	Better security Chapter parking
003 004	Cheaper parking Cheaper public transport
004	Discount foodstores within the town centre
006	Improved food shops within the town centre
007	Improved leisure facilities
007	Improved ionsdict technics Improved non-food shops within the town centre
009	Improved quality of shops
010	Improved street cleaning
011	Increased general choice and range of shops
012	Increased public transport
013	Longer opening hours
014	More parking
500	Other (PLEASE WRITE IN)
505	(Don't know)
509	(Nothing / nothing else)

READ OUT: We now have a few questions about a range of different social and leisure activities. Which of these leisure activities do you participate in? Q29 READ OUT. CAN BE MULTICODED. Indoor sports or health and fitness activity 2 3 4 5 Cinema Restaurant Pub / bars / nightclubs Ten pin bowling Casino 6 7 8 Theatres / concert halls / museums / art galleries and other cultural facilities (None mentioned) ASKED TO THOSE WHO PARTICIPATE IN HEALTH AND FITNESS OR LEISURE CENTRE ACTIVITIES AT Q29 Q30 Which centre / facility did you last visit for indoor sports or health and fitness activity? DO NOT PROMPT. ONE ANSWER ONLY. #HEALTH Health List **ASKED TO THOSE WHO GO TO THE CINEMA AT Q29** Q31 Which centre / facility did you last visit to go the cinema? DO NOT PROMPT. ONE ANSWER ONLY. #CINE Cinema List **ASKED TO THOSE WHO GO TO RESTAURANTS AT Q29** Which centre / facility did you last visit to go to a restaurant? DO NOT PROMPT. ONE ANSWER ONLY. Q32 #SOCIAL Social List ASKED TO THOSE WHO GO TO PUB, BARS OR NIGHTCLUBS AT Q29 Q33 Which centre / facility did you last visit to go to pubs, bars and nightclubs? DO NOT PROMPT. ONE ANSWER ONLY. #SOCIAL Social List ASKED TO THOSE WHO GO TEN PIN BOWLING AT Q29 Which centre / facility did you last visit to go ten-pin bowling? DO NOT PROMPT. ONE ANSWER ONLY. Q34 #BOWL **Bowling List ASKED TO THOSE WHO GO TO CASINO AT Q29** Which centre / facility did you last visit to play casino?
DO NOT PROMPT. ONE ANSWER ONLY. Q35 #CASINO Casino List ASKED TO THOSE WHO VISIT THEATRE/CONCERT HALL; MUSEUM/ART GALLERIES AT Q29 Which centre / facility did you last visit for theatres / concert halls / museums / art galleries and other cultural facilities? Q36 DO NOT PROMPT. ONE ANSWER ONLY. #CULTUR Culture List

Q37	Which leisure facilities would you like to see more of in the area?
40.	DO NOT READ OUT. CAN BE MULTICODED.
001	Bars / pubs
002	Better shopping facilities
003 004	Bowling alley Cinema
005	Concert hall / venue
006	Cycle paths / area
007	Dance facilities
800	Extreme sports
009	Health and fitness (gym)
010	Hotels
011 012	Ice rink Karting
013	Leisure centre
014	More children facilities / activities
015	More sports facilities (football pitches, tennis courts)
016	Museum / art galleries
017	Skateboarding
018	Indoor soft play areas
019 020	Play spaces / park facilites Paintballing
021	Restaurants
022	Swimming pool
023	Theatre
024	Bingo
500	Other (PLEASE WRITE IN)
505 509	(Don't know)
509	(None)
000	Have de very namedly travel when visiting become destinations?
Q38	How do you normally travel when visiting leisure destinations? DO NOT READ OUT. ONE ANSWER ONLY.
	DO NOT READ OUT. ONE ANSWER ONLY.
1	Drivete Vehicle (our / yen / Meterovale acceptor or manady as passanger or drivery or toyi)
1	Private Vehicle (car / van / Motorcycle, scooter or moped; as passenger or driver; or taxi)
3	Bus, minibus or coach
5	Walk
7	Train
9	Bicycle
Α	Mobility scooter / disability vehicle
В	Other (PLEASE WRITE IN)
С	(Don't know / varies)
Q39	Which other community facilities and businesses would you like to see in the area?
	READ LIST. CAN BE MULTICODED
1	Hotels
2	Cultural centres
3 4	Religious institutions Tourist attractions
5	Other (PLEASE WRITE IN)
6	(None)
7	(Don't know)
GEN	Gender of respondent.
	DO NOT READ OUT. CODE FROM OBSERVATION
1	Male
2	Female
_	1 omaio
AGE	Could I ask how old you are please?
	DO NOT READ OUT. ONE ANSWER ONLY.
1	18 – 24 years
2	25 – 34 years 35 – 44 years
4	45 – 54 years
5	55 – 64 years
6	65+ years
7	(Refused)

Thank & close.

Appendix 4:

Food Expenditure Tables

020A23 Vale of Glamorgan Household Survey

Q01 Where did you last undertake your main food and grocery shopping?

Zone 1	М	ean	Sample
Aldi, Brooklands Retail Park, Culverhouse Cross, Cardiff, CF5 6XW	£	88.11	9
Asda, Ffordd Y Mileniwm, Barry, CF62 5AT	£	73.31	28
B&M, Port Road, Culverhouse Cross, Cardiff, CF5 6XW	£	-	0
B&M, Waterfront Retail Park, Barry, CF63 4BA Co-Op Food, Colcot Road, Barry, CF62 8HJ	£	50.00	0
Co-Op Food, Pontypridd Road, Barry, CF62 7LT	£	-	0
Home Bargains, Palmerston Road, Barry, CF63 2PE	£	45.00	1
Home Bargains, Thompson Street, Barry, CF63 4JN	£	-	0
Iceland, Holton Road, Barry, CF63 4HP	£	95.00	1
Iceland, Palmerston Road, Barry, CF63 2PE Jacquie's Fruit & Vegetables, High Street, Barry, CF62 7EA	£	44.00	1 0
Lidl, Cennin Pedr, Barry, CF63 1BP	£	64.28	18
Local shops, Barry Road, Barry, CF62 9BG	£	-	0
Local shops, Barry Town Centre, CF62 7DX	£	-	0
Local shops, Daniel Street, Barry, CF63 1QW	£	-	0
Marks and Spencer (M&S), Copthorne Way, Culverhouse Cross, Cardiff, CF5 6YZ	£	132.86	8
Morrisons Superstore, Penny Way, Barry, CF63 4BA One Stop, Broad Street, Barry, CF62 7AJ	£	68.59	30
One Stop, Winston Road, Barry, CF62 9SU	£	-	0
Premier Stores, Fontygary Road, Rhoose, Barry, CF62 3DR	£	-	0
Sainsbury's Local, Park Crescent, Barry, CF62 6HE	£	-	0
Spar, Fontygary Road, Rhoose, Barry, CF62 3DS	£	-	0
Tesco Express, Barry Road, Cadoxton, Barry, CF63 1BA	_	105.00	2
Tesco Express, Fontygary Road, Rhoose, Barry, CF62 3DT	£	-	0
Tesco Express, Holton Road, Barry, CF63 4SU Tesco Extra, Culverhouse Cross, Cardiff, CF5 6XQ	£	82.94	21
Tesco Superstore, Stirling Road, Colcot, Barry, CF62 8NX	£	68.83	26
Vic Hopkins & Son Family Butchers, High Street, Barry, CF62 7DY	£	-	0
Zone 2			
Aldi, Brackla Street, Bridgend, CF31 1BZ	£	53.33	3
Asda, Coychurch Road, Bridgend, CF31 3AG	£	81.61	18
B&M, York Place, Retail Development, Bridgend, CF31 3XX	£	-	0
Co-Op Food, Bridgend Road, Bryncae, Llanharan, Pontyclun, CF72 9RP Co-Op Food, Canolfan, Brackla, Bridgend, CF31 2LL	£	23.00	0
Co-Op Food, Cowbridge Road, Pontyclun, CF72 9EA	£	-	0
Co-Op Food, Penrhiwfer Road, Tonyrefail, Porth, CF39 8EY	£	-	0
Co-Op Food, Penybont Road, Pencoed, Bridgend, CF35 5NP	£	25.00	1
Farmfoods, Pentre Felin Retail Park, Tondu, CF32 9GP	£	-	0
Greggs, The Triangle Shopping Centre, Bridgend, CF31 2LL	£	-	0
Home Bargains, Bridgend Retail Park, Retail Park, Bypass Road, Picton Close, Bridgend, CF31 3XX	£	63.00	0
Home Bargains, Market Street, Bridgend, CF31 1LL Home Bargains, Pentre Felin Retail Park, Maesteg Road, Bridgend, CF32 9GP	£	-	0
Iceland, Brackla Street Centre, Bridgend, CF31 1DD	£	-	0
Lidl, Bridgend Retail Park, Llys Tre Dwr, Bridgend, CF31 3LG	£	63.73	12
Lidl, Maesteg Road, Tondu, CF32 9DF	£	78.80	5
Local shops, Bridgend Retail Park, Cowbridge Road, Bridgend, CF31 3XX	£	-	0
Local shops, Bridgend Town Centre, CF31 1BX	£	-	0
Local shops, Pontyclun Village Centre, CF72 9EB Local shops, St Brides Major Village Centre, CF32 0SD	£	-	0
Morrisons Daily, Canolfan, Brackla, Bridgend, CF31 2LL	£	-	0
Morrisons Daily, Southall Street, Brynna, Pontyclun, CF72 9QH	£	-	0
Premier Stores, Heol Ty Llwyd, Tonyrefail, Porth, CF39 8YU	£	-	0
Sainsbury's Superstore, The Derwen, Bridgend, CF32 9ST	£	99.92	14
Spar, Brackla Way, Brackla, Bridgend, CF31 2JS	£	-	0
Spar, Ewenny Road, Bridgend, CF31 3HP	£	-	0
Spar, High Street, Tonyrefail, Porth, CF39 8PL Spar, Llangewydd Road, Bridgend, CF31 4JR	£		0
Spar, Quarella Road, Bridgend, CF31 1JS	£	-	0
T & H Butchers, Dunraven Place, Bridgend, CF31 1JB	£	-	0
Tesco Express, Cowbridge Road, Pontyclun, CF72 9EE	£	172.67	3
Tesco Express, District Centre Broadlands, Gentle Way, Bridgend, CF31 5EJ	£	-	0
Tesco Express, Coychurch Road, Pencoed, Bridgend, CF35 5NG	£	80.00	2
Tesco Extra, Cowbridge Road, Bridgend, CF31 3SQ Tesco Superstore, Brewery Lane, Bridgend, CF31 4AP	£	85.71 59.78	23 10
The Corner Shop, The Square, Llanharan, Pontyclun, CF72 9NR	£	- 59.76	0
The Farm Pantry, Bridgend Road, Aberkenfig, CF32 9BA	£	-	0
Zone 3	Ĺ		
Aldi, City Link Retail Park, Cardiff, CF24 1PQ	£	-	0
Aldi, Ferry Road, Cardiff, CF11 0JR	£	75.00	7

Aldi, Glamorgan Vale Retail Park, Talbot Green, Pontyclun, CF72 8RP		60.20	E
Aldi, Midway Retail Park, Pontypridd, CF37 5BL	£	35.50	5 6
Asda, Capital Retail Park, Leckwith Road, Cardiff, CF11 8AZ	£	95.00	2
Asda, Cardiff Bay Retail Park, Ferry Road, Cardiff, CF11 0JR	_	153.67	8
Asda, Glamorgan Vale Retail Park, Llantrisant, CF72 8RP	£	47.00	2
Asda, Longwood Drive, Coryton Roundabout, Cardiff, CF14 7EW	£	82.50	9
B&M, Capital Retail Park, Cardiff, CF11 8AZ	£	-	0
B&M, Cardiff Bay Retail Park, Ferry Road, Cardiff, CF11 0JR	£	-	0
Co-Op Food, Cardiff Road, Taff's Well, CF15 7RF	£	-	0
Co-Op Food, Southgate Avenue, Llantrisant, CF72 8DQ	£	-	0
Co-Op Food, Station Road, Llandaff North, Cardiff, CF14 2FF	£	-	0
Co-Op Food, Station Road, Radyr, Cardiff, CF15 8AA	£	-	0
Co-Op Food, The Precinct, Church Village, CF38 1SB	£	-	0
Co-Op Food, Tyndall Street, Cardiff, CF10 4BQ	£	50.00	1
Costco, Capital Retail Park, Leckwith Road, Cardiff, CF11 8EG	£	80.00	3
Farmfoods, Midway Retail Park, Pontypridd, CF37 5BL	£	-	0
Home Bargains, Cardiff Bay Retail Park, Ferry Road, Cardiff, CF11 0JR	£	-	0
Home Bargains, Cowbridge Road East, Canton, Cardiff, CF11 9AH (Near Boots and Greggs)	£	-	0
Iceland, Cardiff Bay Retail Park, Ferry Road, Cardiff, CF11 0JR	£	-	0
Iceland, Midway Retail Park, Pontypridd, CF37 5BL	£	-	0
Laura's Fruiterers, Cowbridge Road East, Pontcanna, Cardiff, CF11 9ND	£	-	0
Lidl, Cardiff Bay Retail Park, Ferry Road, Cardiff, CF11 0JR	£	25.00	1
Lidl, East Tyndall Street, Cardiff, CF24 5EH	£	40.00	1
Lidl, Leckwith Road, Cardiff, CF11 8AZ	£	50.75	4
Lidl, Maindy Road, Cardiff, CF24 4HQ	£	12.00	1
Lidl, Station Road, Cardiff, CF14 2FB	£	-	0
Local shops, Cardiff City Centre, CF10 1AF	£	-	0
Local shops, Midway Retail Park, Pontypridd, CF37 5BL	£	-	0
Londis, Llantrisant Road, Llantwit Fardre, CF38 2HA	£	-	0
Marks and Spencer (M&S), Queen Street, St Davids Centre, Cardiff, CF10 2XG	£	-	0
Marks and Spencer (M&S), Talbot Green Shopping Park, Talbot Green, CF72 8RB	£	-	1
Morrisons Superstore, Cardiff Bay, Cardiff, CF11 0JP	£	96.60	5
Sainsbury's Local, Bute Place, Cardiff, CF10 5AB	£	-	0
Sainsbury's Local, St Mary Street, Cardiff, CF10 1DY	£	-	0
Sainsbury's Local, Woodville Road, Cardiff, CF24 4DZ	£	-	0
Sainsbury's Superstore, Queen Street, Cardiff, CF10 2BJ	£	-	0
Spar, Common Approach, Beddau, Pontypridd, CF38 2BL	£	-	0
Spar, Gabalfa Avenue, Cardiff, CF14 2PA	£	-	0
Spar, Queen Street, Cardiff, CF10 2BU	£	-	0
Spar, St Mary Street, Cardiff, CF10 1AB	£	-	0
Spar, Station Terrace, Cardiff, CF10 2FY	£	-	0
Tesco Express, Albany Road, Cardiff, CF24 3LH	£	-	0
Tesco Express, Capitol Shopping Centre, Cardiff, CF10 2HQ	£	-	0
Tesco Express, Cardiff Road, Creigiau, Cardiff, CF15 9NL	£	25.00	1
Tesco Express, Clifton Street, Cardiff, CF24 1LR	£	-	0
Tesco Express, Cowbridge Road East, Cardiff, CF11 9AN	£	46.00	1
Tesco Express, Main Road, Tonteg, Church Village, CF38 1PW	£	-	0
Tesco Express, Mermaid Quay, Cardiff, CF10 5BZ	£	-	0
Tesco Express, Wellfield Road, Cardiff, CF24 3NZ	£	-	0
Tesco Extra, Ffordd Pengam, Cardiff, CF24 2HP	£	-	0
Tesco Extra, Gelli-Hirion Industrial Estate, Pontypridd, CF37 5SN	£	58.86	8
Tesco Extra, Green Park, Talbot Green, Pontyclun, CF72 8RB	£	72.89	23
Zone 4	_		0
Co-Op Food, Gileston Road, St. Athan, Barry, CF62 4PZ	£	- 44.00	0
Co-Op Food, The Precinct, Boverton Road, Llantwit Major, CF61 1XA	£	44.00	5
Farmers Pantry, East Street, Llantwit Major, CF61 1XY	£	- 20.75	0
Filco Supermarket, Boverton Road, Llantwit Major, CF61 1XZ	£	33.75	6
Filco Supermarket, High Street, Cowbridge, CF71 7AG	£	-	0
Lifestyle Express, Rock Road, St Athan, CF62 4PG	£	-	
Local shops, Cowbridge Town Centre, CF71 7DD	£	80.00	1
Local shops, Llantwit Major Town Centre, CF61 1XA Londis, Rectory Road, St Athan, CF62 4PF	£	15.00	0
Spar, Boverton Road, Llantwit Major, CF61 1XZ	£	-	0
Strawberry Fields, The Old Institute, Cowbridge, CF71 7DD	£	-	0
Tesco Express, High Street, Cowbridge, CF71 7AG	£		0
Waitrose, Birds Lane, Cowbridge, CF71 7AG	£	70.10	25
Zone 5	-	70.10	20
Brutons The Bakers, Glebe Street, Penarth, CF64 1ED	£		0
Co-Op Food, Windsor Road, Penarth, CF64 1JH	£	-	0
Farmers Pantry, Glebe Street, Penarth, CF64 1EB	£	-	0
Lifestyle Express, Glyndwr Road, Penarth, CF64 3ND	£		0
Local shops, Cornerswell Road Local Centre, Penarth, CF64 2UZ	£	-	0
Local shops, Dinas Powys Town Centre, CF64 4AA	£	-	0
Local shops, Penarth Town Centre, CF64 1JA	£	_	0
	-		J

Land there Outle Village Operation OFOA FTO			0
Local shops, Sully Village Centre, CF64 5TG	£	-	0
Nisa Local, Cardiff Road, Dinas Powys, CF64 4JS	£	-	0
One Stop, Cornerswell Road, Penarth, CF64 2UW	£	-	0
One Stop, South Road, Sully, CF64 5SL	£	-	0
Premier Stores, Purcell Road, Penarth, CF64 3QN	£	9.00	1
Sainsbury's Local, Windsor Road, Penarth, CF64 1JH	£	-	0
Spar, Brockhill Way, Brockhill Rise, Penarth, CF64 5QD	£	-	0
Spar, Petrol Station, Cardiff Road, Dinas Powys, CF64 4JX	£	-	0
Spar, Stanwell Road, Penarth, CF64 3LR	£	-	0
Tesco Express, Castle Drive, Dinas Powys, CF64 4NR	£	60.00	2
Tesco Express, Herbert Terrace, Penarth, CF64 2AH	£	100.00	3
Tesco Superstore, Terra Nova Way, Penarth, CF64 1SA	£	83.94	37
Thompsons, Glebe Street, Penarth, CF64 1ED	£	-	0
Windsor Fruit Stores, Windsor Road, Penarth, CF64 1JA	£	-	0
Outside Survey Area	→ ~		
Aldi, Batchelor Road, Gabalfa, Cardiff, CF14 3AX	£	-	0
Aldi, Caerphilly Road, Cardiff, CF14 4QF	£	65.00	3
Aldi, Cymmer Road, Porth, CF39 9BQ	£	85.00	2
Aldi, Dartington Drive, Pontprennau, Cardiff, CF23 8SQ	£	65.00	0
	_	35.00	
Aldi, Gallagher Retail Park, Caerphilly, CF83 3GX	£		1
Aldi, Treseder Way, Cardiff, CF5 5NU	£	-	0
Asda, Castle Street, Maesteg, CF34 9UN	£	-	0
Asda, Dering Road, Pontprennau, Cardiff, CF23 8NL	£	50.00	1
Asda, Pontygwindy Road, Caerphilly, CF83 3SX		132.50	2
Asda, Pyle Industrial Estate, Pyle, Bridgend, CF33 6BU	£	55.00	3
Asda, Riverside Retail Park, Aberdare, CF44 0AH	£	-	0
B&M, John Street, Porthcawl, CF36 3BA	£	-	0
B&M, Western Avenue Retail Park, Cardiff, CF14 3AT	£	-	0
Co-Op Food, Danescourt Way, Llandaff, Cardiff, CF5 2SF	£	-	0
Co-Op Food, Fairwater Green, Cardiff, CF5 3BA	£	20.00	1
Farmfoods, Cymmer Road, Porth, CF39 9BL	£		0
Farmfoods, Pentwyn Road, Cardiff, CF23 7XH	£	_	0
Farmfoods, Treseder Way, Ely, Cardiff, CF5 5NU	£	135.00	2
	_		
Home Bargains, Cowbridge Road West, Cardiff, CF5 5TD (Near Fitspace Gym abnd Domino's Pizza)	£	-	0
Iceland, Cowbridge Road East, Canon, Cardiff, CF5 1GW	£	-	1
Iceland, Dunraven Street, Tonypandy, CF40 1AR	£	50.00	1
Iceland, Llynfi Road, Maesteg, CF34 9DS	£	50.00	1
Lidl, Colchester Avenue, Cardiff, CF23 9AN	£	80.00	1
Lidl, Cowbridge Road West, Cardiff, CF5 5TD	£	-	0
Lidl, Cymmer Road, Porth, CF39 9BL	£	-	1
Local shops, Beechley Drive, Cardiff, CF5 3SP	£	-	0
Local shops, Birchgrove Local Centre, Cardiff, CF14 4QD	£	-	0
Local shops, Caerphilly Road, Cardiff, CF14 4QF	£	-	0
Local shops, Caerphilly Town Centre, CF83 1FQ	£	-	0
Local shops, Cowbridge Road, Cardiff, CF5 1XB	£	-	1
Local shops, Fairwater Local Centre, Cardiff, CF5 3JT	£	_	0
Local shops, Pontypridd Town Centre, CF37 2ST	£	_	0
Local shops, Swansea City Centre, SA1 3LP	£		0
	£	105.00	2
M&S, Ty-Glas Avenue, Llanishen, Cardiff, CF14 5YP	_	125.00	
Marks and Spencer (M&S), Avenue Retail Park, Rhymney River Bridge Road, Cardiff, CF23 9AF	£	-	0
Morrisons Superstore, Castle Court, Caerphilly, CF83 1XP	£	-	0
Morrisons Superstore, Newport Road, Pen-y-lan, Cardiff, CF23 9UF	£	-	0
Morrisons Superstore, Ty-Glas Road, Llanishen, Cardiff, CF14 5EP	£	48.00	2
Premier Stores, Beechley Drive, Cardiff, CF5 3SJ	£	-	0
Sainsbury's Local, Heol Llanishen Fach, Cardiff, CF14 6RG	£	-	0
Sainsbury's Local, Whitchurch Road, Cardiff, CF14 3LZ	£	-	0
Sainsbury's Superstore, Brown Lennox Retail Park, Pontypridd, CF37 4DA	£	84.33	3
Sainsbury's Superstore, Colchester Avenue, Penylan, Cardiff, CF23 9XN	£	55.00	2
Sainsbury's Superstore, District Shopping Centre, Excalibur Drive, Thornhill, Llanishen, Cardiff, CF14 9BB	£	95.00	1
Spar, Cowbridge Road East, Cardiff, CF5 1BL	£	-	0
Spar, Fairwater Green, Cardiff, CF5 3BA	£	-	0
Spar, High Street Llandaff, Cardiff, CF5 2DZ	£	-	0
Tesco Express, Cowbridge Road East, Cardiff, CF5 1JG	£	-	0
Tesco Extra, Excelsior Road, Cardiff, CF14 3AT	£	93.90	10
	_		10
Tesco Superstore, Crickhowell Road, St. Mellons, Cardiff, CF3 0EF	£	80.00	
Tesco Superstore, Depot Road, Aberdare, CF44 8DL	£	-	0
Waitrose, Croescadarn Close, Pontprennau, Cardiff, CF23 8AN	£	-	0
Waitrose, M4 Motorway, Junction 30, Cardiff, CF23 8RA	£	-	0
Others	\perp		
Other	£	-	0
Internet / delivery	£	93.83	49
Total	£	77.91	<u>502</u>

020A23 Vale of Glamorgan Household Survey

Q07 Where did you last undertake your 'top up' shopping?

Zone 1	Mean	Sample
Aldi, Brooklands Retail Park, Culverhouse Cross, Cardiff, CF5 6XW	£ 35.00	3
Asda, Ffordd Y Mileniwm, Barry, CF62 5AT	£ 25.56	9
B&M, Port Road, Culverhouse Cross, Cardiff, CF5 6XW	£ -	0
B&M, Waterfront Retail Park, Barry, CF63 4BA	£ 30.00	2
Co-Op Food, Colcot Road, Barry, CF62 8HJ	£ -	0
Co-Op Food, Pontypridd Road, Barry, CF62 7LT	£ 20.00	1
Home Bargains, Palmerston Road, Barry, CF63 2PE	£ 66.50	2
Home Bargains, Thompson Street, Barry, CF63 4JN Iceland, Holton Road, Barry, CF63 4HP	£ 34.67 £ 26.60	3
Iceland, Palmerston Road, Barry, CF63 2PE	£ 23.33	3
Jacquie's Fruit & Vegetables, High Street, Barry, CF62 7EA	£ 10.00	1
Lidl, Cennin Pedr, Barry, CF63 1BP	£ 25.38	8
Local shops, Barry Road, Barry, CF62 9BG	£ 3.00	1
Local shops, Barry Town Centre, CF62 7DX	£ 51.50	3
Local shops, Daniel Street, Barry, CF63 1QW	£ 10.00	1
Marks and Spencer (M&S), Copthorne Way, Culverhouse Cross, Cardiff, CF5 6YZ	£ 59.17	6
Morrisons Superstore, Penny Way, Barry, CF63 4BA One Stop, Broad Street, Barry, CF62 7AJ	£ 24.20 £ 10.00	12
One Stop, Winston Road, Barry, CF62 9SU	£ 20.00	1
Premier Stores, Fontygary Road, Rhoose, Barry, CF62 3DR	£ 7.00	1
Sainsbury's Local, Park Crescent, Barry, CF62 6HE	£ 12.50	4
Spar, Fontygary Road, Rhoose, Barry, CF62 3DS	£ 5.50	2
Tesco Express, Barry Road, Cadoxton, Barry, CF63 1BA	£ 17.25	4
Tesco Express, Fontygary Road, Rhoose, Barry, CF62 3DT	£ 11.25	4
Tesco Express, Holton Road, Barry, CF63 4SU	£ 12.00	2
Tesco Extra, Culverhouse Cross, Cardiff, CF5 6XQ	£ 22.56	11
Tesco Superstore, Stirling Road, Colcot, Barry, CF62 8NX Vic Hopkins & Son Family Butchers, High Street, Barry, CF62 7DY	£ 35.50 £ 20.00	8
Zone 2	20.00	'
Aldi, Brackla Street, Bridgend, CF31 1BZ	£ 12.33	5
Asda, Coychurch Road, Bridgend, CF31 3AG	£ 15.33	6
B&M, York Place, Retail Development, Bridgend, CF31 3XX	£ -	0
Co-Op Food, Bridgend Road, Bryncae, Llanharan, Pontyclun, CF72 9RP	£ 85.00	1
Co-Op Food, Canolfan, Brackla, Bridgend, CF31 2LL	£ 14.40	5
Co-Op Food, Cowbridge Road, Pontyclun, CF72 9EA	£ 6.00	2
Co-Op Food, Penrhiwfer Road, Tonyrefail, Porth, CF39 8EY Co-Op Food, Penybont Road, Pencoed, Bridgend, CF35 5NP	£ 24.00 £ 15.00	2
Farmfoods, Pentre Felin Retail Park, Tondu, CF32 9GP	£ 22.00	1
Greggs, The Triangle Shopping Centre, Bridgend, CF31 2LL	£ 10.00	1
Home Bargains, Bridgend Retail Park, Retail Park, Bypass Road, Picton Close, Bridgend, CF31 3XX	£ -	0
Home Bargains, Market Street, Bridgend, CF31 1LL	£ 20.00	2
Home Bargains, Pentre Felin Retail Park, Maesteg Road, Bridgend, CF32 9GP	£ -	0
Iceland, Brackla Street Centre, Bridgend, CF31 1DD	£ -	0
Lidl, Bridgend Retail Park, Llys Tre Dwr, Bridgend, CF31 3LG	£ 28.00	5
Lidl, Maesteg Road, Tondu, CF32 9DF Local shops, Bridgend Retail Park, Cowbridge Road, Bridgend, CF31 3XX	£ 19.00	1
Local shops, Bridgend Town Centre, CF31 1BX	£ 30.00	2
Local shops, Pontyclun Village Centre, CF72 9EB	£ 5.00	1
Local shops, St Brides Major Village Centre, CF32 0SD	£ 40.00	1
Morrisons Daily, Canolfan, Brackla, Bridgend, CF31 2LL	£ -	0
Morrisons Daily, Southall Street, Brynna, Pontyclun, CF72 9QH	£ -	0
Premier Stores, Heol Ty Llwyd, Tonyrefail, Porth, CF39 8YU	£ -	1
Sainsbury's Superstore, The Derwen, Bridgend, CF32 9ST	£ 19.00	6
Spar, Brackla Way, Brackla, Bridgend, CF31 2JS	£ 5.00	1
Spar, Ewenny Road, Bridgend, CF31 3HP Spar, High Street, Tonyrefail, Porth, CF39 8PL	£ -	0
Spar, Llangewydd Road, Bridgend, CF31 4JR	£ 15.00	1
Spar, Quarella Road, Bridgend, CF31 1JS	£ 10.00	1
T & H Butchers, Dunraven Place, Bridgend, CF31 1JB	£ 60.00	1
Tesco Express, Cowbridge Road, Pontyclun, CF72 9EE	£ 18.00	7
Tesco Express, District Centre Broadlands, Gentle Way, Bridgend, CF31 5EJ	£ 10.00	1
Tesco Express, Coychurch Road, Pencoed, Bridgend, CF35 5NG	£ -	1
Tesco Extra, Cowbridge Road, Bridgend, CF31 3SQ	£ 25.00	1
Tesco Superstore, Brewery Lane, Bridgend, CF31 4AP	£ 22.57	8
The Corner Shop, The Square, Llanharan, Pontyclun, CF72 9NR The Farm Pantry, Bridgend Road, Aberkenfig, CF32 9BA	£ 2.00	1 1
Zone 3	L -	
Aldi, City Link Retail Park, Cardiff, CF24 1PQ	£ -	0
Aldi, Ferry Road, Cardiff, CF11 0JR	£ 30.00	2
•	-	

Aldi, Glamorgan Vale Retail Park, Talbot Green, Pontyclun, CF72 8RP	C :	33.33	2
Aldi, Midway Retail Park, Pontypridd, CF37 5BL	_	12.67	3
Asda, Capital Retail Park, Leckwith Road, Cardiff, CF11 8AZ	_	23.33	3
Asda, Cardiff Bay Retail Park, Ferry Road, Cardiff, CF11 0JR	_	50.00	2
Asda, Glamorgan Vale Retail Park, Llantrisant, CF72 8RP	£	-	0
Asda, Longwood Drive, Coryton Roundabout, Cardiff, CF14 7EW	£4	12.50	2
B&M, Capital Retail Park, Cardiff, CF11 8AZ	£	-	0
B&M, Cardiff Bay Retail Park, Ferry Road, Cardiff, CF11 0JR	£	-	0
Co-Op Food, Cardiff Road, Taff's Well, CF15 7RF	£ 1	0.00	1
Co-Op Food, Southgate Avenue, Llantrisant, CF72 8DQ	£	5.00	2
Co-Op Food, Station Road, Llandaff North, Cardiff, CF14 2FF	_	35.00	2
Co-Op Food, Station Road, Radyr, Cardiff, CF15 8AA		18.00	3
Co-Op Food, The Precinct, Church Village, CF38 1SB	_	13.67	3
Co-Op Food, Tyndall Street, Cardiff, CF10 4BQ	£	-	0
Costco, Capital Retail Park, Leckwith Road, Cardiff, CF11 8EG	£	-	0
Farmfoods, Midway Retail Park, Pontypridd, CF37 5BL	£	-	0
Home Bargains, Cardiff Bay Retail Park, Ferry Road, Cardiff, CF11 0JR Home Bargains, Cowbridge Road East, Canton, Cardiff, CF11 9AH (Near Boots and Greggs)	£	-	0
Iceland, Cardiff Bay Retail Park, Ferry Road, Cardiff, CF11 0JR		30.00	1
Iceland, Midway Retail Park, Pontypridd, CF37 5BL		37.50	2
Laura's Fruiterers, Cowbridge Road East, Pontcanna, Cardiff, CF11 9ND		5.00	1
Lidl, Cardiff Bay Retail Park, Ferry Road, Cardiff, CF11 0JR		50.00	2
Lidl, East Tyndall Street, Cardiff, CF24 5EH	£	-	0
Lidl, Leckwith Road, Cardiff, CF11 8AZ	£	-	0
Lidl, Maindy Road, Cardiff, CF24 4HQ	£	-	0
Lidl, Station Road, Cardiff, CF14 2FB		20.00	1
Local shops, Cardiff City Centre, CF10 1AF	£	3.00	1
Local shops, Midway Retail Park, Pontypridd, CF37 5BL	£	3.00	1
Londis, Llantrisant Road, Llantwit Fardre, CF38 2HA	£ 3	30.00	1
Marks and Spencer (M&S), Queen Street, St Davids Centre, Cardiff, CF10 2XG		38.33	3
Marks and Spencer (M&S), Talbot Green Shopping Park, Talbot Green, CF72 8RB	_	24.25	4
Morrisons Superstore, Cardiff Bay, Cardiff, CF11 0JP	_	37.50	2
Sainsbury's Local, Bute Place, Cardiff, CF10 5AB	£	-	0
Sainsbury's Local, St Mary Street, Cardiff, CF10 1DY	£	-	0
Sainsbury's Local, Woodville Road, Cardiff, CF24 4DZ	£	-	0
Sainsbury's Superstore, Queen Street, Cardiff, CF10 2BJ	£	-	0
Spar, Common Approach, Beddau, Pontypridd, CF38 2BL Spar, Gabalfa Avenue, Cardiff, CF14 2PA	£	-	0
Spar, Queen Street, Cardiff, CF10 2BU	£	-	0
Spar, St Mary Street, Cardiff, CF10 1AB	£	-	0
Spar, Station Terrace, Cardiff, CF10 2FY	£	_	0
Tesco Express, Albany Road, Cardiff, CF24 3LH		25.00	1
Tesco Express, Capitol Shopping Centre, Cardiff, CF10 2HQ		30.00	1
Tesco Express, Cardiff Road, Creigiau, Cardiff, CF15 9NL		12.50	2
Tesco Express, Clifton Street, Cardiff, CF24 1LR	£ 1	0.00	1
Tesco Express, Cowbridge Road East, Cardiff, CF11 9AN	£ 2	25.00	1
Tesco Express, Main Road, Tonteg, Church Village, CF38 1PW	£	6.50	2
Tesco Express, Mermaid Quay, Cardiff, CF10 5BZ	£	-	0
Tesco Express, Wellfield Road, Cardiff, CF24 3NZ	£	-	1
Tesco Extra, Ffordd Pengam, Cardiff, CF24 2HP	_	00.00	1
Tesco Extra, Gelli-Hirion Industrial Estate, Pontypridd, CF37 5SN		5.00	1
Tesco Extra, Green Park, Talbot Green, Pontyclun, CF72 8RB	£ 2	26.25	4
Zone 4 Co-Op Food, Gileston Road, St. Athan, Barry, CF62 4PZ	C 1	E	9
Co-Op Food, The Precinct, Boverton Road, Llantwit Major, CF61 1XA		15.57 13.86	15
Farmers Pantry, East Street, Llantwit Major, CF61 1XY	_	30.00	2
Filco Supermarket, Boverton Road, Llantwit Major, CF61 1XZ		21.33	8
Filco Supermarket, High Street, Cowbridge, CF71 7AG		17.33	3
Lifestyle Express, Rock Road, St Athan, CF62 4PG	_	15.00	1
Local shops, Cowbridge Town Centre, CF71 7DD		32.50	2
Local shops, Llantwit Major Town Centre, CF61 1XA	_	20.86	7
Londis, Rectory Road, St Athan, CF62 4PF		6.00	1
Spar, Boverton Road, Llantwit Major, CF61 1XZ	£ 1	15.00	1
Strawberry Fields, The Old Institute, Cowbridge, CF71 7DD	1 2 1	0.00	1
Tagas Everage High Street Coupridge CE71 7AC			3
Tesco Express, High Street, Cowbridge, CF71 7AG	£ 1	1.00	
Waitrose, Birds Lane, Cowbridge, CF71 7AG	£ 1	11.00 29.00	20
Waitrose, Birds Lane, Cowbridge, CF71 7AG Zone 5	£ 1	29.00	
Waitrose, Birds Lane, Cowbridge, CF71 7AG Zone 5 Brutons The Bakers, Glebe Street, Penarth, CF64 1ED	£ 1 £ 2	29.00	1
Waitrose, Birds Lane, Cowbridge, CF71 7AG Zone 5 Brutons The Bakers, Glebe Street, Penarth, CF64 1ED Co-Op Food, Windsor Road, Penarth, CF64 1JH	£ 1 £ 2 £ 1	29.00 12.00 7.14	1 7
Waitrose, Birds Lane, Cowbridge, CF71 7AG Zone 5 Brutons The Bakers, Glebe Street, Penarth, CF64 1ED Co-Op Food, Windsor Road, Penarth, CF64 1JH Farmers Pantry, Glebe Street, Penarth, CF64 1EB	£ 1 £ 2 £ 1 £ 1	29.00 12.00 7.14	1 7 1
Waitrose, Birds Lane, Cowbridge, CF71 7AG Zone 5 Brutons The Bakers, Glebe Street, Penarth, CF64 1ED Co-Op Food, Windsor Road, Penarth, CF64 1JH Farmers Pantry, Glebe Street, Penarth, CF64 1EB Lifestyle Express, Glyndwr Road, Penarth, CF64 3ND	£ 1 £ 2 £ 1 £ 1	29.00 12.00 7.14 -	1 7 1 1
Waitrose, Birds Lane, Cowbridge, CF71 7AG Zone 5 Brutons The Bakers, Glebe Street, Penarth, CF64 1ED Co-Op Food, Windsor Road, Penarth, CF64 1JH Farmers Pantry, Glebe Street, Penarth, CF64 1EB Lifestyle Express, Glyndwr Road, Penarth, CF64 3ND Local shops, Cornerswell Road Local Centre, Penarth, CF64 2UZ	£ 1 £ 2 £ 1 £ 1 £ 1 £ 3	29.00 7.14 - 15.00 80.00	1 7 1 1
Waitrose, Birds Lane, Cowbridge, CF71 7AG Zone 5 Brutons The Bakers, Glebe Street, Penarth, CF64 1ED Co-Op Food, Windsor Road, Penarth, CF64 1JH Farmers Pantry, Glebe Street, Penarth, CF64 1EB Lifestyle Express, Glyndwr Road, Penarth, CF64 3ND	£ 1 £ 2 £ 1 £ 1 £ 1 £ 3	29.00 12.00 7.14 -	1 7 1 1

Local shape Culty Village Centre CESA FTC	C 10.00	- 1
Local shops, Sully Village Centre, CF64 5TG	£ 10.00	1
Nisa Local, Cardiff Road, Dinas Powys, CF64 4JS	£ 20.00	1
One Stop, Cornerswell Road, Penarth, CF64 2UW	£ 5.00	1
One Stop, South Road, Sully, CF64 5SL	£ 7.67	3
Premier Stores, Purcell Road, Penarth, CF64 3QN	£ -	0
Sainsbury's Local, Windsor Road, Penarth, CF64 1JH	£ 14.25	4
Spar, Brockhill Way, Brockhill Rise, Penarth, CF64 5QD	£ 8.75	4
Spar, Petrol Station, Cardiff Road, Dinas Powys, CF64 4JX	£ -	0
Spar, Stanwell Road, Penarth, CF64 3LR	£ -	0
Tesco Express, Castle Drive, Dinas Powys, CF64 4NR	£ 12.83	6
Tesco Express, Herbert Terrace, Penarth, CF64 2AH	£ 6.00	2
Tesco Superstore, Terra Nova Way, Penarth, CF64 1SA	£ 22.83	13
Thompsons, Glebe Street, Penarth, CF64 1ED	£ 20.00	1
Windsor Fruit Stores, Windsor Road, Penarth, CF64 1JA	£ 15.00	2
Outside Survey Area		
Aldi, Batchelor Road, Gabalfa, Cardiff, CF14 3AX	£ -	0
Aldi, Caerphilly Road, Cardiff, CF14 4QF	£ -	0
Aldi, Cymmer Road, Porth, CF39 9BQ	£ -	0
Aldi, Dartington Drive, Pontprennau, Cardiff, CF23 8SQ	£ -	0
Aldi, Gallagher Retail Park, Caerphilly, CF83 3GX	£ -	0
Aldi, Treseder Way, Cardiff, CF5 5NU	£ 25.00	1
Asda, Castle Street, Maesteg, CF34 9UN	£ -	0
Asda, Castle Street, Maestey, Cr 34 9010 Asda, Dering Road, Pontprennau, Cardiff, CF23 8NL	£ -	0
Asda, Pontygwindy Road, Caerphilly, CF83 3SX		1
Asda, Pyle Industrial Estate, Pyle, Bridgend, CF33 6BU	£ 15.00	3
Asda, Riverside Retail Park, Aberdare, CF44 0AH	£ -	0
B&M, John Street, Porthcawl, CF36 3BA	£ -	0
B&M, Western Avenue Retail Park, Cardiff, CF14 3AT	£ -	0
Co-Op Food, Danescourt Way, Llandaff, Cardiff, CF5 2SF	£ 5.00	1
Co-Op Food, Fairwater Green, Cardiff, CF5 3BA	£ -	0
Farmfoods, Cymmer Road, Porth, CF39 9BL	£ -	0
Farmfoods, Pentwyn Road, Cardiff, CF23 7XH	£ 15.00	1
Farmfoods, Treseder Way, Ely, Cardiff, CF5 5NU	£ 40.00	1
		0
Home Bargains, Cowbridge Road West, Cardiff, CF5 5TD (Near Fitspace Gym abnd Domino's Pizza)	~	
Iceland, Cowbridge Road East, Canon, Cardiff, CF5 1GW	£ -	0
Iceland, Dunraven Street, Tonypandy, CF40 1AR	£ -	0
Iceland, Llynfi Road, Maesteg, CF34 9DS	£ -	0
Lidl, Colchester Avenue, Cardiff, CF23 9AN	£ -	0
Lidl, Cowbridge Road West, Cardiff, CF5 5TD	£ 43.50	2
Lidl, Cymmer Road, Porth, CF39 9BL	£ -	0
Local shops, Beechley Drive, Cardiff, CF5 3SP	£ -	1
Local shops, Birchgrove Local Centre, Cardiff, CF14 4QD	£ 20.00	1
Local shops, Caerphilly Road, Cardiff, CF14 4QF	£ 20.00	1
Local shops, Caerphilly Town Centre, CF83 1FQ	£ -	1
Local shops, Cowbridge Road, Cardiff, CF5 1XB	£ -	0
Local shops, Fairwater Local Centre, Cardiff, CF5 3JT	£ 12.00	1
Local shops, Pontypridd Town Centre, CF37 2ST	£ 13.00	2
Local shops, Swansea City Centre, SA1 3LP	£ 40.00	1
M&S, Ty-Glas Avenue, Llanishen, Cardiff, CF14 5YP	£ 40.00	2
Marks and Spencer (M&S), Avenue Retail Park, Rhymney River Bridge Road, Cardiff, CF23 9AF	£ -	0
Morrisons Superstore, Castle Court, Caerphilly, CF83 1XP	£ 40.00	1
Morrisons Superstore, Newport Road, Pen-y-lan, Cardiff, CF23 9UF	£ 9.00	1
Morrisons Superstore, Ty-Glas Road, Llanishen, Cardiff, CF14 5EP	£ -	0
Premier Stores, Beechley Drive, Cardiff, CF5 3SJ	£ 2.00	1
Sainsbury's Local, Heol Llanishen Fach, Cardiff, CF14 6RG	£ 40.00	
Sainsbury's Local, Whitchurch Road, Cardiff, CF14 3LZ	£ 40.00	0
Sainsbury's Superstore, Brown Lennox Retail Park, Pontypridd, CF37 4DA	£ 13.00	1
Sainsbury's Superstore, Colchester Avenue, Penylan, Cardiff, CF23 9XN	£ 30.00	1
Sainsbury's Superstore, District Shopping Centre, Excalibur Drive, Thornhill, Llanishen, Cardiff, CF14 9BB	£ -	0
Spar, Cowbridge Road East, Cardiff, CF5 1BL	£ -	0
Spar, Fairwater Green, Cardiff, CF5 3BA	£ 5.00	1
Spar, High Street Llandaff, Cardiff, CF5 2DZ	£ 10.00	1
Tesco Express, Cowbridge Road East, Cardiff, CF5 1JG	£ 25.00	1
Tesco Extra, Excelsior Road, Cardiff, CF14 3AT	£ 20.00	1
Tesco Superstore, Crickhowell Road, St. Mellons, Cardiff, CF3 0EF	£ -	0
Tesco Superstore, Chickhowell Road, St. Mellons, Cardin, CF3 0EF Tesco Superstore, Depot Road, Aberdare, CF44 8DL	£ 20.00	1
Waitrose, Croescadarn Close, Pontprennau, Cardiff, CF23 8AN	£ 20.00	1
Waitrose, M4 Motorway, Junction 30, Cardiff, CF23 8RA	£ -	0
Others		
Other	£ -	0
Internet / delivery	£ 35.00	4
Total	£ 22.39	398

APPENDIX C – MARKET SHARE AND CAPACITY ASSESSMENT

WWW.NEXUSPLANNING.CO.UK

Nexus Planning

2020 Prices

Table 1a: Population and convenience goods expenditure per capita

	Population Populatio Growth				Population Growth	Conven		enditure pe ing SFT)	er capita
Zone	2023	2026	2031	2036	2023-2036	2023	2026	2031	2036
Zone 1	69,968	71,212	72,925	74,443	6.4%	£2,288	£2,261	£2,257	£2,266
Zone 2	119,247	120,701	122,868	124,982	4.8%	£2,260	£2,233	£2,229	£2,238
Zone 3	306,961	310,152	315,350	318,876	3.9%	£2,249	£2,222	£2,218	£2,226
Zone 4	26,229	26,670	27,215	27,705	5.6%	£2,477	£2,447	£2,442	£2,452
Zone 5	38,356	38,889	39,689	40,298	5.1%	£2,482	£2,452	£2,447	£2,457
Inner Study Area (Zones 1, 4 and 5)	134,553	136,771	139,829	142,446	5.9%				
Total Study Area	560,761	567,624	578,047	586,304	4.6%				

Notes:

a. Zones are based on Postcode georgraphy as shown on the plan at Appendix A

b. Population data for Zones 2 to 3 is sourced from Experian MMG3 data (2021 report). Population data for Zones 1, 4, and 5 is sourced from Experian MMG3 data (2021 report) for the year 2023, it is then projected forward pro-rata based on Council data derived from Edge Analytics dwelling led (10 year average completions) scenario which forecasts population growth up to 2036.

c. Per capita expenditure figures are derived from Experian MMG3 data (2021 report) at 2020 - the 2020 figures are then projected to the assessment years using "Ex. SFT adjusted for sales via stores' forecast growth rates taken from Figure 7 of Experian Retail Planner Briefing Note 20.

Table 1b: Total convenience goods expenditure available (excluding SFT)

Convenience expenditure (£m)					
Zones	2023	2026	2031	2036	2023-2036
Zone 1	£160.1	£161.0	£164.6	£168.7	5.3%
Zone 2	£269.5	£269.5	£273.8	£279.7	3.8%
Zone 3	£690.3	£689.2	£699.3	£710.0	2.8%
Zone 4	£65.0	£65.3	£66.5	£67.9	4.6%
Zone 5	£95.2	£95.3	£97.1	£99.0	4.0%
Total Study Area	£1,280.1	£1,280.3	£1,301.3	£1,325.2	3.5%

Notes:

a. Figures derived from multiplying per capita expenditure with population within each zone using data provided in Table 1a

Table 1c: Convenience goods expenditure split between main food shopping and top-up food shopping spend (2023) (excluding SFT)

	Convenience expenditure (£m)					
Zones	Main Food	Top-Up	Total			
Zone 1	120.1	40.0	160.1			
Zone 2	202.1	67.4	269.5			
Zone 3	517.7	172.6	690.3			
Zone 4	48.7	16.2	65.0			
Zone 5	71.4	23.8	95.2			
Total Study Area	960.1	320.0	1280.1			

Notes:

a. Ratio of main food shopping to top-up food shopping is assumed to be 75:25 in line with Nexus professional judgement, as informed by the results of the NEMS household survey.

Vale of Glamorgan - Retail and Leisure Needs AssessmentNexus Planning

Table 2a: Main Food - (excluding SFT) Survey Results Shopping Patterns (%)

Destination	Zone 1	Zone 2	Zone 3	Zone 4	Zone 5
Vale of Glamorgan	98.6%	3.3%	7.0%	70.5%	76.6%
In Centre	3.2%	3.3%	0.0%	45.8%	9.2%
Barry - High Street / Broad Street	0.0%	0.0%	0.0%	0.0%	0.0%
Barry High Street / Broad Street - Other	0.0%	0.0%	0.0%	0.0%	0.0%
Barry - Holton Road	0.9%	0.0%	0.0%	0.0%	0.0%
Barry Holton Road - Other	0.9%	0.0%	0.0%	0.0%	0.0%
Penarth	0.0%	0.0%	0.0%	0.0%	3.1%
Penarth - Other	0.0%	0.0%	0.0%	0.0%	3.1%
Cowbridge	2.3%	3.3%	0.0%	30.4%	2.6%
Waitrose, Birds Lane	2.3%	3.3%	0.0%	28.1%	2.6%
Cowbridge - Other	0.0%	0.0%	0.0%	2.4%	0.0%
Llantwit Major	0.0%	0.0%	0.0%	14.1%	0.0%
Llantwit Major - Other	0.0%	0.0%	0.0%	14.1%	0.0%
Local and Neighbourhood Centres	0.0%	0.0%	0.0%	1.2%	3.5%
LC Barry Road	0.0%	0.0%	0.0%	0.0%	0.0%
LC Cardiff Road Dinas Powys	0.0%	0.0%	0.0%	0.0%	0.0%
LC Cornerswell Road	0.0%	0.0%	0.0%	0.0%	0.0%
LC Dinas Powys Village	0.0%	0.0%	0.0%	0.0%	0.0%
LC Fontygary Road Rhoose	0.0%	0.0%	0.0%	0.0%	0.0%
LC Main Street Cadoxton	0.0%	0.0%	0.0%	1.2%	0.0%
LC The Square St Athan	0.0%	0.0%	0.0%	0.0%	0.0%
NC Castle Court - The Parade Dinas Powys	0.0%	0.0%	0.0%	0.0%	3.5%
Out of Centre	95.4%	0.0%	7.0%	24.7%	67.5%
OoC - Barry - Asda, Ffordd Y Mileniwm	25.1%	0.0%	0.0%	6.7%	1.9%
OoC - Barry - Lidl, Cennin Pedr	13.7%	0.0%	0.0%	2.4%	4.2%
OoC - Barry - Morrisons Superstore, Penny Way	23.1%	0.0%	0.0%	5.2%	7.2%
OoC - Barry - Other	3.7%	0.0%	0.0%	0.0%	0.0%
OoC - Barry - Tesco Superstore, Stirling Road	16.3%	0.0%	0.0%	2.5%	4.3%
OoC - Culverhouse Cross - M&S Food Hall	0.9%	0.0%	0.0%	1.2%	13.4%
OoC - Culverhouse Cross - Mass rood Hall	7.2%	0.0%	5.6%	2.5%	7.7%
OoC - Culverhouse Cross - Tesco Extra OoC - Culverhouse Cross - Aldi	5.5%	0.0%	0.9%	4.4%	0.0%
	0.0%	0.0%	0.5%	0.0%	28.3%
OoC - Penarth - Tesco Superstore, Terra Nova Way					
OoC - Penarth	0.0%	0.0%	0.0%	0.0%	0.5%
OoC - Other	0.0%	0.0%	0.0%	0.0%	0.0%
Outside of VoG	1.4%	96.7%	93.0%	29.5%	23.4%
Aberkenfig/ Sarn	0.0%	6.7%	0.0%	0.0%	0.0%
Bridgend	0.0%	51.6%	0.0%	27.8%	2.6%
Caerphilly	0.0%	0.9%	3.2%	0.0%	0.0%
Cardiff	1.4%	0.0%	60.9%	0.0%	20.8%
Pontyclun / Talbot Green	0.0%	20.1%	11.0%	1.2%	0.0%
Pontypridd	0.0%	0.0%	17.9%	0.0%	0.0%
Porth/Tonypandy	0.0%	7.9%	0.0%	0.0%	0.0%
Outside of VoG - Other	0.0%	9.6%	0.0%	0.4%	0.0%
TOTAL	100.0%	100.0%	100.0%	100.0%	100.0%

Notes

a. Figures may not add up due to rounding b. The data is derived from Appendix 1 the NEMS Report (Appendix B of the Study).

Table 2b: Main Food - (excluding SFT) Weighted Shopping Patterns reflecting the mean spend at each location (%)

Destination	Total	Inner Study Area (Zones 1, 4 and 5) (%)	Outer Study Area (Zones 2 and 3) (%)	Zone 1	Zone 2	Zone 3	Zone 4	Zone 5
Vale of Glamorgan	25.8%	85.2%	6.0%	97.8%	3.0%	7.1%	67.8%	75.9%
In Centre	3.7%	12.2%	0.8%	3.4%	3.0%	0.0%	40.4%	7.9%
Barry - High Street / Broad Street	0.0%	0.0%	0.0%	0.0%	0.0%	0.0%	0.0%	0.0%
Barry High Street / Broad Street - Other	0.0%	0.0%	0.0%	0.0%	0.0%	0.0%	0.0%	0.0%
Barry - Holton Road	0.1%	0.6%	0.0%	1.2%	0.0%	0.0%	0.0%	0.0%
Barry Holton Road - Other	0.1%	0.6%	0.0%	1.2%	0.0%	0.0%	0.0%	0.0%
Penarth	0.3%	1.0%	0.0%	0.0%	0.0%	0.0%	0.0%	3.5%
Penarth - Other	0.3%	1.0%	0.0%	0.0%	0.0%	0.0%	0.0%	3.5%
Cowbridge	2.6%	8.0%	0.8%	2.2%	3.0%	0.0%	30.9%	2.1%
Waitrose, Birds Lane	2.5%	7.4%	0.8%	2.2%	3.0%	0.0%	28.2%	2.1%
Cowbridge - Other	0.1%	0.5%	0.0%	0.0%	0.0%	0.0%	2.7%	0.0%
Llantwit Major	0.4%	1.6%	0.0%	0.0%	0.0%	0.0%	7.7%	0.0%
Llantwit Major - Other	0.4%	1.6%	0.0%	0.0%	0.0%	0.0%	7.7%	0.0%
Local and Neighbourhood Centres	0.3%	1.1%	0.0%	0.0%	0.0%	0.0%	1.8%	2.4%
LC Barry Road	0.0%	0.0%	0.0%	0.0%	0.0%	0.0%	0.0%	0.0%
LC Cardiff Road Dinas Powys	0.0%	0.0%	0.0%	0.0%	0.0%	0.0%	0.0%	0.0%
LC Cornerswell Road	0.0%	0.0%	0.0%	0.0%	0.0%	0.0%	0.0%	0.0%
LC Dinas Powys Village	0.0%	0.0%	0.0%	0.0%	0.0%	0.0%	0.0%	0.0%
LC Fontygary Road Rhoose	0.0%	0.0%	0.0%	0.0%	0.0%	0.0%	0.0%	0.0%
LC Main Street Cadoxton	0.1%	0.4%	0.0%	0.0%	0.0%	0.0%	1.8%	0.0%
LC The Square St Athan	0.0%	0.0%	0.0%	0.0%	0.0%	0.0%	0.0%	0.0%
NC Castle Court - The Parade Dinas Powys	0.2%	0.7%	0.0%	0.0%	0.0%	0.0%	0.0%	2.4%
Out of Centre	22.1%	73.0%	5.1%	94.4%	0.0%	7.1%	27.5%	68.0%
OoC - Barry - Asda, Ffordd Y Mileniwm	3.7%	14.7%	0.0%	25.6%	0.0%	0.0%	7.1%	1.5%
OoC - Barry - Lidl, Cennin Pedr	1.9%	7.5%	0.0%	12.2%	0.0%	0.0%	2.2%	3.1%
OoC - Barry - Morrisons Superstore, Penny Way	3.4%	13.7%	0.0%	22.0%	0.0%	0.0%	5.1%	5.6%
OoC - Barry - Other	0.3%	1.2%	0.0%	2.3%	0.0%	0.0%	0.0%	0.0%
OoC - Barry - Tesco Superstore, Stirling Road	2.3%	9.3%	0.0%	15.6%	0.0%	0.0%	2.4%	3.4%
OoC - Culverhouse Cross - M&S Food Hall	1.8%	7.3%	0.0%	1.6%	0.0%	0.0%	2.3%	20.1%
OoC - Culverhouse Cross - Tesco Extra	4.8%	6.9%	4.1%	8.4%	0.0%	5.7%	2.9%	7.2%
OoC - Culverhouse Cross - Aldi	1.6%	4.5%	0.7%	6.7%	0.0%	0.9%	5.5%	0.0%
OoC - Penarth - Tesco Superstore, Terra Nova Way	2.3%	8.0%	0.4%	0.0%	0.0%	0.5%	0.0%	27.0%
OoC - Penarth	0.0%	0.0%	0.0%	0.0%	0.0%	0.0%	0.0%	0.1%
OoC - Other	74.2%	14.8%	94.0%	0.0%	0.0%	0.0%	0.0%	0.0%
	74.2%	14.8%	94.0%	2.2%	97.0%	92.9%	32.2%	24.1%
Outside of VoG		0.0%	1.9%	0.0%	6.8%	0.0%	0.0%	0.0%
Aberkenfig/ Sarn	1.4%				ı			
	1.4% 13.0%	7.0%	15.0%	0.0%	53.3%	0.0%	30.4%	3.0%
Aberkenfig/ Sarn			15.0% 3.8%	0.0% 0.0%	53.3% 1.5%	0.0% 4.7%	30.4% 0.0%	3.0% 0.0%
Aberkenfig/ Sarn Bridgend	13.0%	7.0%						
Aberkenfig/ Sarn Bridgend Caerphilly	13.0% 2.8%	7.0% 0.0%	3.8%	0.0%	1.5%	4.7%	0.0%	0.0%
Aberkenfig/ Sarn Bridgend Caerphilly Cardiff	13.0% 2.8% 37.6%	7.0% 0.0% 7.4%	3.8% 47.7%	0.0% 2.2%	1.5% 0.0%	4.7% 66.3%	0.0% 0.0%	0.0% 21.1%
Aberkenfig/ Sarn Bridgend Caerphilly Cardiff Pontyclun / Talbot Green	13.0% 2.8% 37.6% 9.5%	7.0% 0.0% 7.4% 0.3%	3.8% 47.7% 12.6%	0.0% 2.2% 0.0%	1.5% 0.0% 20.9%	4.7% 66.3% 9.4%	0.0% 0.0% 1.3%	0.0% 21.1% 0.0%
Aberkenfig/ Sarn Bridgend Caerphilly Cardiff Pontyclun / Talbot Green Pontypridd	13.0% 2.8% 37.6% 9.5% 6.7%	7.0% 0.0% 7.4% 0.3% 0.0%	3.8% 47.7% 12.6% 8.9%	0.0% 2.2% 0.0% 0.0%	1.5% 0.0% 20.9% 0.0%	4.7% 66.3% 9.4% 12.4%	0.0% 0.0% 1.3% 0.0%	0.0% 21.1% 0.0% 0.0%

b. The data is calculated by taking the figures in table 2a, and adjusting them pro-rata to take account of the mean spend at each location as referenced in Appendix 6 the NEMS Report (Appendix B of the Study). There are a number of locations for which respondents refused to state their spend, and hence the total Study's mean figure is utilised in such cases.

a. Figures may not add up due to rounding

Table 2c: Main Food - (excluding SFT) Expenditure based on Weighted Shopping Patterns - (2023) (£m)

Destination	Total	Inner Study Area (Zones 1,	Outer Study Area (Zones 2	Zone 1	Zone 2	Zone 3	Zone 4	Zone 5
DESTINATION .	10.01	4 and 5) (£m)	and 3) (£m)	20110 1	Zone Z	Zone 3	Zone +	Lone 3
Vale of Glamorgan	£247.6	£204.7	£43.0	£117.4	£6.0	£37.0	£33.0	£54.2
In Centre	£35.4	£29.4	£6.0	£4.1	£6.0	£0.0	£19.7	£5.7
Barry - High Street / Broad Street	£0.0	£0.0	£0.0	£0.0	£0.0	£0.0	£0.0	£0.0
Barry High Street / Broad Street - Other	£0.0	£0.0	£0.0	£0.0	£0.0	£0.0	£0.0	£0.0
Barry - Holton Road	£1.4	£1.4	£0.0	£1.4	£0.0	£0.0	£0.0	£0.0
Barry Holton Road - Other	£1.4	£1.4	£0.0	£1.4	£0.0	£0.0	£0.0	£0.0
Penarth	£2.5	£2.5	£0.0	£0.0	£0.0	£0.0	£0.0	£2.5
Penarth - Other	£2.5	£2.5	£0.0	£0.0	£0.0	£0.0	£0.0	£2.5
Cowbridge	£25.2	£19.2	£6.0	£2.7	£6.0	£0.0	£15.0	£1.5
Waitrose, Birds Lane	£23.9	£17.9	£6.0	£2.7	£6.0	£0.0	£13.7	£1.5
Cowbridge - Other	£1.3	£1.3	£0.0	£0.0	£0.0	£0.0	£1.3	£0.0
Llantwit Major	£3.7	£3.7	£0.0	£0.0	£0.0	£0.0	£3.7	£0.0
Llantwit Major - Other	£3.7	£3.7	£0.0	£0.0	£0.0	£0.0	£3.7	£0.0
Local and Neighbourhood Centres	£2.6	£2.6	£0.0	£0.0	£0.0	£0.0	£0.9	£1.7
LC Barry Road	£0.0	£0.0	£0.0	£0.0	£0.0	£0.0	£0.0	£0.0
LC Cardiff Road Dinas Powys	£0.0	£0.0	£0.0	£0.0	£0.0	£0.0	£0.0	£0.0
LC Cornerswell Road	£0.0	£0.0	£0.0	£0.0	£0.0	£0.0	£0.0	£0.0
LC Dinas Powys Village	£0.0	£0.0	£0.0	£0.0	£0.0	£0.0	£0.0	£0.0
LC Fontygary Road Rhoose	£0.0	£0.0	£0.0	£0.0	£0.0	£0.0	£0.0	£0.0
LC Main Street Cadoxton	£0.9	£0.9	£0.0	£0.0	£0.0	£0.0	£0.9	£0.0
LC The Square St Athan	£0.0	£0.0	£0.0	£0.0	£0.0	£0.0	£0.0	£0.0
NC Castle Court - The Parade Dinas Powys	£1.7	£1.7	£0.0	£0.0	£0.0	£0.0	£0.0	£1.7
Out of Centre	£212.2	£175.3	£37.0	£113.4	£0.0	£37.0	£13.4	£48.5
OoC - Barry - Asda, Ffordd Y Mileniwm	£35.2	£35.2	£0.0	£30.7	£0.0	£0.0	£3.4	£1.1
OoC - Barry - Lidl, Cennin Pedr	£17.9	£17.9	£0.0	£14.7	£0.0	£0.0	£1.1	£2.2
OoC - Barry - Morrisons Superstore, Penny Way	£32.9	£32.9	£0.0	£26.4	£0.0	£0.0	£2.5	£4.0
OoC - Barry - Other	£2.8	£2.8	£0.0	£2.8	£0.0	£0.0	£0.0	£0.0
OoC - Barry - Tesco Superstore, Stirling Road	£22.3	£22.3	£0.0	£18.8	£0.0	£0.0	£1.2	£2.4
OoC - Culverhouse Cross - M&S Food Hall	£17.5	£17.5	£0.0	£2.0	£0.0	£0.0	£1.1	£14.4
OoC - Culverhouse Cross - Tesco Extra	£46.1	£16.6	£29.5	£10.0	£0.0	£29.5	£1.4	£5.2
OoC - Culverhouse Cross - Aldi	£15.6	£10.7	£4.8	£8.0	£0.0	£4.8	£2.7	£0.0
OoC - Penarth - Tesco Superstore, Terra Nova Way	£21.9	£19.2	£2.7	£0.0	£0.0	£2.7	£0.0	£19.2
OoC - Penarth	£0.0	£0.0	£0.0	£0.0	£0.0	£0.0	£0.0	£0.0
OoC - Other	£0.0	£0.0	£0.0	£0.0	£0.0	£0.0	£0.0	£0.0
Outside of VoG	£712.5	£35.5	£676.9	£2.7	£196.1	£480.8	£15.7	£17.2
Aberkenfig/ Sarn	£13.7	£0.0	£13.7	£0.0	£13.7	£0.0	£0.0	£0.0
Bridgend	£124.7	£16.9	£107.8	£0.0	£107.8	£0.0	£14.8	£2.1
Caerphilly	£27.2	£0.0	£27.2	£0.0	£3.0	£24.1	£0.0	£0.0
Cardiff	£361.2	£17.7	£343.4	£2.7	£0.0	£343.4	£0.0	£15.1
Pontyclun / Talbot Green	£91.6	£0.6	£91.0	£0.0	£42.2	£48.8	£0.6	£0.0
Pontypridd	£64.4	£0.0	£64.4	£0.0	£0.0	£64.4	£0.0	£0.0
Porth/Tonypandy	£14.9	£0.0	£14.9	£0.0	£14.9	£0.0	£0.0	£0.0
Outside of VoG - Other	£14.7	£0.2	£14.5	£0.0	£14.5	£0.0	£0.2	£0.0
TOTAL Note: Figures may not add up due to rounding	£960.1	£240.2	£719.9	£120.1	£202.1	£517.7	£48.7	£71.4

Vale of Glamorgan - Retail and Leisure Needs AssessmentNexus Planning

Table 3a: Top Up Food - (excluding SFT) Survey Results Shopping Patterns (%)

Destination	Zone 1	Zone 2	Zone 3	Zone 4	Zone 5
Vale of Glamorgan	91.1%	4.4%	11.5%	90.4%	87.9%
In Centre	24.3%	3.3%	2.1%	68.2%	29.2%
Barry - High Street / Broad Street	2.8%	0.0%	0.0%	0.0%	0.0%
Barry High Street / Broad Street - Other	2.8%	0.0%	0.0%	0.0%	0.0%
Barry - Holton Road	13.4%	0.0%	0.0%	0.0%	0.0%
Barry Holton Road - Other	13.4%	0.0%	0.0%	0.0%	0.0%
Penarth	0.0%	0.0%	0.6%	0.0%	18.7%
Penarth - Other	0.0%	0.0%	0.6%	0.0%	18.7%
Cowbridge	2.0%	3.3%	0.6%	26.6%	3.1%
Waitrose, Birds Lane	2.0%	3.3%	0.6%	18.4%	3.1%
Cowbridge - Other	0.0%	0.0%	0.0%	8.2%	0.0%
Llantwit Major	0.0%	0.0%	1.0%	39.0%	0.0%
Llantwit Major - Other	0.0%	0.0%	1.0%	39.0%	0.0%
Local and Neighbourhood Centres	6.1%	0.0%	0.0%	2.5%	7.4%
LC Barry Road	0.6%	0.0%	0.0%	0.0%	0.0%
LC Cardiff Road Dinas Powys	0.0%	0.0%	0.0%	0.0%	2.1%
LC Cornerswell Road	0.0%	0.0%	0.0%	0.0%	1.2%
LC Dinas Powys Village	0.0%	0.0%	0.0%	0.0%	0.6%
LC Fontygary Road Rhoose	2.1%	0.0%	0.0%	0.0%	0.0%
LC Main Street Cadoxton	3.5%	0.0%	0.0%	0.5%	0.0%
LC The Square St Athan	0.0%	0.0%	0.0%	2.1%	0.0%
NC Castle Court - The Parade Dinas Powys	0.0%	0.0%	0.0%	0.0%	3.5%
Out of Centre	66.8%	1.1%	9.4%	22.3%	58.8%
OoC - Barry - Asda, Ffordd Y Mileniwm	11.3%	0.0%	0.0%	5.1%	0.0%
OoC - Barry - Lidl, Cennin Pedr	9.2%	0.0%	0.0%	0.0%	4.1%
OoC - Barry - Morrisons Superstore, Penny Way	7.8%	0.0%	0.0%	2.4%	4.4%
OoC - Barry - Other	15.6%	0.0%	0.0%	0.5%	3.7%
OoC - Barry - Tesco Superstore, Stirling Road	5.7%	0.0%	0.0%	0.0%	0.0%
OoC - Culverhouse Cross - M&S Food Hall	0.6%	0.0%	1.0%	0.5%	9.6%
OoC - Culverhouse Cross - Tesco Extra	6.9%	0.0%	2.1%	3.2%	4.8%
OoC - Culverhouse Cross - Aldi	0.0%	0.0%	6.3%	1.6%	0.0%
OoC - Penarth - Tesco Superstore, Terra Nova Way	0.6%	0.0%	0.0%	0.0%	11.9%
OoC - Penarth	0.0%	0.0%	0.0%	0.0%	10.2%
OoC - Other	9.1%	1.1%	0.0%	9.0%	10.0%
Outside of VoG	8.9%	95.6%	88.5%	9.6%	12.1%
Aberkenfig/ Sarn	0.0%	3.3%	0.0%	0.0%	0.0%
Bridgend	0.0%	55.3%	0.0%	3.8%	0.0%
Caerphilly	0.0%	0.0%	6.7%	0.0%	0.0%
Cardiff	8.0%	1.1%	52.9%	0.5%	12.1%
Pontyclun / Talbot Green	0.0%	15.7%	7.0%	2.9%	0.0%
Pontypridd	0.0%	0.0%	10.5%	0.0%	0.0%
Porth/Tonypandy	0.0%	2.1%	0.0%	0.0%	0.0%
Outside of VoG - Other	1.0%	18.2%	11.4%	2.4%	0.0%
TOTAL	100.0%	100.0%	100.0%	100.0%	100.0%
Notes					

Notes

a. Figures may not add up due to rounding b. The data is derived from Appendix 1 the NEMS Report (Appendix B of the Study).

Table 3b: Top Up Food - (excluding SFT) Weighted Shopping Patterns reflecting the mean spend at each location (%)

Destination	Total	Inner Study Area (Zones 1, 4 and 5) (%)	Outer Study Area (Zones 2 and 3) (%)	Zone 1	Zone 2	Zone 3	Zone 4	Zone 5
Vale of Glamorgan	30.7%	88.7%	11.4%	92.9%	6.7%	13.2%	89.5%	81.1%
In Centre	9.6%	31.3%	2.4%	24.1%	4.6%	1.6%	66.9%	19.1%
Barry - High Street / Broad Street	0.5%	2.2%	0.0%	4.4%	0.0%	0.0%	0.0%	0.0%
Barry High Street / Broad Street - Other	0.5%	2.2%	0.0%	4.4%	0.0%	0.0%	0.0%	0.0%
Barry - Holton Road	1.8%	7.1%	0.0%	14.2%	0.0%	0.0%	0.0%	0.0%
Barry Holton Road - Other	1.8%	7.1%	0.0%	14.2%	0.0%	0.0%	0.0%	0.0%
Penarth	1.1%	3.3%	0.3%	0.0%	0.0%	0.5%	0.0%	11.0%
Penarth - Other	1.1%	3.3%	0.3%	0.0%	0.0%	0.5%	0.0%	11.0%
Cowbridge	3.6%	9.2%	1.7%	2.4%	4.6%	0.6%	34.1%	3.7%
Waitrose, Birds Lane	3.1%	7.3%	1.7%	2.4%	4.6%	0.6%	24.7%	3.7%
Cowbridge - Other	0.5%	1.9%	0.0%	0.0%	0.0%	0.0%	9.4%	0.0%
Llantwit Major	1.8%	6.3%	0.4%	0.0%	0.0%	0.5%	31.2%	0.0%
Llantwit Major - Other	1.8%	6.3%	0.4%	0.0%	0.0%	0.5%	31.2%	0.0%
Local and Neighbourhood Centres	0.8%	3.2%	0.0%	3.2%	0.0%	0.0%	1.6%	4.5%
LC Barry Road	0.0%	0.0%	0.0%	0.1%	0.0%	0.0%	0.0%	0.0%
LC Cardiff Road Dinas Powys	0.1%	0.5%	0.0%	0.0%	0.0%	0.0%	0.0%	1.7%
LC Cornerswell Road	0.1%	0.2%	0.0%	0.0%	0.0%	0.0%	0.0%	0.8%
LC Dinas Powys Village	0.0%	0.0%	0.0%	0.0%	0.0%	0.0%	0.0%	0.1%
LC Fontygary Road Rhoose	0.1%	0.3%	0.0%	0.5%	0.0%	0.0%	0.0%	0.0%
LC Main Street Cadoxton	0.3%	1.4%	0.0%	2.6%	0.0%	0.0%	0.4%	0.0%
LC The Square St Athan	0.1%	0.3%	0.0%	0.0%	0.0%	0.0%	1.2%	0.0%
NC Castle Court - The Parade Dinas Powys	0.1%	0.5%	0.0%	0.0%	0.0%	0.0%	0.0%	1.8%
Out of Centre	21.1%	57.4%	9.0%	68.8%	2.0%	11.7%	22.6%	62.0%
OoC - Barry - Asda, Ffordd Y Mileniwm	1.8%	7.3%	0.0%	12.3%	0.0%	0.0%	6.0%	0.0%
OoC - Barry - Lidl, Cennin Pedr	1.6%	6.2%	0.0%	9.9%	0.0%	0.0%	0.0%	4.2%
OoC - Barry - Morrisons Superstore, Penny Way	1.5%	5.8%	0.0%	8.0%	0.0%	0.0%	2.7%	4.3%
OoC - Barry - Other	2.4%	9.6%	0.0%	16.3%	0.0%	0.0%	0.7%	4.3%
OoC - Barry - Tesco Superstore, Stirling Road	1.1%	4.3%	0.0%	8.6%	0.0%	0.0%	0.0%	0.0%
OoC - Culverhouse Cross - M&S Food Hall	3.1%	7.8%	1.5%	1.4%	0.0%	2.1%	1.3%	23.0%
OoC - Culverhouse Cross - Tesco Extra	2.3%	5.3%	1.2%	6.6%	0.0%	1.7%	3.4%	4.4%
OoC - Culverhouse Cross - Aldi	4.4%	0.5%	5.6%	0.0%	0.0%	7.9%	2.6%	0.0%
OoC - Penarth - Tesco Superstore, Terra Nova Way	0.9%	3.6%	0.0%	0.5%	0.0%	0.0%	0.0%	11.1%
OoC - Penarth	0.4%	1.6%	0.0%	0.0%	0.0%	0.0%	0.0%	5.3%
OoC - Other	1.8%	5.4%	0.6%	5.2%	2.0%	0.0%	6.0%	5.3%
Outside of VoG	69.3%	11.3%	88.6%	7.1%	93.3%	86.8%	10.5%	18.9%
Aberkenfig/ Sarn	0.7%	0.0%	0.9%	0.0%	3.3%	0.0%	0.0%	0.0%
Bridgend	10.8%	0.9%	14.0%	0.0%	50.0%	0.0%	4.7%	0.0%
Caerphilly	6.5%	0.0%	8.7%	0.0%	0.0%	12.1%	0.0%	0.0%
Cardiff	32.9%	9.0%	40.9%	6.6%	1.9%	56.1%	0.5%	18.9%
Pontyclun / Talbot Green	6.0%	0.6%	7.8%	0.0%	15.5%	4.9%	3.1%	0.0%
Pontypridd	4.2%	0.0%	5.6%	0.0%	0.0%	7.8%	0.0%	0.0%
Porth/Tonypandy	0.5%	0.0%	0.6%	0.0%	2.3%	0.0%	0.0%	0.0%
Outside of VoG - Other	7.7%	0.7%	10.1%	0.5%	20.4%	6.0%	2.2%	0.0%
TOTAL	100.0%	100.0%	100.0%	100.0%	100.0%	100.0%	100.0%	100.0%

Notes

b. The data is calculated by taking the figures in table 3a, and adjusting them pro-rata to take account of the mean spend at each location as referenced in Appendix 6 the NEMS Report (Appendix B of the Study). There are a number of locations for which respondents refused to state their spend, and hence the total Study's mean figure is utilised in such cases.

a. Figures may not add up due to rounding

Table 3c: Top Up Food - (excluding SFT) Expenditure based on Weighted Shopping Patterns - (2023) (£m)

Destination	Total	Inner Study Area (Zones 1, 4 and 5) (£m)	Outer Study Area (Zones 2 and 3) (£m)	Zone 1	Zone 2	Zone 3	Zone 4	Zone 5
Vale of Glamorgan	£98.4	£71.0	£27.3	£37.2	£4.5	£22.8	£14.5	£19.3
In Centre	£30.9	£25.1	£5.8	£9.7	£3.1	£2.7	£10.9	£4.5
Barry - High Street / Broad Street	£1.8	£1.8	£0.0	£1.8	£0.0	£0.0	£0.0	£0.0
Barry High Street / Broad Street - Other	£1.8	£1.8	£0.0	£1.8	£0.0	£0.0	£0.0	£0.0
Barry - Holton Road	£5.7	£5.7	£0.0	£5.7	£0.0	£0.0	£0.0	£0.0
Barry Holton Road - Other	£5.7	£5.7	£0.0	£5.7	£0.0	£0.0	£0.0	£0.0
Penarth	£3.4	£2.6	£0.8	£0.0	£0.0	£0.8	£0.0	£2.6
Penarth - Other	£3.4	£2.6	£0.8	£0.0	£0.0	£0.8	£0.0	£2.6
Cowbridge	£11.5	£7.4	£4.1	£1.0	£3.1	£1.0	£5.5	£0.9
Waitrose, Birds Lane	£10.0	£5.8	£4.1	£1.0	£3.1	£1.0	£4.0	£0.9
Cowbridge - Other	£1.5	£1.5	£0.0	£0.0	£0.0	£0.0	£1.5	£0.0
Llantwit Major	£5.9	£5.1	£0.8	£0.0	£0.0	£0.8	£5.1	£0.0
Llantwit Major - Other	£5.9	£5.1	£0.8	£0.0	£0.0	£0.8	£5.1	£0.0
Local and Neighbourhood Centres	£2.6	£2.6	£0.0	£1.3	£0.0	£0.0	£0.3	£1.1
LC Barry Road	£0.0	£0.0	£0.0	£0.0	£0.0	£0.0	£0.0	£0.0
LC Cardiff Road Dinas Powys	£0.4	£0.4	£0.0	£0.0	£0.0	£0.0	£0.0	£0.4
LC Cornerswell Road	£0.2	£0.2	£0.0	£0.0	£0.0	£0.0	£0.0	£0.2
LC Dinas Powys Village	£0.0	£0.0	£0.0	£0.0	£0.0	£0.0	£0.0	£0.0
LC Fontygary Road Rhoose	£0.2	£0.2	£0.0	£0.2	£0.0	£0.0	£0.0	£0.0
LC Main Street Cadoxton	£1.1	£1.1	£0.0	£1.0	£0.0	£0.0	£0.1	£0.0
LC The Square St Athan	£0.2	£0.2	£0.0	£0.0	£0.0	£0.0	£0.2	£0.0
NC Castle Court - The Parade Dinas Powys	£0.4	£0.4	£0.0	£0.0	£0.0	£0.0	£0.0	£0.4
Out of Centre	£67.5	£46.0	£21.5	£27.5	£1.4	£20.2	£3.7	£14.8
OoC - Barry - Asda, Ffordd Y Mileniwm	£5.9	£5.9	£0.0	£4.9	£0.0	£0.0	£1.0	£0.0
OoC - Barry - Lidl, Cennin Pedr	£5.0	£5.0	£0.0	£4.0	£0.0	£0.0	£0.0	£1.0
OoC - Barry - Morrisons Superstore, Penny Way	£4.7	£4.7	£0.0	£3.2	£0.0	£0.0	£0.4	£1.0
OoC - Barry - Other	£7.7	£7.7	£0.0	£6.5	£0.0	£0.0	£0.1	£1.0
OoC - Barry - Tesco Superstore, Stirling Road	£3.4	£3.4	£0.0	£3.4	£0.0	£0.0	£0.0	£0.0
OoC - Culverhouse Cross - M&S Food Hall	£9.9	£6.2	£3.6	£0.6	£0.0	£3.6	£0.2	£5.5
OoC - Culverhouse Cross - Tesco Extra	£7.2	£4.2	£3.0	£2.6	£0.0	£3.0	£0.5	£1.1
OoC - Culverhouse Cross - Aldi	£14.0	£0.4	£13.6	£0.0	£0.0	£13.6	£0.4	£0.0
OoC - Penarth - Tesco Superstore, Terra Nova Way	£2.8	£2.8	£0.0	£0.2	£0.0	£0.0	£0.0	£2.6
OoC - Penarth	£1.3	£1.3	£0.0	£0.0	£0.0	£0.0	£0.0	£1.3
OoC - Other	£5.7	£4.3	£1.4	£2.1	£1.4	£0.0	£1.0	£1.3
Outside of VoG	£221.7	£9.0	£212.6	£2.8	£62.9	£149.7	£1.7	£4.5
Aberkenfig/ Sarn	£2.2	£0.0	£2.2	£0.0	£2.2	£0.0	£0.0	£0.0
Bridgend	£34.4	£0.8	£33.7	£0.0	£33.7	£0.0	£0.8	£0.0
Caerphilly	£20.8	£0.0	£20.8	£0.0	£0.0	£20.8	£0.0	£0.0
Cardiff	£105.2	£7.2	£98.0	£2.6	£1.3	£96.8	£0.1	£4.5
Pontyclun / Talbot Green	£19.3	£0.5	£18.8	£0.0	£10.4	£8.4	£0.5	£0.0
Pontypridd	£13.4	£0.0	£13.4	£0.0	£0.0	£13.4	£0.0	£0.0
Porth/Tonypandy	£1.5	£0.0	£1.5	£0.0	£1.5	£0.0	£0.0	£0.0
Outside of VoG - Other	£24.7	£0.6	£24.2	£0.2	£13.8	£10.4	£0.4	£0.0
TOTAL	£320.0	£80.1	£240.0	£40.0	£67.4	£172.6	£16.2	£23.8

Vale of Glamorgan - Retail and Leisure Needs AssessmentNexus Planning

Table 4a: Convenience Goods - (excluding SFT) Weighted Shopping Patterns reflecting the mean spend at each location (%)

Destination	Total	Inner Study Area (Zones 1, 4 and 5) (%)	Outer Study Area (Zones 2 and 3) (%)	Zone 1	Zone 2	Zone 3	Zone 4	Zone 5
Vale of Glamorgan	27.0%	86.1%	7.3%	96.6%	3.9%	8.7%	73.2%	77.2%
In Centre	5.2%	17.0%	1.2%	8.6%	3.4%	0.4%	47.0%	10.7%
Barry - High Street / Broad Street	0.1%	0.5%	0.0%	1.1%	0.0%	0.0%	0.0%	0.0%
Barry High Street / Broad Street - Other	0.1%	0.5%	0.0%	1.1%	0.0%	0.0%	0.0%	0.0%
Barry - Holton Road	0.6%	2.2%	0.0%	4.4%	0.0%	0.0%	0.0%	0.0%
Barry Holton Road - Other	0.6%	2.2%	0.0%	4.4%	0.0%	0.0%	0.0%	0.0%
Penarth	0.5%	1.6%	0.1%	0.0%	0.0%	0.1%	0.0%	5.4%
Penarth - Other	0.5%	1.6%	0.1%	0.0%	0.0%	0.1%	0.0%	5.4%
Cowbridge	2.9%	8.3%	1.1%	2.3%	3.4%	0.1%	31.7%	2.5%
Waitrose, Birds Lane	2.6%	7.4%	1.1%	2.3%	3.4%	0.1%	27.3%	2.5%
Cowbridge - Other	0.2%	0.9%	0.0%	0.0%	0.0%	0.0%	4.4%	0.0%
Llantwit Major	0.8%	2.7%	0.1%	0.0%	0.0%	0.1%	13.5%	0.0%
Llantwit Major - Other	0.8%	2.7%	0.1%	0.0%	0.0%	0.1%	13.5%	0.0%
Local and Neighbourhood Centres	0.4%	1.6%	0.0%	0.8%	0.0%	0.0%	1.8%	2.9%
LC Barry Road	0.0%	0.0%	0.0%	0.0%	0.0%	0.0%	0.0%	0.0%
LC Cardiff Road Dinas Powys	0.0%	0.1%	0.0%	0.0%	0.0%	0.0%	0.0%	0.4%
LC Cornerswell Road	0.0%	0.1%	0.0%	0.0%	0.0%	0.0%	0.0%	0.2%
LC Dinas Powys Village	0.0%	0.0%	0.0%	0.0%	0.0%	0.0%	0.0%	0.0%
LC Fontygary Road Rhoose	0.0%	0.1%	0.0%	0.1%	0.0%	0.0%	0.0%	0.0%
LC Main Street Cadoxton	0.2%	0.6%	0.0%	0.6%	0.0%	0.0%	1.5%	0.0%
LC The Square St Athan	0.0%	0.1%	0.0%	0.0%	0.0%	0.0%	0.3%	0.0%
NC Castle Court - The Parade Dinas Powys	0.2%	0.7%	0.0%	0.0%	0.0%	0.0%	0.0%	2.2%
Out of Centre	21.9%	69.1%	6.1%	88.0%	0.5%	8.3%	26.2%	66.5%
OoC - Barry - Asda, Ffordd Y Mileniwm	3.2%	12.8%	0.0%	22.2%	0.0%	0.0%	6.8%	1.2%
OoC - Barry - Lidl, Cennin Pedr	1.8%	7.2%	0.0%	11.7%	0.0%	0.0%	1.6%	3.4%
OoC - Barry - Morrisons Superstore, Penny Way	2.9%	11.7%	0.0%	18.5%	0.0%	0.0%	4.5%	5.3%
OoC - Barry - Other	0.8%	3.3%	0.0%	5.8%	0.0%	0.0%	0.2%	1.1%
OoC - Barry - Tesco Superstore, Stirling Road	2.0%	8.1%	0.0%	13.9%	0.0%	0.0%	1.8%	2.5%
OoC - Culverhouse Cross - M&S Food Hall	2.1%	7.4%	0.4%	1.6%	0.0%	0.5%	2.1%	20.9%
OoC - Culverhouse Cross - Tesco Extra	4.2%	6.5%	3.4%	7.9%	0.0%	4.7%	3.0%	6.5%
OoC - Culverhouse Cross - Aldi	2.3%	3.5%	1.9%	5.0%	0.0%	2.7%	4.8%	0.0%
OoC - Penarth - Tesco Superstore, Terra Nova Way	1.9%	6.9%	0.3%	0.1%	0.0%	0.4%	0.0%	23.0%
OoC - Penarth	0.1%	0.4%	0.0%	0.0%	0.0%	0.0%	0.0%	1.4%
OoC - Other	0.4%	1.3%	0.1%	1.3%	0.5%	0.0%	1.5%	1.3%
Outside of VoG	73.0%	13.9%	92.7%	3.4%	96.1%	91.3%	26.8%	22.8%
Aberkenfig/ Sarn	1.2%	0.0%	1.7%	0.0%	5.9%	0.0%	0.0%	0.0%
Bridgend	12.4%	5.5%	14.7%	0.0%	52.5%	0.0%	24.0%	2.2%
Caerphilly	3.7%	0.0%	5.0%	0.0%	1.1%	6.5%	0.0%	0.0%
Cardiff	36.4%	7.8%	46.0%	3.3%	0.5%	63.8%	0.1%	20.6%
Pontyclun / Talbot Green	8.7%	0.4%	11.4%	0.0%	19.5%	8.3%	1.7%	0.0%
Pontypridd	6.1%	0.0%	8.1%	0.0%	0.0%	11.3%	0.0%	0.0%
Porth/Tonypandy	1.3%	0.0%	1.7%	0.0%	6.1%	0.0%	0.0%	0.0%
Outside of VoG - Other	3.1%	0.3%	4.0%	0.1%	10.5%	1.5%	0.9%	0.0%
TOTAL	100.0%	100.0%	100.0%	100.0%	100.0%	100.0%	100.0%	100.0%

Table 4b: Convenience Goods - (excluding SFT) Expenditure based on Weighted Shopping Patterns - (2023) (£m)

Destination	Total	Inner Study Area (Zones 1, 4 and 5) (£m)	Outer Study Area (Zones 2 and 3) (£m)	Zone 1	Zone 2	Zone 3	Zone 4	Zone 5
Vale of Glamorgan	£346.0	£275.7	£70.3	£154.6	£10.5	£59.8	£47.6	£73.5
In Centre	£66.3	£54.5	£11.8	£13.7	£9.1	£2.7	£30.5	£10.2
Barry - High Street / Broad Street	£1.8	£1.8	£0.0	£1.8	£0.0	£0.0	£0.0	£0.0
Barry High Street / Broad Street - Other	£1.8	£1.8	£0.0	£1.8	£0.0	£0.0	£0.0	£0.0
Barry - Holton Road	£7.1	£7.1	£0.0	£7.1	£0.0	£0.0	£0.0	£0.0
Barry Holton Road - Other	£7.1	£7.1	£0.0	£7.1	£0.0	£0.0	£0.0	£0.0
Penarth	£5.9	£5.1	£0.8	£0.0	£0.0	£0.8	£0.0	£5.1
Penarth - Other	£5.9	£5.1	£0.8	£0.0	£0.0	£0.8	£0.0	£5.1
Cowbridge	£36.7	£26.6	£10.1	£3.6	£9.1	£1.0	£20.6	£2.4
Waitrose, Birds Lane	£33.8	£23.7	£10.1	£3.6	£9.1	£1.0	£17.7	£2.4
Cowbridge - Other	£2.9	£2.9	£0.0	£0.0	£0.0	£0.0	£2.9	£0.0
Llantwit Major	£9.6	£8.8	£0.8	£0.0	£0.0	£0.8	£8.8	£0.0
Llantwit Major - Other	£9.6	£8.8	£0.8	£0.0	£0.0	£0.8	£8.8	£0.0
Local and Neighbourhood Centres	£5.2	£5.2	£0.0	£1.3	£0.0	£0.0	£1.2	£2.7
LC Barry Road	£0.0	£0.0	£0.0	£0.0	£0.0	£0.0	£0.0	£0.0
LC Cardiff Road Dinas Powys	£0.4	£0.4	£0.0	£0.0	£0.0	£0.0	£0.0	£0.4
LC Cornerswell Road	£0.2	£0.2	£0.0	£0.0	£0.0	£0.0	£0.0	£0.2
LC Dinas Powys Village	£0.0	£0.0	£0.0	£0.0	£0.0	£0.0	£0.0	£0.0
LC Fontygary Road Rhoose	£0.2	£0.2	£0.0	£0.2	£0.0	£0.0	£0.0	£0.0
LC Main Street Cadoxton	£2.0	£2.0	£0.0	£1.0	£0.0	£0.0	£1.0	£0.0
LC The Square St Athan	£0.2	£0.2	£0.0	£0.0	£0.0	£0.0	£0.2	£0.0
NC Castle Court - The Parade Dinas Powys	£2.1	£2.1	£0.0	£0.0	£0.0	£0.0	£0.0	£2.1
Out of Centre	£279.7	£221.2	£58.5	£140.9	£1.4	£57.1	£17.0	£63.3
OoC - Barry - Asda, Ffordd Y Mileniwm	£41.1	£41.1	£0.0	£35.6	£0.0	£0.0	£4.4	£1.1
OoC - Barry - Lidl, Cennin Pedr	£22.9	£22.9	£0.0	£18.7	£0.0	£0.0	£1.1	£3.2
OoC - Barry - Morrisons Superstore, Penny Way	£37.6	£37.6	£0.0	£29.6	£0.0	£0.0	£2.9	£5.0
OoC - Barry - Other	£10.5	£10.5	£0.0	£9.3	£0.0	£0.0	£0.1	£1.0
OoC - Barry - Tesco Superstore, Stirling Road	£25.8	£25.8	£0.0	£22.2	£0.0	£0.0	£1.2	£2.4
OoC - Culverhouse Cross - M&S Food Hall	£27.3	£23.7	£3.6	£2.5	£0.0	£3.6	£1.3	£19.9
OoC - Culverhouse Cross - Tesco Extra	£53.3	£20.8	£32.4	£12.7	£0.0	£32.4	£2.0	£6.2
OoC - Culverhouse Cross - Aldi	£29.5	£11.1	£18.4	£8.0	£0.0	£18.4	£3.1	£0.0
OoC - Penarth - Tesco Superstore, Terra Nova Way	£24.7	£22.1	£2.7	£0.2	£0.0	£2.7	£0.0	£21.9
OoC - Penarth	£1.3	£1.3	£0.0	£0.0	£0.0	£0.0	£0.0	£1.3
OoC - Other	£5.7	£4.3	£1.4	£2.1	£1.4	£0.0	£1.0	£1.3
Outside of VoG	£934.1	£44.6	£889.5	£5.5	£259.0	£630.5	£17.4	£21.7
Aberkenfig/ Sarn	£15.9	£0.0	£15.9	£0.0	£15.9	£0.0	£0.0	£0.0
Bridgend	£159.2	£17.7	£141.5	£0.0	£141.5	£0.0	£15.6	£2.1
Caerphilly	£48.0	£0.0	£48.0	£0.0	£3.0	£44.9	£0.0	£0.0
Cardiff	£466.4	£25.0	£441.5	£5.3	£1.3	£440.2	£0.1	£19.6
Pontyclun / Talbot Green	£110.9	£1.1	£109.8	£0.0	£52.6	£57.2	£1.1	£0.0
Pontypridd	£77.8	£0.0	£77.8	£0.0	£0.0	£77.8	£0.0	£0.0
Porth/Tonypandy	£16.4	£0.0	£16.4	£0.0	£16.4	£0.0	£0.0	£0.0
Outside of VoG - Other	£39.4	£0.8	£38.6	£0.2	£28.2	£10.4	£0.6	£0.0
TOTAL	£1,280.1	£320.3	£959.8	£160.1	£269.5	£690.3	£65.0	£95.2

Nexus Planning

Table 5: Convenience goods benchmark (2023)

Destination	Gross Retail Floorspace (sq m)	Net Sales Area (sq m)	Net Convenience Sales Area (sq m)	Sales Density (£ per sq m)	Benchmark Turnover (£m)	Survey Turnover (£m)	Survey Turnover (With 2% Inflow from Beyond Study Area) (£m)	Trading Position against Benchmark (£m)	Trading Position against Benchmark (%)
Vale of Glamorgan					£279.0	£346.0	£352.9	£73.9	26.5%
In Centre					£48.2	£66.3	£67.6	19.4	40.2%
Barry - High Street / Broad Street					£1.8	£1.8	£1.8	0.0	0.0%
Barry High Street / Broad Street - Other					£1.8	£1.8	£1.8	0.0	0.0%
Barry - Holton Road					£7.2	£7.1	£7.2	0.0	0.0%
Barry Holton Road - Other					£7.2	£7.1	£7.2	0.0	0.0%
Penarth					£6.1	£5.9	£6.1	0.0	0.0%
Penarth - Other					£6.1	£5.9	£6.1	0.0	0.0%
Cowbridge					£18.1	£36.7	£37.4	19.4	107.3%
Waitrose, Birds Lane	2028	1420	1162	£13,040	£15.1	£33.8	£34.5	19.4	127.9%
Cowbridge - Other					£2.9	£2.9	£2.9	0.0	0.0%
Llantwit Major					£9.8	£9.6	£9.8	0.0	0.0%
Llantwit Major - Other					£9.8	£9.6	£9.8	0.0	0.0%
Local and Neighbourhood Centres					£5.3	£5.2	£5.3	0.0	0.0%
LC Barry Road					£0.0	£0.0	£0.0	0.0	0.0%
LC Cardiff Road Dinas Powys					£0.4	£0.4	£0.4	0.0	0.0%
LC Cornerswell Road					£0.2	£0.2	£0.2	0.0	0.0%
LC Dinas Powys Village					£0.0	£0.0	£0.0	0.0	0.0%
LC Fontygary Road Rhoose					£0.2	£0.2	£0.2	0.0	0.0%
LC Main Street Cadoxton					£2.0	£2.0	£2.0	0.0	0.0%
LC The Square St Athan					£0.2	£0.2	£0.2	0.0	0.0%
NC Castle Court - The Parade Dinas Powys					£2.2	£2.1	£2.2	0.0	0.0%
Out of Centre					£230.7	£279.7	£285.3	54.6	23.6%
OoC - Barry - Asda, Ffordd Y Mileniwm	5385	3770	2293	£13,052	£29.9	£41.1	£41.9	12.0	40.1%
OoC - Barry - Lidl, Cennin Pedr	1918	1343	1059	£8,306	£8.8	£22.9	£23.4	14.6	165.9%
OoC - Barry - Morrisons Superstore, Penny Way	6246	4372	3234	£11,560	£37.4	£37.6	£38.3	0.9	2.5%
OoC - Barry - Other					£10.7	£10.5	£10.7	0.0	0.0%
OoC - Barry - Tesco Superstore, Stirling Road	4414	3090	2095	£12,823	£26.9	£25.8	£26.3	-0.6	-2.1%
OoC - Culverhouse Cross - M&S Food Hall	1756	1580	1427	£10,361	£14.8	£27.3	£27.9	13.1	88.6%
OoC - Culverhouse Cross - Tesco Extra	9406	6584	4464	£12,823	£57.2	£53.3	£54.3	-2.9	-5.1%
OoC - Culverhouse Cross - Aldi	1939	1357	1189	£10,375	£12.3	£29.5	£30.1	17.8	144.2%
OoC - Penarth - Tesco Superstore, Terra Nova Way	4210	2947	1998	£12,823	£25.6	£24.7	£25.2	-0.4	-1.5%
OoC - Penarth					£1.3	£1.3	£1.3	0.0	0.0%
OoC - Other					£5.8	£5.7	£5.8	0.0	0.0%

Notes:

a. Due to the level of data available, the benchmarking exercise is informed by research collected in relation to the larger national supermarket operators only (namely Tesco, Sainsbury, Asda, Morrisons, Waitrose, M&S, Aldi and Lidl), based on the destinations listed in Tables 2 and 3 - the relevant stores are shown in blue. Assumption is made that all other stores are trading at 'equilibrium' with benchmark - shown in black.

b. The gross retail floorspace has been sourced from Valuation Office Agency (VOA), other than for M&S Food Hall in Culverhouse Cross whereby the information was sourced from plans submitted with 2014/00015/FUL

c. Based on Nexus Planning professional judgement Net sales area is assumed to be 70% of the gross retail floorspace, other than for M&S Food Hall in Culverhouse Cross whereby this is assubmed to be 90% due to the Food Hall forming a part of a larger M&S department store.

d. The the proportion of net floorspace dedicated to convenience goods sales is taken from the company benchmark average (sourced from GlobalData 2022).

e. The average sales density has been sourced from GlobalData 2022.

f. For the stores shown in blue, the benchmark convenience turnover is calculated by multiplying the sales area by the sales density. It is assumed that all other stores are 'trading at equilibrium' (i.e. their 'benchmark' turnover equates to that identified by the survey in table 4b plus the 2% inflow).
g. Survey derived performance of stores is sourced from Table 4b.

Figures may not add up due to rounding 2020 prices

Nexus Planning

2020 Prices

Table 6a: Convenience goods market share derived turnover (based on household survey results, as weighted)

		2023 Survey Turnover (£m)			2036 Survey Turnover (£m)
Expenditure in the Study Area (£m)		1280.1	1280.3	1301.3	1325.2
Expenditure directed to Vale of Glamorgan Council Area	27.0%	346.0	346.0	351.7	358.2

Notes:
a. Market Share percentage figures are derived from Table 4a. This is then applied to the total convenience goods expenditure available (excluding SFT) as taken from Table 1b

Table 6b: Convenience goods market share derived turnover, and assumed inflow from outside of the Study Area (£m)

	Estimated 'Inflow' from Outside Study Area	2023 Turnover with Inflow (£m)	2026 Turnover with Inflow (£m)	2031 Turnover with Inflow (£m)	2036 Turnover with Inflow (£m)
Expenditure directed to Vale of Glamorgan Council Area	2.0%	352.9	353.0	358.7	365.3

Notes:

a. The inflow figures have been estimated by Nexus. This is then applied to the survey turnover as presented in Table 6a.

Table 6c: Benchmark Turnovers (£m)

	2023	2026	2031	2036
	Benchmark	Benchmark	Benchmark	Benchmark
	Turnover (£m)	Turnover (£m)	Turnover (£m)	Turnover (£m)
Vale of Glamorgan Council Area	279.0	297.1	298.0	298.0

Notes:

a. Benchmark turnover figure at 2023 is sourced from Table 5. It is then "grown" to the respective years using Figure 4a (density growth rate) of Experian Retail Planner Briefing Note 20.

Table 6d: Extant convenience goods commitments

Site Address	Application Reference	Summary of the Proposal	Net* Convenience Floorspace (sqm)		Estimated Convenience Turnover (£ m) - 2023	Estimated Convenience Turnover (£ m) - 2026	Estimated Convenience Turnover (£ m) 2031	Estimated Convenience Turnover (£ m) 2036
Royal Bank of Scotland Plc., 142- 144, Holton Road, Barry	2022/00704/FUL	Change of use for A2 (Bank) to A1 (Retail Shop).	275	8000	2.2	2.3	2.4	2.4
Unit C and Unit D, Valegate Retail Park, Culverhouse Cross		Amalgamation of vacant Dreams and Mothercare units to form Poundland. 2532 sqm total area of which up to 30% could be dedicated to convenience goods.	760	8000	6.1	6.5	6.5	6.5
Cardiff Council Area			1035		8.3	8.8	8.8	8.8

- **Notes:**a. The list of commitments and the associated net sales areas have been provided by the Council.
- b. Sales density is assumed to be £8,000 based on Nexus Planning judgement.
- c. The turnover for respective years is "grown" using Figure 4a (density growth rate) of Experian Retail Planner Briefing Note 20.

Vale of Glamorgan - Retail and Leisure Needs Assessment

Nexus Planning

2020 Prices

Table 7a: Convenience Goods Capacity Assessment

		2023	2026	2031	2036
STEP 1:	Survey Derived (with Inflow) Turnover of all Floorspace (£m):	£352.9	£353.0	£358.7	£365.3
STEP 2:	Total Forcast "Benchmark" Turnover of all Floorspace (£m)	£279.0	£297.1	£298.0	£298.0
STEP 3:	Available Expenditure before commitments (£m)		£55.9	£60.7	£67.3
STEP 4:	Turnover of all committed floorspace (£m)		£8.8	£8.8	£8.8
STEP 5:	Surplus Expenditure (£m)		£47.0	£51.9	£58.5
STEP 6:	MAXIMUM FORECAST CAPACITY FOR NEW Convenience FLOORSPACE:				
	(i) Estimated Average Sales Density of New Floorspace (£ per sq m):	£9,340.5	£9,948.4	£9,978.3	£9,978.3
	(ii) MAXIMUM "Net" Floorspace Capacity (sq m):		4,729	5,201	5,862
	(iii) Assumed Net / Gross Floorspace Ratio:		70%	70%	70%
	(iv) Gross Floorspace Capacity (sq m):		6,756	7,429	8,374
STEP 7:	MINIMUM FORECAST CAPACITY FOR NEW Convenience FLOORSPACE:				
	(i) Estimated Average Sales Density of New Floorspace (£ per sq m):	£12,786.8	£13,619.0	£13,659.9	£13,659.9
	(ii) MINIMUM "Net" Floorspace Capacity (sq m):		3,454	3,799	4,282
	(iii) Assumed Net / Gross Floorspace Ratio:		70%	70%	70%
	(iv) Gross Floorspace Capacity (sq m):		4,935	5,427	6,117

Notes
STEP 1: Survey Derived (with Inflow) turnover is derived from Table 6b.

STEP 3: Available Expenditure before commitments is derived from Steps 1 and 2.

STEP 4: The turnover of all known commitments has been derived from Table 6d. It is assumed that all commitments would be operational and with mature trading conditions by 2026.

STEP 5: Surplus Expenditure incorporates the forecast turnover of all commitments (Step 4).

STEP 6: The 'net' residual expenditure is converted into a net/gross floorspace capacity, based on Nexus judgement utilising the average sales density of deep discounter operators (Aldi and Lidl) as sourced from GlobalData 2022. The sales density for respective years is "grown" using Figure 4a (density growth rate) of Experian Retail Planner Briefing Note 20.

STEP 7: The 'net' residual expenditure is converted into a net/gross floorspace capacity, based on Nexus judgement utilising the average sales density of Top 4 operators (Asda, Tesco, Sainsbury's and Morrisons) as sourced from GlobalData 2022. The sales density for respective years is "grown" using Figure 4a (density growth rate) of Experian Retail Planner Briefing Note 20.

Nexus Planning

2020 Prices

Table 8a: Population and comparison goods expenditure per capita (excluding SFT)

		Popula	ntion		Population Growth	Compariso	on expenditure	per capita (excl	uding SFT)
Zone	2023	2026	2031	2036	2023-2036	2023	2026	2031	2036
Zone 1	69,968	71,212	72,925	74,443	6.4%	£4,039	£4,083	£4,611	£5,278
Zone 2	119,247	120,701	122,868	124,982	4.8%	£4,094	£4,139	£4,673	£5,350
Zone 3	306,961	310,152	315,350	318,876	3.9%	£3,947	£3,990	£4,505	£5,157
Zone 4	26,229	26,670	27,215	27,705	5.6%	£4,734	£4,786	£5,404	£6,186
Zone 5	38,356	38,889	39,689	40,298	5.1%	£4,670	£4,721	£5,331	£6,102
Inner Study Area (Zones 1, 4 and 5)	134,553	136,771	139,829	142,446	5.9%				
Total Study Area	560,761	567,624	578,047	586,304	4.6%				

Notes

a. Zones are based on Postcode georgraphy as shown on the plan at Appendix A

b. Population data for Zones 2 to 3 is sourced from Experian MMG3 data (2021 report). Population data for Zones 1, 4, and 5 is sourced from Experian MMG3 data (2021 report) for the year 2023, it is then projected forward pro-rata based on Council data derived from Edge Analytics dwelling led (10 year average completions) scenario which forecasts population growth up to 2036.

c. Per capita expenditure figures are derived from Experian MMG3 data (2021 report) at 2020 - the 2020 figures are then projected to the assessment years using "Ex. SFT adjusted for sales via stores' forecast growth rates taken from Figure 7 of Experian Retail Planner Briefing Note 20.

Table 8b: Total comparison goods expenditure available (excluding SFT)

		Comparison expenditure (£m)							
Zones	2023	2026	2031	2036	2023-2036				
Zone 1	£282.6	£290.8	£336.2	£392.9	39.0%				
Zone 2	£488.2	£499.5	£574.2	£668.6	37.0%				
Zone 3	£1,211.6	£1,237.5	£1,420.8	£1,644.6	35.7%				
Zone 4	£124.2	£127.6	£147.1	£171.4	38.0%				
Zone 5	£179.1	£183.6	£211.6	£245.9	37.3%				
Total Study Area	£2,285.7	£2,339.0	£2,689.9	£3,123.4	36.7%				

Notes:

a. Figures derived from multiplying per capita expenditure with population within each zone using data provided at Table 8a

Nexus Planning

2020 Prices

Table 8c: Comparison goods expenditure per capita (excluding SFT) - For Each Zone, split between comparison goods categories

Year	Clothing & Footwear	Furniture	DIY	Electrical	Small Household	Small Media (Books/ CDs/ DVDs)	Chemist	Recreational	Total
2023	£500.4	£217.9	£171.0	£305.7	£426.7	£217.5	£119.1	£327.4	£2,285.7
2026	£512.0	£223.1	£175.0	£312.9	£436.6	£222.5	£121.9	£335.1	£2,339.0
2031	£588.7	£256.6	£201.3	£359.9	£502.0	£255.9	£140.1	£385.4	£2,689.9
2036	£683.5	£298.0	£233.7	£417.9	£582.9	£297.1	£162.7	£447.5	£3,123.4

2023	Clothing & Footwear	Furniture	DIY	Electrical	Small Household	Small Media (Books/ CDs/ DVDs)	Chemist	Recreational	Total
Zone 1	£57.7	£27.8	£21.7	£40.1	£50.7	£26.3	£15.1	£43.2	£282.6
Zone 2	£101.1	£49.3	£38.1	£67.7	£87.9	£45.2	£25.3	£73.6	£488.2
Zone 3	£281.7	£107.8	£85.0	£157.1	£234.5	£117.5	£61.2	£166.8	£1,211.6
Zone 4	£23.0	£13.3	£11.3	£17.6	£20.8	£11.2	£7.2	£19.8	£124.2
Zone 5	£37.0	£19.6	£15.0	£23.2	£32.8	£17.2	£10.2	£24.1	£179.1
Total Study Area	£500.4	£217.9	£171.0	£305.7	£426.7	£217.5	£119.1	£327.4	£2,285.7

2026	Clothing & Footwear	Furniture	DIY	Electrical	Small Household	Small Media (Books/ CDs/ DVDs)	Chemist	Recreational	Total
Zone 1	£59.3	£28.6	£22.3	£41.3	£52.2	£27.1	£15.6	£44.4	£290.8
Zone 2	£103.4	£50.5	£39.0	£69.3	£89.9	£46.2	£25.9	£75.3	£499.5
Zone 3	£287.7	£110.2	£86.8	£160.4	£239.5	£120.0	£62.5	£170.4	£1,237.5
Zone 4	£23.7	£13.7	£11.6	£18.1	£21.3	£11.5	£7.4	£20.3	£127.6
Zone 5	£37.9	£20.1	£15.4	£23.8	£33.6	£17.6	£10.5	£24.7	£183.6
Total Study Area	£512.0	£223.1	£175.0	£312.9	£436.6	£222.5	£121.9	£335.1	£2,339.0

2031	Clothing & Footwear	Furniture	DIY	Electrical	Small Household	Small Media (Books/ CDs/ DVDs)	Chemist	Recreational	Total
Zone 1	£68.6	£33.1	£25.8	£47.8	£60.3	£31.3	£18.0	£51.3	£336.2
Zone 2	£118.9	£58.0	£44.8	£79.6	£103.4	£53.2	£29.8	£86.6	£574.2
Zone 3	£330.3	£126.5	£99.7	£184.2	£275.0	£137.8	£71.7	£195.6	£1,420.8
Zone 4	£27.3	£15.8	£13.3	£20.8	£24.6	£13.3	£8.6	£23.4	£147.1
Zone 5	£43.7	£23.2	£17.7	£27.4	£38.8	£20.3	£12.1	£28.5	£211.6
Total Study Area	£588.7	£256.6	£201.3	£359.9	£502.0	£255.9	£140.1	£385.4	£2,689.9

2036	Clothing & Footwear	Furniture	DIY	Electrical	Small Household	Small Media (Books/ CDs/ DVDs)	Chemist	Recreational	Total
Zone 1	£80.2	£38.7	£30.1	£55.8	£70.5	£36.6	£21.0	£60.0	£392.9
Zone 2	£138.4	£67.5	£52.2	£92.7	£120.4	£61.9	£34.7	£100.8	£668.6
Zone 3	£382.3	£146.4	£115.4	£213.2	£318.4	£159.5	£83.0	£226.4	£1,644.6
Zone 4	£31.8	£18.4	£15.5	£24.3	£28.7	£15.5	£10.0	£27.3	£171.4
Zone 5	£50.8	£27.0	£20.6	£31.9	£45.0	£23.6	£14.0	£33.1	£245.9
Total Study Area	£683.5	£298.0	£233.7	£417.9	£582.9	£297.1	£162.7	£447.5	£3,123.4

Notes:a. Zones are based on Postcode georgraphy as shown on the plan at Appendix A

b. Expenditure figures for each category are derived from Experian MMG3 data (2021 report) at 2020 - the 2020 figures are then projected to the assessment years using "Ex. SFT adjusted for sales via stores' forecast growth rates taken from Figure 7 of Experian Retail Planner Briefing Note 20.

Vale of Glamorgan - Retail and Leisure Needs AssessmentNexus Planning

Table 9a: Clothing & footwear goods Shopping Patterns (%)

Destination	Total	Inner Study Area (Zones 1, 4 and 5) (%)	Outer Study Area (Zones 2 and 3) (%)	Zone 1	Zone 2	Zone 3	Zone 4	Zone 5
Vale of Glamorgan	20.6%	48.6%	12.0%	53.9%	7.5%	13.7%	33.4%	49.7%
In Centre	4.9%	19.4%	0.4%	25.2%	1.6%	0.0%	10.7%	15.6%
Barry Holton Road	2.1%	8.8%	0.0%	17.0%	0.0%	0.0%	0.7%	1.0%
Cowbridge	1.4%	4.6%	0.4%	6.4%	1.6%	0.0%	7.7%	0.0%
Llantwit Major	0.1%	0.5%	0.0%	0.0%	0.0%	0.0%	2.4%	0.0%
Penarth	1.3%	5.5%	0.0%	1.8%	0.0%	0.0%	0.0%	14.6%
Local Centres	0.0%	0.0%	0.0%	0.0%	0.0%	0.0%	0.0%	0.0%
LC Cornerswell Road Penarth	0.0%	0.0%	0.0%	0.0%	0.0%	0.0%	0.0%	0.0%
LC Dinas Powys Village	0.0%	0.0%	0.0%	0.0%	0.0%	0.0%	0.0%	0.0%
LC Fontygary Road Rhoose	0.0%	0.0%	0.0%	0.0%	0.0%	0.0%	0.0%	0.0%
LC Main Street Cadoxton	0.0%	0.0%	0.0%	0.0%	0.0%	0.0%	0.0%	0.0%
LC Park Crescent Barry	0.0%	0.0%	0.0%	0.0%	0.0%	0.0%	0.0%	0.0%
LC The Square St Athan	0.0%	0.0%	0.0%	0.0%	0.0%	0.0%	0.0%	0.0%
Out of Centre	15.7%	29.2%	11.6%	28.6%	5.9%	13.7%	22.7%	34.0%
Culverhouse Cross	14.9%	25.5%	11.6%	23.4%	5.9%	13.7%	17.1%	34.0%
OoC - Barry Waterfront Retail Park	0.3%	1.2%	0.0%	2.5%	0.0%	0.0%	0.0%	0.0%
OoC - Barry Ty Verlon Industrial Estate	0.0%	0.0%	0.0%	0.0%	0.0%	0.0%	0.0%	0.0%
OoC - Barry Briscombe Retail Park	0.0%	0.0%	0.0%	0.0%	0.0%	0.0%	0.0%	0.0%
OoC - Barry Other	0.5%	2.2%	0.0%	2.7%	0.0%	0.0%	4.4%	0.0%
OoC - Penarth	0.0%	0.0%	0.0%	0.0%	0.0%	0.0%	0.0%	0.0%
OoC - Other	0.1%	0.2%	0.0%	0.0%	0.0%	0.0%	1.2%	0.0%
Outside of VoG	79.4%	51.4%	88.0%	46.1%	92.5%	86.3%	66.6%	50.3%
Bridgend	11.9%	9.1%	12.8%	3.4%	37.4%	4.0%	28.2%	6.1%
Caerphilly	1.1%	0.0%	1.5%	0.0%	0.0%	2.0%	0.0%	0.0%
Cardiff	45.1%	38.4%	47.2%	36.1%	22.9%	55.9%	36.4%	43.1%
Culverhouse Cross (North Side - Cardiff)	0.0%	0.0%	0.0%	0.0%	0.0%	0.0%	0.0%	0.0%
Pontyclun / Talbot Green	16.1%	0.1%	21.0%	0.0%	24.7%	19.7%	0.7%	0.0%
Pontypridd	1.6%	0.0%	2.1%	0.0%	0.0%	2.9%	0.0%	0.0%
Outside of VoG - Other	3.5%	3.9%	3.4%	6.6%	7.6%	2.0%	1.3%	1.2%
TOTAL	100.0%	100.0%	100.0%	100.0%	100.0%	100.0%	100.0%	100.0%

Note: Figures may not add up due to rounding

Table 9b: Clothing & footwear goods Shopping Expenditure (£m at 2023)

2020 Prices

Destination	Total	Inner Study Area (Zones 1, 4 and 5) (£m)	Outer Study Area (Zones 2 and 3) (£m)	Zone 1	Zone 2	Zone 3	Zone 4	Zone 5
Vale of Glamorgan	£103.2	£57.1	£46.1	£31.1	£7.6	£38.5	£7.7	£18.4
In Centre	£24.4	£22.8	£1.6	£14.6	£1.6	£0.0	£2.5	£5.8
Barry Holton Road	£10.4	£10.4	£0.0	£9.8	£0.0	£0.0	£0.2	£0.4
Cowbridge	£7.1	£5.5	£1.6	£3.7	£1.6	£0.0	£1.8	£0.0
Llantwit Major	£0.5	£0.5	£0.0	£0.0	£0.0	£0.0	£0.5	£0.0
Penarth	£6.5	£6.5	£0.0	£1.0	£0.0	£0.0	£0.0	£5.4
Local Centres	£0.0	£0.0	£0.0	£0.0	£0.0	£0.0	£0.0	£0.0
LC Cornerswell Road Penarth	£0.0	£0.0	£0.0	£0.0	£0.0	£0.0	£0.0	£0.0
LC Dinas Powys Village	£0.0	£0.0	£0.0	£0.0	£0.0	£0.0	£0.0	£0.0
LC Fontygary Road Rhoose	£0.0	£0.0	£0.0	£0.0	£0.0	£0.0	£0.0	£0.0
LC Main Street Cadoxton	£0.0	£0.0	£0.0	£0.0	£0.0	£0.0	£0.0	£0.0
LC Park Crescent Barry	£0.0	£0.0	£0.0	£0.0	£0.0	£0.0	£0.0	£0.0
LC The Square St Athan	£0.0	£0.0	£0.0	£0.0	£0.0	£0.0	£0.0	£0.0
Out of Centre	£78.8	£34.3	£44.5	£16.5	£6.0	£38.5	£5.2	£12.6
Culverhouse Cross	£74.5	£30.0	£44.5	£13.5	£6.0	£38.5	£3.9	£12.6
OoC - Barry Waterfront Retail Park	£1.4	£1.4	£0.0	£1.4	£0.0	£0.0	£0.0	£0.0
OoC - Barry Ty Verlon Industrial Estate	£0.0	£0.0	£0.0	£0.0	£0.0	£0.0	£0.0	£0.0
OoC - Barry Briscombe Retail Park	£0.0	£0.0	£0.0	£0.0	£0.0	£0.0	£0.0	£0.0
OoC - Barry Other	£2.6	£2.6	£0.0	£1.6	£0.0	£0.0	£1.0	£0.0
OoC - Penarth	£0.0	£0.0	£0.0	£0.0	£0.0	£0.0	£0.0	£0.0
OoC - Other	£0.3	£0.3	£0.0	£0.0	£0.0	£0.0	£0.3	£0.0
Outside of VoG	£397.2	£60.5	£336.7	£26.6	£93.5	£243.2	£15.3	£18.6
Bridgend	£59.6	£10.7	£48.9	£2.0	£37.8	£11.1	£6.5	£2.3
Caerphilly	£5.6	£0.0	£5.6	£0.0	£0.0	£5.6	£0.0	£0.0
Cardiff	£225.7	£45.1	£180.6	£20.8	£23.1	£157.5	£8.4	£15.9
Culverhouse Cross (North Side - Cardiff)	£0.0	£0.0	£0.0	£0.0	£0.0	£0.0	£0.0	£0.0
Pontyclun / Talbot Green	£80.5	£0.2	£80.3	£0.0	£24.9	£55.4	£0.2	£0.0
Pontypridd	£8.1	£0.0	£8.1	£0.0	£0.0	£8.1	£0.0	£0.0
Outside of VoG - Other	£17.7	£4.5	£13.2	£3.8	£7.6	£5.6	£0.3	£0.4
TOTAL	£500.4	£117.7	£382.8	£57.7	£101.1	£281.7	£23.0	£37.0

Table 10a: Furniture goods Shopping Patterns (%)

Destination	Total	Inner Study Area (Zones 1, 4 and 5) (%)	Outer Study Area (Zones 2 and 3) (%)	Zone 1	Zone 2	Zone 3	Zone 4	Zone 5
Vale of Glamorgan	18.7%	29.4%	14.6%	31.6%	10.1%	16.7%	26.1%	28.6%
In Centre	5.8%	15.8%	1.9%	17.3%	1.9%	1.9%	14.6%	14.6%
Barry Holton Road	2.4%	8.7%	0.0%	15.1%	0.0%	0.0%	7.0%	0.7%
Cowbridge	0.2%	0.8%	0.0%	0.0%	0.0%	0.0%	3.5%	0.0%
Llantwit Major	1.2%	0.9%	1.3%	0.0%	1.9%	1.0%	4.2%	0.0%
Penarth	2.0%	5.5%	0.7%	2.2%	0.0%	1.0%	0.0%	13.9%
Local Centres	0.0%	0.0%	0.0%	0.0%	0.0%	0.0%	0.0%	0.0%
LC Cornerswell Road Penarth	0.0%	0.0%	0.0%	0.0%	0.0%	0.0%	0.0%	0.0%
LC Dinas Powys Village	0.0%	0.0%	0.0%	0.0%	0.0%	0.0%	0.0%	0.0%
LC Fontygary Road Rhoose	0.0%	0.0%	0.0%	0.0%	0.0%	0.0%	0.0%	0.0%
LC Main Street Cadoxton	0.0%	0.0%	0.0%	0.0%	0.0%	0.0%	0.0%	0.0%
LC Park Crescent Barry	0.0%	0.0%	0.0%	0.0%	0.0%	0.0%	0.0%	0.0%
LC The Square St Athan	0.0%	0.0%	0.0%	0.0%	0.0%	0.0%	0.0%	0.0%
Out of Centre	13.0%	13.6%	12.7%	14.3%	8.2%	14.8%	11.4%	14.0%
Culverhouse Cross	11.0%	9.7%	11.6%	9.8%	8.2%	13.1%	9.8%	9.4%
OoC - Barry Waterfront Retail Park	0.5%	1.6%	0.0%	0.8%	0.0%	0.0%	0.0%	4.0%
OoC - Barry Ty Verlon Industrial Estate	0.1%	0.4%	0.0%	0.8%	0.0%	0.0%	0.0%	0.0%
OoC - Barry Briscombe Retail Park	0.0%	0.0%	0.0%	0.0%	0.0%	0.0%	0.0%	0.0%
OoC - Barry Other	0.0%	0.0%	0.0%	0.0%	0.0%	0.0%	0.0%	0.0%
OoC - Penarth	0.0%	0.0%	0.0%	0.0%	0.0%	0.0%	0.0%	0.0%
OoC - Other	1.4%	1.9%	1.1%	2.9%	0.0%	1.7%	1.6%	0.7%
Outside of VoG	81.3%	70.6%	85.4%	68.4%	89.9%	83.3%	74.0%	71.4%
Bridgend	9.4%	5.0%	11.1%	1.6%	35.5%	0.0%	19.5%	0.0%
Caerphilly	6.2%	1.9%	7.9%	4.1%	3.8%	9.8%	0.0%	0.0%
Cardiff	36.4%	36.4%	36.4%	32.4%	1.1%	52.5%	28.2%	47.6%
Culverhouse Cross (North Side - Cardiff)	0.6%	2.0%	0.0%	4.3%	0.0%	0.0%	0.0%	0.0%
Pontyclun / Talbot Green	15.0%	15.3%	14.9%	12.0%	20.5%	12.4%	20.9%	16.1%
Pontypridd	1.5%	2.1%	1.3%	4.1%	0.0%	1.9%	0.9%	0.0%
Outside of VoG - Other	12.1%	8.0%	13.7%	9.8%	29.0%	6.7%	4.4%	7.8%
TOTAL	100.0%	100.0%	100.0%	100.0%	100.0%	100.0%	100.0%	100.0%

Note: Figures may not add up due to rounding

Table 10b: Furniture goods Shopping Expenditure (£m at 2023)

2020 Prices

Destination	Total	Inner Study Area (Zones 1, 4 and 5) (£m)	Outer Study Area (Zones 2 and 3) (%£m)	Zone 1	Zone 2	Zone 3	Zone 4	Zone 5
Vale of Glamorgan	£40.9	£17.9	£23.0	£8.8	£5.0	£18.0	£3.5	£5.6
In Centre	£12.6	£9.6	£3.0	£4.8	£0.9	£2.1	£2.0	£2.9
Barry Holton Road	£5.3	£5.3	£0.0	£4.2	£0.0	£0.0	£0.9	£0.1
Cowbridge	£0.5	£0.5	£0.0	£0.0	£0.0	£0.0	£0.5	£0.0
Llantwit Major	£2.5	£0.6	£2.0	£0.0	£0.9	£1.0	£0.6	£0.0
Penarth	£4.4	£3.3	£1.0	£0.6	£0.0	£1.0	£0.0	£2.7
Local Centres	£0.0	£0.0	£0.0	£0.0	£0.0	£0.0	£0.0	£0.0
LC Cornerswell Road Penarth	£0.0	£0.0	£0.0	£0.0	£0.0	£0.0	£0.0	£0.0
LC Dinas Powys Village	£0.0	£0.0	£0.0	£0.0	£0.0	£0.0	£0.0	£0.0
LC Fontygary Road Rhoose	£0.0	£0.0	£0.0	£0.0	£0.0	£0.0	£0.0	£0.0
LC Main Street Cadoxton	£0.0	£0.0	£0.0	£0.0	£0.0	£0.0	£0.0	£0.0
LC Park Crescent Barry	£0.0	£0.0	£0.0	£0.0	£0.0	£0.0	£0.0	£0.0
LC The Square St Athan	£0.0	£0.0	£0.0	£0.0	£0.0	£0.0	£0.0	£0.0
Out of Centre	£28.2	£8.3	£20.0	£4.0	£4.0	£15.9	£1.5	£2.8
Culverhouse Cross	£24.1	£5.9	£18.2	£2.7	£4.0	£14.2	£1.3	£1.8
OoC - Barry Waterfront Retail Park	£1.0	£1.0	£0.0	£0.2	£0.0	£0.0	£0.0	£0.8
OoC - Barry Ty Verlon Industrial Estate	£0.2	£0.2	£0.0	£0.2	£0.0	£0.0	£0.0	£0.0
OoC - Barry Briscombe Retail Park	£0.0	£0.0	£0.0	£0.0	£0.0	£0.0	£0.0	£0.0
OoC - Barry Other	£0.0	£0.0	£0.0	£0.0	£0.0	£0.0	£0.0	£0.0
OoC - Penarth	£0.0	£0.0	£0.0	£0.0	£0.0	£0.0	£0.0	£0.0
OoC - Other	£3.0	£1.2	£1.8	£0.8	£0.0	£1.8	£0.2	£0.1
Outside of VoG	£177.1	£42.9	£134.2	£19.0	£44.3	£89.8	£9.9	£14.0
Bridgend	£20.5	£3.0	£17.5	£0.4	£17.5	£0.0	£2.6	£0.0
Caerphilly	£13.6	£1.2	£12.4	£1.2	£1.9	£10.5	£0.0	£0.0
Cardiff	£79.3	£22.1	£57.2	£9.0	£0.5	£56.7	£3.8	£9.3
Culverhouse Cross (North Side - Cardiff)	£1.2	£1.2	£0.0	£1.2	£0.0	£0.0	£0.0	£0.0
Pontyclun / Talbot Green	£32.8	£9.3	£23.5	£3.3	£10.1	£13.4	£2.8	£3.2
Pontypridd	£3.3	£1.3	£2.1	£1.2	£0.0	£2.1	£0.1	£0.0
Outside of VoG - Other	£26.4	£4.8	£21.5	£2.7	£14.3	£7.2	£0.6	£1.5
TOTAL	£218.0	£60.8	£157.2	£27.8	£49.3	£107.9	£13.3	£19.6

Table 11a: DIY goods Shopping Patterns (%)

Destination	Total	Inner Study Area (Zones 1, 4 and 5) (%)	Outer Study Area (Zones 2 and 3) (%)	Zone 1	Zone 2	Zone 3	Zone 4	Zone 5
Vale of Glamorgan	12.6%	37.4%	2.9%	39.9%	0.9%	3.8%	13.8%	51.6%
In Centre	3.7%	13.2%	0.0%	5.1%	0.0%	0.0%	7.6%	29.0%
Barry Holton Road	1.0%	3.5%	0.0%	5.1%	0.0%	0.0%	0.0%	3.9%
Cowbridge	0.5%	1.6%	0.0%	0.0%	0.0%	0.0%	7.0%	0.0%
Llantwit Major	0.0%	0.1%	0.0%	0.0%	0.0%	0.0%	0.6%	0.0%
Penarth	2.2%	7.8%	0.0%	0.0%	0.0%	0.0%	0.0%	25.1%
Local Centres	0.0%	0.0%	0.0%	0.0%	0.0%	0.0%	0.0%	0.0%
LC Cornerswell Road Penarth	0.0%	0.0%	0.0%	0.0%	0.0%	0.0%	0.0%	0.0%
LC Dinas Powys Village	0.0%	0.0%	0.0%	0.0%	0.0%	0.0%	0.0%	0.0%
LC Fontygary Road Rhoose	0.0%	0.0%	0.0%	0.0%	0.0%	0.0%	0.0%	0.0%
LC Main Street Cadoxton	0.0%	0.0%	0.0%	0.0%	0.0%	0.0%	0.0%	0.0%
LC Park Crescent Barry	0.0%	0.0%	0.0%	0.0%	0.0%	0.0%	0.0%	0.0%
LC The Square St Athan	0.0%	0.0%	0.0%	0.0%	0.0%	0.0%	0.0%	0.0%
Out of Centre	8.9%	24.3%	2.9%	34.8%	0.9%	3.8%	6.2%	22.6%
Culverhouse Cross	1.6%	2.7%	1.2%	2.4%	0.0%	1.8%	2.2%	3.4%
OoC - Barry Waterfront Retail Park	1.4%	4.2%	0.3%	4.1%	0.9%	0.0%	0.0%	7.4%
OoC - Barry Ty Verlon Industrial Estate	3.4%	12.2%	0.0%	21.6%	0.0%	0.0%	2.2%	6.1%
OoC - Barry Briscombe Retail Park	0.0%	0.0%	0.0%	0.0%	0.0%	0.0%	0.0%	0.0%
OoC - Barry Other	0.5%	1.7%	0.0%	3.7%	0.0%	0.0%	0.0%	0.0%
OoC - Penarth	0.1%	0.3%	0.0%	0.0%	0.0%	0.0%	0.0%	1.1%
OoC - Other	1.9%	3.2%	1.4%	3.1%	0.0%	2.0%	1.9%	4.5%
Outside of VoG	87.4%	62.6%	97.1%	60.1%	99.1%	96.2%	86.2%	48.4%
Bridgend	21.3%	10.8%	25.4%	0.0%	72.8%	4.1%	45.9%	0.0%
Caerphilly	6.1%	0.0%	8.5%	0.0%	0.0%	12.4%	0.0%	0.0%
Cardiff	17.3%	3.1%	22.8%	4.8%	0.0%	33.1%	0.6%	2.5%
Culverhouse Cross (North Side - Cardiff)	26.8%	43.0%	20.5%	51.6%	3.2%	28.3%	31.7%	39.3%
Pontyclun / Talbot Green	4.9%	4.7%	5.0%	3.7%	14.6%	0.7%	4.0%	6.6%
Pontypridd	8.2%	0.0%	11.4%	0.0%	1.6%	15.8%	0.0%	0.0%
Outside of VoG - Other	2.8%	0.9%	3.5%	0.0%	6.8%	2.0%	4.0%	0.0%
TOTAL	100.0%	100.0%	100.0%	100.0%	100.0%	100.0%	100.0%	100.0%

Note: Figures may not add up due to rounding

Table 11b: DIY goods Shopping Expenditure (£m at 2023)

2020 Prices

Destination	Total	Inner Study Area (Zones 1, 4 and 5) (£m)	Outer Study Area (Zones 2 and 3) (%£m)	Zone 1	Zone 2	Zone 3	Zone 4	Zone 5
Vale of Glamorgan	£21.5	£17.9	£3.6	£8.6	£0.3	£3.2	£1.6	£7.7
In Centre	£6.3	£6.3	£0.0	£1.1	£0.0	£0.0	£0.9	£4.3
Barry Holton Road	£1.7	£1.7	£0.0	£1.1	£0.0	£0.0	£0.0	£0.6
Cowbridge	£0.8	£0.8	£0.0	£0.0	£0.0	£0.0	£0.8	£0.0
Llantwit Major	£0.1	£0.1	£0.0	£0.0	£0.0	£0.0	£0.1	£0.0
Penarth	£3.8	£3.8	£0.0	£0.0	£0.0	£0.0	£0.0	£3.8
Local Centres	£0.0	£0.0	£0.0	£0.0	£0.0	£0.0	£0.0	£0.0
LC Cornerswell Road Penarth	£0.0	£0.0	£0.0	£0.0	£0.0	£0.0	£0.0	£0.0
LC Dinas Powys Village	£0.0	£0.0	£0.0	£0.0	£0.0	£0.0	£0.0	£0.0
LC Fontygary Road Rhoose	£0.0	£0.0	£0.0	£0.0	£0.0	£0.0	£0.0	£0.0
LC Main Street Cadoxton	£0.0	£0.0	£0.0	£0.0	£0.0	£0.0	£0.0	£0.0
LC Park Crescent Barry	£0.0	£0.0	£0.0	£0.0	£0.0	£0.0	£0.0	£0.0
LC The Square St Athan	£0.0	£0.0	£0.0	£0.0	£0.0	£0.0	£0.0	£0.0
Out of Centre	£15.2	£11.6	£3.6	£7.5	£0.3	£3.2	£0.7	£3.4
Culverhouse Cross	£2.8	£1.3	£1.5	£0.5	£0.0	£1.5	£0.2	£0.5
OoC - Barry Waterfront Retail Park	£2.3	£2.0	£0.3	£0.9	£0.3	£0.0	£0.0	£1.1
OoC - Barry Ty Verlon Industrial Estate	£5.8	£5.8	£0.0	£4.7	£0.0	£0.0	£0.2	£0.9
OoC - Barry Briscombe Retail Park	£0.0	£0.0	£0.0	£0.0	£0.0	£0.0	£0.0	£0.0
OoC - Barry Other	£0.8	£0.8	£0.0	£0.8	£0.0	£0.0	£0.0	£0.0
OoC - Penarth	£0.2	£0.2	£0.0	£0.0	£0.0	£0.0	£0.0	£0.2
OoC - Other	£3.2	£1.6	£1.7	£0.7	£0.0	£1.7	£0.2	£0.7
Outside of VoG	£149.5	£30.0	£119.5	£13.0	£37.7	£81.8	£9.7	£7.3
Bridgend	£36.4	£5.2	£31.2	£0.0	£27.7	£3.5	£5.2	£0.0
Caerphilly	£10.5	£0.0	£10.5	£0.0	£0.0	£10.5	£0.0	£0.0
Cardiff	£29.6	£1.5	£28.1	£1.0	£0.0	£28.1	£0.1	£0.4
Culverhouse Cross (North Side - Cardiff)	£45.9	£20.6	£25.2	£11.2	£1.2	£24.0	£3.6	£5.9
Pontyclun / Talbot Green	£8.4	£2.3	£6.1	£0.8	£5.6	£0.6	£0.5	£1.0
Pontypridd	£14.0	£0.0	£14.0	£0.0	£0.6	£13.4	£0.0	£0.0
Outside of VoG - Other	£4.7	£0.5	£4.3	£0.0	£2.6	£1.7	£0.5	£0.0
TOTAL	£171.0	£47.9	£123.1	£21.7	£38.1	£85.0	£11.3	£15.0

Table 12a: Electrical goods Shopping Patterns (%)

Destination	Total	Inner Study Area (Zones 1, 4 and 5) (%)	Outer Study Area (Zones 2 and 3) (%)	Zone 1	Zone 2	Zone 3	Zone 4	Zone 5
Vale of Glamorgan	23.1%	62.7%	8.9%	79.2%	6.1%	10.0%	28.1%	60.4%
In Centre	3.2%	12.1%	0.0%	17.0%	0.0%	0.0%	5.5%	8.8%
Barry Holton Road	1.7%	6.5%	0.0%	11.0%	0.0%	0.0%	0.0%	3.6%
Cowbridge	0.0%	0.0%	0.0%	0.0%	0.0%	0.0%	0.0%	0.0%
Llantwit Major	0.3%	1.2%	0.0%	0.0%	0.0%	0.0%	5.5%	0.0%
Penarth	1.2%	4.4%	0.0%	5.9%	0.0%	0.0%	0.0%	5.1%
Local Centres	0.0%	0.0%	0.0%	0.0%	0.0%	0.0%	0.0%	0.0%
LC Cornerswell Road Penarth	0.0%	0.0%	0.0%	0.0%	0.0%	0.0%	0.0%	0.0%
LC Dinas Powys Village	0.0%	0.0%	0.0%	0.0%	0.0%	0.0%	0.0%	0.0%
LC Fontygary Road Rhoose	0.0%	0.0%	0.0%	0.0%	0.0%	0.0%	0.0%	0.0%
LC Main Street Cadoxton	0.0%	0.0%	0.0%	0.0%	0.0%	0.0%	0.0%	0.0%
LC Park Crescent Barry	0.0%	0.0%	0.0%	0.0%	0.0%	0.0%	0.0%	0.0%
LC The Square St Athan	0.0%	0.0%	0.0%	0.0%	0.0%	0.0%	0.0%	0.0%
Out of Centre	19.9%	50.6%	8.9%	62.3%	6.1%	10.0%	22.7%	51.7%
Culverhouse Cross	16.3%	37.0%	8.9%	37.7%	6.1%	10.0%	17.2%	50.7%
OoC - Barry Waterfront Retail Park	1.6%	5.9%	0.0%	10.8%	0.0%	0.0%	1.2%	1.0%
OoC - Barry Ty Verlon Industrial Estate	0.5%	1.9%	0.0%	3.8%	0.0%	0.0%	0.0%	0.0%
OoC - Barry Briscombe Retail Park	0.1%	0.5%	0.0%	1.1%	0.0%	0.0%	0.0%	0.0%
OoC - Barry Other	1.4%	5.3%	0.0%	8.9%	0.0%	0.0%	4.2%	0.0%
OoC - Penarth	0.0%	0.0%	0.0%	0.0%	0.0%	0.0%	0.0%	0.0%
OoC - Other	0.0%	0.0%	0.0%	0.0%	0.0%	0.0%	0.0%	0.0%
Outside of VoG	76.9%	37.3%	91.1%	20.8%	93.9%	90.0%	71.9%	39.6%
Bridgend	19.6%	12.3%	22.3%	5.9%	62.9%	4.8%	42.9%	0.0%
Caerphilly	3.4%	0.0%	4.6%	0.0%	0.0%	6.6%	0.0%	0.0%
Cardiff	38.6%	20.4%	45.1%	8.9%	10.5%	60.1%	21.1%	39.6%
Culverhouse Cross (North Side - Cardiff)	0.0%	0.0%	0.0%	0.0%	0.0%	0.0%	0.0%	0.0%
Pontyclun / Talbot Green	6.3%	1.7%	8.0%	0.0%	14.9%	5.0%	7.9%	0.0%
Pontypridd	7.4%	0.0%	10.1%	0.0%	2.3%	13.5%	0.0%	0.0%
Outside of VoG - Other	1.5%	2.9%	1.0%	5.9%	3.2%	0.0%	0.0%	0.0%
TOTAL	100.0%	100.0%	100.0%	100.0%	100.0%	100.0%	100.0%	100.0%

Note: Figures may not add up due to rounding

Table 12b: Electrical goods Shopping Expenditure (£m at 2023)

2020 Prices

Destination	Total	Inner Study Area (Zones 1, 4 and 5) (£m)	Outer Study Area (Zones 2 and 3) (%£m)	Zone 1	Zone 2	Zone 3	Zone 4	Zone 5
Vale of Glamorgan	£70.7	£50.8	£19.9	£31.8	£4.2	£15.7	£5.0	£14.0
In Centre	£9.8	£9.8	£0.0	£6.8	£0.0	£0.0	£1.0	£2.0
Barry Holton Road	£5.3	£5.3	£0.0	£4.4	£0.0	£0.0	£0.0	£0.8
Cowbridge	£0.0	£0.0	£0.0	£0.0	£0.0	£0.0	£0.0	£0.0
Llantwit Major	£1.0	£1.0	£0.0	£0.0	£0.0	£0.0	£1.0	£0.0
Penarth	£3.6	£3.6	£0.0	£2.4	£0.0	£0.0	£0.0	£1.2
Local Centres	£0.0	£0.0	£0.0	£0.0	£0.0	£0.0	£0.0	£0.0
LC Cornerswell Road Penarth	£0.0	£0.0	£0.0	£0.0	£0.0	£0.0	£0.0	£0.0
LC Dinas Powys Village	£0.0	£0.0	£0.0	£0.0	£0.0	£0.0	£0.0	£0.0
LC Fontygary Road Rhoose	£0.0	£0.0	£0.0	£0.0	£0.0	£0.0	£0.0	£0.0
LC Main Street Cadoxton	£0.0	£0.0	£0.0	£0.0	£0.0	£0.0	£0.0	£0.0
LC Park Crescent Barry	£0.0	£0.0	£0.0	£0.0	£0.0	£0.0	£0.0	£0.0
LC The Square St Athan	£0.0	£0.0	£0.0	£0.0	£0.0	£0.0	£0.0	£0.0
Out of Centre	£60.9	£41.0	£19.9	£25.0	£4.2	£15.7	£4.0	£12.0
Culverhouse Cross	£49.9	£30.0	£19.9	£15.1	£4.2	£15.7	£3.0	£11.8
OoC - Barry Waterfront Retail Park	£4.8	£4.8	£0.0	£4.3	£0.0	£0.0	£0.2	£0.2
OoC - Barry Ty Verlon Industrial Estate	£1.5	£1.5	£0.0	£1.5	£0.0	£0.0	£0.0	£0.0
OoC - Barry Briscombe Retail Park	£0.4	£0.4	£0.0	£0.4	£0.0	£0.0	£0.0	£0.0
OoC - Barry Other	£4.3	£4.3	£0.0	£3.6	£0.0	£0.0	£0.7	£0.0
OoC - Penarth	£0.0	£0.0	£0.0	£0.0	£0.0	£0.0	£0.0	£0.0
OoC - Other	£0.0	£0.0	£0.0	£0.0	£0.0	£0.0	£0.0	£0.0
Outside of VoG	£235.0	£30.2	£204.9	£8.3	£63.5	£141.3	£12.6	£9.2
Bridgend	£60.0	£9.9	£50.1	£2.4	£42.6	£7.5	£7.5	£0.0
Caerphilly	£10.4	£0.0	£10.4	£0.0	£0.0	£10.4	£0.0	£0.0
Cardiff	£118.0	£16.5	£101.5	£3.6	£7.1	£94.3	£3.7	£9.2
Culverhouse Cross (North Side - Cardiff)	£0.0	£0.0	£0.0	£0.0	£0.0	£0.0	£0.0	£0.0
Pontyclun / Talbot Green	£19.4	£1.4	£18.0	£0.0	£10.1	£7.9	£1.4	£0.0
Pontypridd	£22.7	£0.0	£22.7	£0.0	£1.6	£21.1	£0.0	£0.0
Outside of VoG - Other	£4.6	£2.4	£2.2	£2.4	£2.2	£0.0	£0.0	£0.0
TOTAL	£305.8	£81.0	£224.8	£40.1	£67.7	£157.1	£17.6	£23.2

Table 13a: Small household goods Shopping Patterns (%)

Destination	Total	Inner Study Area (Zones 1, 4 and 5) (%)	Outer Study Area (Zones 2 and 3) (%)	Zone 1	Zone 2	Zone 3	Zone 4	Zone 5
Vale of Glamorgan	20.0%	58.0%	7.7%	61.8%	1.3%	10.1%	46.0%	59.7%
In Centre	4.4%	16.0%	0.6%	14.7%	0.0%	0.8%	26.6%	11.4%
Barry Holton Road	1.3%	5.2%	0.0%	7.5%	0.0%	0.0%	6.6%	0.9%
Cowbridge	1.0%	4.0%	0.0%	1.8%	0.0%	0.0%	15.9%	0.0%
Llantwit Major	0.5%	0.0%	0.6%	0.0%	0.0%	0.8%	0.0%	0.0%
Penarth	1.7%	6.8%	0.0%	5.4%	0.0%	0.0%	4.1%	10.5%
Local Centres	0.0%	0.0%	0.0%	0.0%	0.0%	0.0%	0.0%	0.0%
LC Cornerswell Road Penarth	0.0%	0.0%	0.0%	0.0%	0.0%	0.0%	0.0%	0.0%
LC Dinas Powys Village	0.0%	0.0%	0.0%	0.0%	0.0%	0.0%	0.0%	0.0%
LC Fontygary Road Rhoose	0.0%	0.0%	0.0%	0.0%	0.0%	0.0%	0.0%	0.0%
LC Main Street Cadoxton	0.0%	0.0%	0.0%	0.0%	0.0%	0.0%	0.0%	0.0%
LC Park Crescent Barry	0.0%	0.0%	0.0%	0.0%	0.0%	0.0%	0.0%	0.0%
LC The Square St Athan	0.0%	0.0%	0.0%	0.0%	0.0%	0.0%	0.0%	0.0%
Out of Centre	15.6%	42.0%	7.1%	47.2%	1.3%	9.2%	19.4%	48.3%
Culverhouse Cross	11.5%	25.2%	7.1%	16.4%	1.3%	9.2%	10.2%	48.3%
OoC - Barry Waterfront Retail Park	0.1%	0.5%	0.0%	1.0%	0.0%	0.0%	0.0%	0.0%
OoC - Barry Ty Verlon Industrial Estate	0.6%	2.6%	0.0%	5.4%	0.0%	0.0%	0.0%	0.0%
OoC - Barry Briscombe Retail Park	0.0%	0.0%	0.0%	0.0%	0.0%	0.0%	0.0%	0.0%
OoC - Barry Other	3.2%	12.9%	0.0%	23.3%	0.0%	0.0%	7.9%	0.0%
OoC - Penarth	0.0%	0.0%	0.0%	0.0%	0.0%	0.0%	0.0%	0.0%
OoC - Other	0.2%	0.8%	0.0%	1.0%	0.0%	0.0%	1.3%	0.0%
Outside of VoG	80.0%	42.0%	92.3%	38.2%	98.7%	89.9%	54.0%	40.3%
Bridgend	10.9%	8.1%	11.8%	6.4%	43.4%	0.0%	25.3%	0.0%
Caerphilly	2.1%	0.0%	2.8%	0.0%	0.0%	3.8%	0.0%	0.0%
Cardiff	48.6%	28.7%	55.1%	25.1%	20.9%	67.9%	20.7%	39.5%
Culverhouse Cross (North Side - Cardiff)	0.0%	0.0%	0.0%	0.0%	0.0%	0.0%	0.0%	0.0%
Pontyclun / Talbot Green	8.3%	4.3%	9.6%	6.7%	20.2%	5.7%	4.0%	0.9%
Pontypridd	4.4%	0.0%	5.8%	0.0%	0.0%	8.0%	0.0%	0.0%
Outside of VoG - Other	5.7%	0.8%	7.3%	0.0%	14.3%	4.6%	4.1%	0.0%
TOTAL	100.0%	100.0%	100.0%	100.0%	100.0%	100.0%	100.0%	100.0%

Note: Figures may not add up due to rounding

Table 13b: Small household goods Shopping Expenditure (£m at 2023)

2020 Prices

Destination	Total	Inner Study Area (Zones 1, 4 and 5) (£m)	Outer Study Area (Zones 2 and 3) (%£m)	Zone 1	Zone 2	Zone 3	Zone 4	Zone 5
Vale of Glamorgan	£85.2	£60.5	£24.8	£31.4	£1.2	£23.6	£9.5	£19.6
In Centre	£18.7	£16.7	£2.0	£7.4	£0.0	£2.0	£5.5	£3.7
Barry Holton Road	£5.4	£5.4	£0.0	£3.8	£0.0	£0.0	£1.4	£0.3
Cowbridge	£4.2	£4.2	£0.0	£0.9	£0.0	£0.0	£3.3	£0.0
Llantwit Major	£2.0	£0.0	£2.0	£0.0	£0.0	£2.0	£0.0	£0.0
Penarth	£7.0	£7.0	£0.0	£2.7	£0.0	£0.0	£0.9	£3.5
Local Centres	£0.0	£0.0	£0.0	£0.0	£0.0	£0.0	£0.0	£0.0
LC Cornerswell Road Penarth	£0.0	£0.0	£0.0	£0.0	£0.0	£0.0	£0.0	£0.0
LC Dinas Powys Village	£0.0	£0.0	£0.0	£0.0	£0.0	£0.0	£0.0	£0.0
LC Fontygary Road Rhoose	£0.0	£0.0	£0.0	£0.0	£0.0	£0.0	£0.0	£0.0
LC Main Street Cadoxton	£0.0	£0.0	£0.0	£0.0	£0.0	£0.0	£0.0	£0.0
LC Park Crescent Barry	£0.0	£0.0	£0.0	£0.0	£0.0	£0.0	£0.0	£0.0
LC The Square St Athan	£0.0	£0.0	£0.0	£0.0	£0.0	£0.0	£0.0	£0.0
Out of Centre	£66.6	£43.8	£22.8	£23.9	£1.2	£21.6	£4.0	£15.8
Culverhouse Cross	£49.0	£26.3	£22.8	£8.3	£1.2	£21.6	£2.1	£15.8
OoC - Barry Waterfront Retail Park	£0.5	£0.5	£0.0	£0.5	£0.0	£0.0	£0.0	£0.0
OoC - Barry Ty Verlon Industrial Estate	£2.7	£2.7	£0.0	£2.7	£0.0	£0.0	£0.0	£0.0
OoC - Barry Briscombe Retail Park	£0.0	£0.0	£0.0	£0.0	£0.0	£0.0	£0.0	£0.0
OoC - Barry Other	£13.5	£13.5	£0.0	£11.8	£0.0	£0.0	£1.6	£0.0
OoC - Penarth	£0.0	£0.0	£0.0	£0.0	£0.0	£0.0	£0.0	£0.0
OoC - Other	£0.8	£0.8	£0.0	£0.5	£0.0	£0.0	£0.3	£0.0
Outside of VoG	£341.5	£43.8	£297.7	£19.3	£86.7	£210.9	£11.2	£13.2
Bridgend	£46.6	£8.5	£38.1	£3.2	£38.1	£0.0	£5.3	£0.0
Caerphilly	£8.9	£0.0	£8.9	£0.0	£0.0	£8.9	£0.0	£0.0
Cardiff	£207.6	£30.0	£177.6	£12.7	£18.3	£159.3	£4.3	£12.9
Culverhouse Cross (North Side - Cardiff)	£0.0	£0.0	£0.0	£0.0	£0.0	£0.0	£0.0	£0.0
Pontyclun / Talbot Green	£35.5	£4.5	£31.0	£3.4	£17.7	£13.3	£0.8	£0.3
Pontypridd	£18.7	£0.0	£18.7	£0.0	£0.0	£18.7	£0.0	£0.0
Outside of VoG - Other	£24.2	£0.9	£23.4	£0.0	£12.6	£10.8	£0.9	£0.0
TOTAL	£426.7	£104.3	£322.4	£50.7	£87.9	£234.5	£20.8	£32.8

Table 14a: Small Media (Books, CDs, DVDs) Shopping Patterns (%)

Destination	Total	Inner Study Area (Zones 1, 4 and 5) (%)	Outer Study Area (Zones 2 and 3) (%)	Zone 1	Zone 2	Zone 3	Zone 4	Zone 5
Vale of Glamorgan	15.6%	57.6%	1.4%	61.3%	2.6%	1.0%	58.5%	51.2%
In Centre	10.6%	38.0%	1.4%	29.2%	2.6%	1.0%	48.0%	44.9%
Barry Holton Road	4.3%	17.2%	0.0%	29.2%	0.0%	0.0%	5.7%	6.4%
Cowbridge	1.9%	5.5%	0.7%	0.0%	2.6%	0.0%	26.8%	0.0%
Llantwit Major	0.7%	3.0%	0.0%	0.0%	0.0%	0.0%	14.5%	0.0%
Penarth	3.5%	11.7%	0.7%	0.0%	0.0%	1.0%	0.0%	37.3%
Local Centres	0.1%	0.6%	0.0%	0.0%	0.0%	0.0%	1.1%	1.2%
LC Cornerswell Road Penarth	0.0%	0.0%	0.0%	0.0%	0.0%	0.0%	0.0%	0.0%
LC Dinas Powys Village	0.1%	0.4%	0.0%	0.0%	0.0%	0.0%	0.0%	1.2%
LC Fontygary Road Rhoose	0.0%	0.0%	0.0%	0.0%	0.0%	0.0%	0.0%	0.0%
LC Main Street Cadoxton	0.0%	0.0%	0.0%	0.0%	0.0%	0.0%	0.0%	0.0%
LC Park Crescent Barry	0.0%	0.0%	0.0%	0.0%	0.0%	0.0%	0.0%	0.0%
LC The Square St Athan	0.1%	0.2%	0.0%	0.0%	0.0%	0.0%	1.1%	0.0%
Out of Centre	4.9%	19.6%	0.0%	32.1%	0.0%	0.0%	10.5%	6.4%
Culverhouse Cross	2.2%	8.7%	0.0%	15.8%	0.0%	0.0%	3.8%	1.2%
OoC - Barry Waterfront Retail Park	0.0%	0.0%	0.0%	0.0%	0.0%	0.0%	0.0%	0.0%
OoC - Barry Ty Verlon Industrial Estate	0.0%	0.0%	0.0%	0.0%	0.0%	0.0%	0.0%	0.0%
OoC - Barry Briscombe Retail Park	0.0%	0.0%	0.0%	0.0%	0.0%	0.0%	0.0%	0.0%
OoC - Barry Other	2.7%	10.6%	0.0%	16.3%	0.0%	0.0%	5.7%	5.2%
OoC - Penarth	0.0%	0.0%	0.0%	0.0%	0.0%	0.0%	0.0%	0.0%
OoC - Other	0.1%	0.2%	0.0%	0.0%	0.0%	0.0%	1.1%	0.0%
Outside of VoG	84.4%	42.4%	98.6%	38.7%	97.4%	99.0%	41.5%	48.8%
Bridgend	10.9%	7.4%	12.0%	3.9%	43.3%	0.0%	27.1%	0.0%
Caerphilly	5.7%	0.0%	7.6%	0.0%	0.0%	10.6%	0.0%	0.0%
Cardiff	52.4%	33.4%	58.8%	34.8%	10.9%	77.2%	8.6%	47.6%
Culverhouse Cross (North Side - Cardiff)	0.0%	0.0%	0.0%	0.0%	0.0%	0.0%	0.0%	0.0%
Pontyclun / Talbot Green	6.4%	0.0%	8.6%	0.0%	28.4%	1.0%	0.0%	0.0%
Pontypridd	5.0%	0.0%	6.7%	0.0%	0.0%	9.3%	0.0%	0.0%
Outside of VoG - Other	4.0%	1.6%	4.8%	0.0%	14.7%	1.0%	5.9%	1.2%
TOTAL	100.0%	100.0%	100.0%	100.0%	100.0%	100.0%	100.0%	100.0%

Note: Figures may not add up due to rounding

Table 14b: Small Media (Books, CDs, DVDs) Shopping Expenditure (£m at 2023)

2020 Prices

Destination	Total	Inner Study Area (Zones 1, 4 and 5) (£m)	Outer Study Area (Zones 2 and 3) (%£m)	Zone 1	Zone 2	Zone 3	Zone 4	Zone 5
Vale of Glamorgan	£33.9	£31.5	£2.3	£16.1	£1.2	£1.2	£6.6	£8.8
In Centre	£23.1	£20.8	£2.3	£7.7	£1.2	£1.2	£5.4	£7.7
Barry Holton Road	£9.4	£9.4	£0.0	£7.7	£0.0	£0.0	£0.6	£1.1
Cowbridge	£4.2	£3.0	£1.2	£0.0	£1.2	£0.0	£3.0	£0.0
Llantwit Major	£1.6	£1.6	£0.0	£0.0	£0.0	£0.0	£1.6	£0.0
Penarth	£7.6	£6.4	£1.2	£0.0	£0.0	£1.2	£0.0	£6.4
Local Centres	£0.3	£0.3	£0.0	£0.0	£0.0	£0.0	£0.1	£0.2
LC Cornerswell Road Penarth	£0.0	£0.0	£0.0	£0.0	£0.0	£0.0	£0.0	£0.0
LC Dinas Powys Village	£0.2	£0.2	£0.0	£0.0	£0.0	£0.0	£0.0	£0.2
LC Fontygary Road Rhoose	£0.0	£0.0	£0.0	£0.0	£0.0	£0.0	£0.0	£0.0
LC Main Street Cadoxton	£0.0	£0.0	£0.0	£0.0	£0.0	£0.0	£0.0	£0.0
LC Park Crescent Barry	£0.0	£0.0	£0.0	£0.0	£0.0	£0.0	£0.0	£0.0
LC The Square St Athan	£0.1	£0.1	£0.0	£0.0	£0.0	£0.0	£0.1	£0.0
Out of Centre	£10.7	£10.7	£0.0	£8.4	£0.0	£0.0	£1.2	£1.1
Culverhouse Cross	£4.8	£4.8	£0.0	£4.2	£0.0	£0.0	£0.4	£0.2
OoC - Barry Waterfront Retail Park	£0.0	£0.0	£0.0	£0.0	£0.0	£0.0	£0.0	£0.0
OoC - Barry Ty Verlon Industrial Estate	£0.0	£0.0	£0.0	£0.0	£0.0	£0.0	£0.0	£0.0
OoC - Barry Briscombe Retail Park	£0.0	£0.0	£0.0	£0.0	£0.0	£0.0	£0.0	£0.0
OoC - Barry Other	£5.8	£5.8	£0.0	£4.3	£0.0	£0.0	£0.6	£0.9
OoC - Penarth	£0.0	£0.0	£0.0	£0.0	£0.0	£0.0	£0.0	£0.0
OoC - Other	£0.1	£0.1	£0.0	£0.0	£0.0	£0.0	£0.1	£0.0
Outside of VoG	£183.6	£23.2	£160.4	£10.2	£44.0	£116.4	£4.7	£8.4
Bridgend	£23.7	£4.1	£19.6	£1.0	£19.6	£0.0	£3.0	£0.0
Caerphilly	£12.4	£0.0	£12.4	£0.0	£0.0	£12.4	£0.0	£0.0
Cardiff	£113.9	£18.3	£95.6	£9.2	£4.9	£90.7	£1.0	£8.2
Culverhouse Cross (North Side - Cardiff)	£0.0	£0.0	£0.0	£0.0	£0.0	£0.0	£0.0	£0.0
Pontyclun / Talbot Green	£14.0	£0.0	£14.0	£0.0	£12.8	£1.2	£0.0	£0.0
Pontypridd	£11.0	£0.0	£11.0	£0.0	£0.0	£11.0	£0.0	£0.0
Outside of VoG - Other	£8.7	£0.9	£7.8	£0.0	£6.7	£1.2	£0.7	£0.2
TOTAL	£217.5	£54.7	£162.7	£26.3	£45.2	£117.5	£11.2	£17.2

Table 15a: Chemist goods Shopping Patterns (%)

Destination	Total	Inner Study Area (Zones 1, 4 and 5) (%)	Outer Study Area (Zones 2 and 3) (%)	Zone 1	Zone 2	Zone 3	Zone 4	Zone 5
Vale of Glamorgan	26.1%	85.3%	3.8%	88.4%	0.0%	5.4%	80.1%	84.6%
In Centre	17.3%	60.1%	1.2%	57.4%	0.0%	1.7%	71.7%	56.0%
Barry Holton Road	5.5%	20.0%	0.0%	40.5%	0.0%	0.0%	2.5%	1.9%
Cowbridge	2.7%	9.9%	0.0%	6.2%	0.0%	0.0%	27.7%	2.7%
Llantwit Major	2.8%	9.2%	0.4%	0.0%	0.0%	0.6%	41.5%	0.0%
Penarth	4.4%	13.8%	0.8%	0.5%	0.0%	1.1%	0.0%	43.2%
Local Centres	2.0%	7.3%	0.0%	10.2%	0.0%	0.0%	0.0%	8.1%
LC Cornerswell Road Penarth	0.1%	0.3%	0.0%	0.0%	0.0%	0.0%	0.0%	1.0%
LC Dinas Powys Village	0.6%	2.2%	0.0%	0.0%	0.0%	0.0%	0.0%	7.1%
LC Fontygary Road Rhoose	1.0%	3.8%	0.0%	8.2%	0.0%	0.0%	0.0%	0.0%
LC Main Street Cadoxton	0.2%	0.7%	0.0%	1.4%	0.0%	0.0%	0.0%	0.0%
LC Park Crescent Barry	0.1%	0.2%	0.0%	0.5%	0.0%	0.0%	0.0%	0.0%
LC The Square St Athan	0.0%	0.0%	0.0%	0.0%	0.0%	0.0%	0.0%	0.0%
Out of Centre	8.8%	25.2%	2.6%	31.0%	0.0%	3.7%	8.4%	28.6%
Culverhouse Cross	3.8%	7.9%	2.2%	6.0%	0.0%	3.1%	0.8%	15.6%
OoC - Barry Waterfront Retail Park	1.8%	6.5%	0.0%	9.3%	0.0%	0.0%	0.0%	6.9%
OoC - Barry Ty Verlon Industrial Estate	0.1%	0.4%	0.0%	0.9%	0.0%	0.0%	0.0%	0.0%
OoC - Barry Briscombe Retail Park	0.0%	0.0%	0.0%	0.0%	0.0%	0.0%	0.0%	0.0%
OoC - Barry Other	2.0%	7.4%	0.0%	11.9%	0.0%	0.0%	5.1%	2.3%
OoC - Penarth	0.0%	0.2%	0.0%	0.0%	0.0%	0.0%	0.0%	0.5%
OoC - Other	1.1%	2.9%	0.4%	2.8%	0.0%	0.6%	2.5%	3.2%
Outside of VoG	73.9%	14.7%	96.2%	11.6%	100.0%	94.6%	19.9%	15.4%
Bridgend	11.8%	4.3%	14.6%	3.7%	49.8%	0.0%	11.7%	0.0%
Caerphilly	2.9%	0.6%	3.7%	0.0%	0.0%	5.3%	2.6%	0.0%
Cardiff	36.7%	8.9%	47.1%	8.0%	5.6%	64.3%	1.7%	15.4%
Culverhouse Cross (North Side - Cardiff)	0.0%	0.0%	0.0%	0.0%	0.0%	0.0%	0.0%	0.0%
Pontyclun / Talbot Green	7.9%	0.2%	10.8%	0.0%	23.7%	5.5%	0.9%	0.0%
Pontypridd	8.1%	0.0%	11.2%	0.0%	0.0%	15.8%	0.0%	0.0%
Outside of VoG - Other	6.6%	0.7%	8.8%	0.0%	21.0%	3.7%	3.1%	0.0%
TOTAL	100.0%	100.0%	100.0%	100.0%	100.0%	100.0%	100.0%	100.0%

Note: Figures may not add up due to rounding

Table 15b: Chemist goods Shopping Expenditure (£m at 2023)

2020 Prices

Destination	Total	Inner Study Area (Zones 1, 4 and 5) (£m)	Outer Study Area (Zones 2 and 3) (%£m)	Zone 1	Zone 2	Zone 3	Zone 4	Zone 5
Vale of Glamorgan	£31.1	£27.8	£3.3	£13.4	£0.0	£3.3	£5.8	£8.6
In Centre	£20.6	£19.6	£1.1	£8.7	£0.0	£1.1	£5.2	£5.7
Barry Holton Road	£6.5	£6.5	£0.0	£6.1	£0.0	£0.0	£0.2	£0.2
Cowbridge	£3.2	£3.2	£0.0	£0.9	£0.0	£0.0	£2.0	£0.3
Llantwit Major	£3.4	£3.0	£0.4	£0.0	£0.0	£0.4	£3.0	£0.0
Penarth	£5.2	£4.5	£0.7	£0.1	£0.0	£0.7	£0.0	£4.4
Local Centres	£2.4	£2.4	£0.0	£1.5	£0.0	£0.0	£0.0	£0.8
LC Cornerswell Road Penarth	£0.1	£0.1	£0.0	£0.0	£0.0	£0.0	£0.0	£0.1
LC Dinas Powys Village	£0.7	£0.7	£0.0	£0.0	£0.0	£0.0	£0.0	£0.7
LC Fontygary Road Rhoose	£1.2	£1.2	£0.0	£1.2	£0.0	£0.0	£0.0	£0.0
LC Main Street Cadoxton	£0.2	£0.2	£0.0	£0.2	£0.0	£0.0	£0.0	£0.0
LC Park Crescent Barry	£0.1	£0.1	£0.0	£0.1	£0.0	£0.0	£0.0	£0.0
LC The Square St Athan	£0.0	£0.0	£0.0	£0.0	£0.0	£0.0	£0.0	£0.0
Out of Centre	£10.5	£8.2	£2.3	£4.7	£0.0	£2.3	£0.6	£2.9
Culverhouse Cross	£4.5	£2.6	£1.9	£0.9	£0.0	£1.9	£0.1	£1.6
OoC - Barry Waterfront Retail Park	£2.1	£2.1	£0.0	£1.4	£0.0	£0.0	£0.0	£0.7
OoC - Barry Ty Verlon Industrial Estate	£0.1	£0.1	£0.0	£0.1	£0.0	£0.0	£0.0	£0.0
OoC - Barry Briscombe Retail Park	£0.0	£0.0	£0.0	£0.0	£0.0	£0.0	£0.0	£0.0
OoC - Barry Other	£2.4	£2.4	£0.0	£1.8	£0.0	£0.0	£0.4	£0.2
OoC - Penarth	£0.1	£0.1	£0.0	£0.0	£0.0	£0.0	£0.0	£0.1
OoC - Other	£1.3	£0.9	£0.4	£0.4	£0.0	£0.4	£0.2	£0.3
Outside of VoG	£87.9	£4.8	£83.2	£1.8	£25.3	£57.8	£1.4	£1.6
Bridgend	£14.0	£1.4	£12.6	£0.6	£12.6	£0.0	£0.8	£0.0
Caerphilly	£3.4	£0.2	£3.2	£0.0	£0.0	£3.2	£0.2	£0.0
Cardiff	£43.6	£2.9	£40.7	£1.2	£1.4	£39.3	£0.1	£1.6
Culverhouse Cross (North Side - Cardiff)	£0.0	£0.0	£0.0	£0.0	£0.0	£0.0	£0.0	£0.0
Pontyclun / Talbot Green	£9.4	£0.1	£9.3	£0.0	£6.0	£3.3	£0.1	£0.0
Pontypridd	£9.7	£0.0	£9.7	£0.0	£0.0	£9.7	£0.0	£0.0
Outside of VoG - Other	£7.8	£0.2	£7.6	£0.0	£5.3	£2.3	£0.2	£0.0
TOTAL	£119.1	£32.6	£86.5	£15.1	£25.3	£61.2	£7.2	£10.2

Table 16a: Recreational goods Shopping Patterns (%)

Destination	Total	Inner Study Area (Zones 1, 4 and 5) (%)	Outer Study Area (Zones 2 and 3) (%)	Zone 1	Zone 2	Zone 3	Zone 4	Zone 5
Vale of Glamorgan	10.9%	35.6%	2.0%	46.6%	3.3%	1.4%	44.5%	8.7%
In Centre	4.0%	12.2%	1.0%	16.0%	3.3%	0.0%	12.4%	5.2%
Barry Holton Road	1.3%	5.0%	0.0%	9.2%	0.0%	0.0%	0.0%	1.7%
Cowbridge	0.6%	2.3%	0.0%	3.4%	0.0%	0.0%	2.6%	0.0%
Llantwit Major	1.3%	2.2%	1.0%	0.0%	3.3%	0.0%	9.8%	0.0%
Penarth	0.6%	2.2%	0.0%	3.4%	0.0%	0.0%	0.0%	1.7%
Local Centres	0.1%	0.5%	0.0%	0.0%	0.0%	0.0%	0.0%	1.7%
LC Cornerswell Road Penarth	0.0%	0.0%	0.0%	0.0%	0.0%	0.0%	0.0%	0.0%
LC Dinas Powys Village	0.1%	0.5%	0.0%	0.0%	0.0%	0.0%	0.0%	1.7%
LC Fontygary Road Rhoose	0.0%	0.0%	0.0%	0.0%	0.0%	0.0%	0.0%	0.0%
LC Main Street Cadoxton	0.0%	0.0%	0.0%	0.0%	0.0%	0.0%	0.0%	0.0%
LC Park Crescent Barry	0.0%	0.0%	0.0%	0.0%	0.0%	0.0%	0.0%	0.0%
LC The Square St Athan	0.0%	0.0%	0.0%	0.0%	0.0%	0.0%	0.0%	0.0%
Out of Centre	7.0%	23.5%	1.0%	30.6%	0.0%	1.4%	32.1%	3.5%
Culverhouse Cross	1.5%	3.0%	1.0%	1.9%	0.0%	1.4%	9.2%	0.0%
OoC - Barry Waterfront Retail Park	2.4%	9.1%	0.0%	12.2%	0.0%	0.0%	9.2%	3.5%
OoC - Barry Ty Verlon Industrial Estate	0.9%	3.4%	0.0%	6.8%	0.0%	0.0%	0.0%	0.0%
OoC - Barry Briscombe Retail Park	0.0%	0.0%	0.0%	0.0%	0.0%	0.0%	0.0%	0.0%
OoC - Barry Other	1.6%	6.0%	0.0%	5.8%	0.0%	0.0%	13.8%	0.0%
OoC - Penarth	0.0%	0.0%	0.0%	0.0%	0.0%	0.0%	0.0%	0.0%
OoC - Other	0.5%	1.9%	0.0%	3.9%	0.0%	0.0%	0.0%	0.0%
Outside of VoG	89.1%	64.4%	98.0%	53.4%	96.7%	98.6%	55.5%	91.3%
Bridgend	2.5%	3.5%	2.2%	3.4%	7.1%	0.0%	7.9%	0.0%
Caerphilly	4.7%	0.0%	6.4%	0.0%	0.0%	9.2%	0.0%	0.0%
Cardiff	61.0%	59.7%	61.5%	50.0%	38.5%	71.6%	42.4%	91.3%
Culverhouse Cross (North Side - Cardiff)	0.0%	0.0%	0.0%	0.0%	0.0%	0.0%	0.0%	0.0%
Pontyclun / Talbot Green	10.6%	0.0%	14.4%	0.0%	35.8%	5.0%	0.0%	0.0%
Pontypridd	5.8%	0.0%	7.9%	0.0%	0.0%	11.4%	0.0%	0.0%
Outside of VoG - Other	4.5%	1.2%	5.7%	0.0%	15.3%	1.4%	5.2%	0.0%
TOTAL	100.0%	100.0%	100.0%	100.0%	100.0%	100.0%	100.1%	100.0%

Note: Figures may not add up due to rounding

Table 16b: Recreational goods Shopping Expenditure (£m at 2023)

2020 Prices

Destination	Total	Inner Study Area (Zones 1, 4 and 5) (£m)		Zone 1	Zone 2	Zone 3	Zone 4	Zone 5
Vale of Glamorgan	£35.8	£31.0	£4.8	£20.1	£2.4	£2.4	£8.8	£2.1
In Centre	£13.0	£10.6	£2.4	£6.9	£2.4	£0.0	£2.4	£1.3
Barry Holton Road	£4.4	£4.4	£0.0	£4.0	£0.0	£0.0	£0.0	£0.4
Cowbridge	£2.0	£2.0	£0.0	£1.5	£0.0	£0.0	£0.5	£0.0
Llantwit Major	£4.4	£1.9	£2.4	£0.0	£2.4	£0.0	£1.9	£0.0
Penarth	£1.9	£1.9	£0.0	£1.5	£0.0	£0.0	£0.0	£0.4
Local Centres	£0.4	£0.4	£0.0	£0.0	£0.0	£0.0	£0.0	£0.4
LC Cornerswell Road Penarth	£0.0	£0.0	£0.0	£0.0	£0.0	£0.0	£0.0	£0.0
LC Dinas Powys Village	£0.4	£0.4	£0.0	£0.0	£0.0	£0.0	£0.0	£0.4
LC Fontygary Road Rhoose	£0.0	£0.0	£0.0	£0.0	£0.0	£0.0	£0.0	£0.0
LC Main Street Cadoxton	£0.0	£0.0	£0.0	£0.0	£0.0	£0.0	£0.0	£0.0
LC Park Crescent Barry	£0.0	£0.0	£0.0	£0.0	£0.0	£0.0	£0.0	£0.0
LC The Square St Athan	£0.0	£0.0	£0.0	£0.0	£0.0	£0.0	£0.0	£0.0
Out of Centre	£22.8	£20.4	£2.4	£13.2	£0.0	£2.4	£6.3	£0.8
Culverhouse Cross	£5.0	£2.6	£2.4	£0.8	£0.0	£2.4	£1.8	£0.0
OoC - Barry Waterfront Retail Park	£7.9	£7.9	£0.0	£5.3	£0.0	£0.0	£1.8	£0.8
OoC - Barry Ty Verlon Industrial Estate	£2.9	£2.9	£0.0	£2.9	£0.0	£0.0	£0.0	£0.0
OoC - Barry Briscombe Retail Park	£0.0	£0.0	£0.0	£0.0	£0.0	£0.0	£0.0	£0.0
OoC - Barry Other	£5.2	£5.2	£0.0	£2.5	£0.0	£0.0	£2.7	£0.0
OoC - Penarth	£0.0	£0.0	£0.0	£0.0	£0.0	£0.0	£0.0	£0.0
OoC - Other	£1.7	£1.7	£0.0	£1.7	£0.0	£0.0	£0.0	£0.0
Outside of VoG	£291.6	£56.0	£235.6	£23.0	£71.2	£164.4	£11.0	£22.0
Bridgend	£8.3	£3.0	£5.2	£1.5	£5.2	£0.0	£1.6	£0.0
Caerphilly	£15.4	£0.0	£15.4	£0.0	£0.0	£15.4	£0.0	£0.0
Cardiff	£199.8	£52.0	£147.8	£21.6	£28.4	£119.5	£8.4	£22.0
Culverhouse Cross (North Side - Cardiff)	£0.0	£0.0	£0.0	£0.0	£0.0	£0.0	£0.0	£0.0
Pontyclun / Talbot Green	£34.6	£0.0	£34.6	£0.0	£26.3	£8.3	£0.0	£0.0
Pontypridd	£18.9	£0.0	£18.9	£0.0	£0.0	£18.9	£0.0	£0.0
Outside of VoG - Other	£14.6	£1.0	£13.6	£0.0	£11.2	£2.4	£1.0	£0.0
TOTAL	£327.4	£87.0	£240.4	£43.1	£73.6	£166.8	£19.8	£24.1

Table 17a: Comparison Goods Shopping Patterns (%)

Destination	Total	Inner Study Area (Zones 1, 4 and 5) (%)	Outer Study Area (Zones 2 and 3) (%)	Zone 1	Zone 2	Zone 3	Zone 4	Zone 5
Vale of Glamorgan	18.5%	50.3%	7.5%	57.1%	4.5%	8.7%	38.9%	47.4%
In Centre	5.6%	19.8%	0.7%	20.5%	1.3%	0.5%	20.0%	18.7%
Barry Holton Road	2.1%	8.3%	0.0%	14.6%	0.0%	0.0%	2.6%	2.2%
Cowbridge	1.0%	3.3%	0.2%	2.5%	0.6%	0.0%	9.5%	0.2%
Llantwit Major	0.7%	1.5%	0.4%	0.0%	0.7%	0.3%	7.0%	0.0%
Penarth	1.7%	6.3%	0.2%	2.9%	0.0%	0.2%	0.7%	15.5%
Local Centres	0.1%	0.5%	0.0%	0.5%	0.0%	0.0%	0.1%	0.8%
LC Cornerswell Road Penarth	0.0%	0.0%	0.0%	0.0%	0.0%	0.0%	0.0%	0.1%
LC Dinas Powys Village	0.1%	0.2%	0.0%	0.0%	0.0%	0.0%	0.0%	0.8%
LC Fontygary Road Rhoose	0.1%	0.2%	0.0%	0.4%	0.0%	0.0%	0.0%	0.0%
LC Main Street Cadoxton	0.0%	0.0%	0.0%	0.1%	0.0%	0.0%	0.0%	0.0%
LC Park Crescent Barry	0.0%	0.0%	0.0%	0.0%	0.0%	0.0%	0.0%	0.0%
LC The Square St Athan	0.0%	0.0%	0.0%	0.0%	0.0%	0.0%	0.1%	0.0%
Out of Centre	12.8%	30.4%	6.8%	36.6%	3.2%	8.2%	19.0%	28.7%
Culverhouse Cross	9.4%	17.6%	6.5%	16.3%	3.1%	7.9%	10.4%	24.8%
OoC - Barry Waterfront Retail Park	0.9%	3.4%	0.0%	5.0%	0.1%	0.0%	1.6%	2.0%
OoC - Barry Ty Verlon Industrial Estate	0.6%	2.3%	0.0%	4.3%	0.0%	0.0%	0.2%	0.5%
OoC - Barry Briscombe Retail Park	0.0%	0.1%	0.0%	0.2%	0.0%	0.0%	0.0%	0.0%
OoC - Barry Other	1.5%	5.9%	0.0%	9.3%	0.0%	0.0%	5.7%	0.6%
OoC - Penarth	0.0%	0.0%	0.0%	0.0%	0.0%	0.0%	0.0%	0.1%
OoC - Other	0.5%	1.1%	0.2%	1.4%	0.0%	0.3%	1.0%	0.6%
Outside of VoG	81.5%	49.7%	92.5%	42.9%	95.5%	91.3%	61.1%	52.6%
Bridgend	11.8%	7.8%	13.1%	3.9%	41.2%	1.8%	26.2%	1.3%
Caerphilly	3.5%	0.2%	4.6%	0.4%	0.4%	6.3%	0.2%	0.0%
Cardiff	44.5%	32.1%	48.8%	28.0%	17.2%	61.5%	23.9%	44.4%
Culverhouse Cross (North Side - Cardiff)	2.1%	3.7%	1.5%	4.4%	0.3%	2.0%	2.9%	3.3%
Pontyclun / Talbot Green	10.3%	3.0%	12.8%	2.7%	23.3%	8.5%	4.6%	2.5%
Pontypridd	4.7%	0.2%	6.2%	0.4%	0.4%	8.5%	0.1%	0.0%
Outside of VoG - Other	4.8%	2.6%	5.5%	3.2%	12.8%	2.6%	3.3%	1.2%
TOTAL	100.0%	100.0%	100.0%	100.0%	100.0%	100.0%	100.0%	100.0%

Note: Figures may not add up due to rounding

Table 17b: Comparison Goods Shopping Expenditure (£m at 2023)

2020 Prices

Destination	Total	Inner Study Area (Zones 1, 4 and 5) (£m)	Outer Study Area (Zones 2 and 3) (%£m)	Zone 1	Zone 2	Zone 3	Zone 4	Zone 5
Vale of Glamorgan	£422.3	£294.5	£127.8	£161.3	£21.9	£105.9	£48.4	£84.9
In Centre	£128.6	£116.2	£12.4	£58.0	£6.2	£6.2	£24.8	£33.5
Barry Holton Road	£48.4	£48.4	£0.0	£41.1	£0.0	£0.0	£3.3	£3.9
Cowbridge	£21.9	£19.1	£2.8	£7.0	£2.8	£0.0	£11.9	£0.3
Llantwit Major	£15.4	£8.7	£6.7	£0.0	£3.4	£3.4	£8.7	£0.0
Penarth	£39.8	£36.9	£2.9	£8.3	£0.0	£2.9	£0.9	£27.8
Local Centres	£3.1	£3.1	£0.0	£1.5	£0.0	£0.0	£0.1	£1.5
LC Cornerswell Road Penarth	£0.1	£0.1	£0.0	£0.0	£0.0	£0.0	£0.0	£0.1
LC Dinas Powys Village	£1.3	£1.3	£0.0	£0.0	£0.0	£0.0	£0.0	£1.3
LC Fontygary Road Rhoose	£1.2	£1.2	£0.0	£1.2	£0.0	£0.0	£0.0	£0.0
LC Main Street Cadoxton	£0.2	£0.2	£0.0	£0.2	£0.0	£0.0	£0.0	£0.0
LC Park Crescent Barry	£0.1	£0.1	£0.0	£0.1	£0.0	£0.0	£0.0	£0.0
LC The Square St Athan	£0.1	£0.1	£0.0	£0.0	£0.0	£0.0	£0.1	£0.0
Out of Centre	£293.7	£178.3	£115.3	£103.3	£15.7	£99.6	£23.6	£51.4
Culverhouse Cross	£214.6	£103.4	£111.2	£46.1	£15.3	£95.8	£12.9	£44.3
OoC - Barry Waterfront Retail Park	£20.1	£19.7	£0.3	£14.1	£0.3	£0.0	£2.0	£3.7
OoC - Barry Ty Verlon Industrial Estate	£13.4	£13.4	£0.0	£12.2	£0.0	£0.0	£0.2	£0.9
OoC - Barry Briscombe Retail Park	£0.4	£0.4	£0.0	£0.4	£0.0	£0.0	£0.0	£0.0
OoC - Barry Other	£34.6	£34.6	£0.0	£26.4	£0.0	£0.0	£7.1	£1.1
OoC - Penarth	£0.2	£0.2	£0.0	£0.0	£0.0	£0.0	£0.0	£0.2
OoC - Other	£10.3	£6.5	£3.8	£4.1	£0.0	£3.8	£1.3	£1.2
Outside of VoG	£1,863.5	£291.4	£1,572.1	£121.3	£466.4	£1,105.7	£75.8	£94.3
Bridgend	£269.1	£45.8	£223.3	£11.1	£201.1	£22.2	£32.5	£2.3
Caerphilly	£80.2	£1.3	£78.8	£1.2	£1.9	£76.9	£0.2	£0.0
Cardiff	£1,017.5	£188.4	£829.2	£79.2	£83.8	£745.3	£29.7	£79.5
Culverhouse Cross (North Side - Cardiff)	£47.1	£21.8	£25.2	£12.4	£1.2	£24.0	£3.6	£5.9
Pontyclun / Talbot Green	£234.5	£17.6	£216.8	£7.5	£113.6	£103.3	£5.7	£4.4
Pontypridd	£106.4	£1.3	£105.2	£1.2	£2.2	£103.0	£0.1	£0.0
Outside of VoG - Other	£108.8	£15.2	£93.6	£8.9	£62.5	£31.1	£4.1	£2.2
TOTAL	£2,285.8	£586.0	£1,699.8	£282.6	£488.2	£1,211.6	£124.2	£179.1

Vale of Glamorgan - Retail and Leisure Needs Assessment

Nexus Planning

2020 Prices

Table 18a: Comparison goods market share derived turnover (based on household survey results)

	% Market Share		2026 Survey Turnover (£m)		2036 Survey Turnover (£m)
Expenditure in the Study Area (£m)		2285.7	2339.0	2689.9	3123.4
Expenditure directed to Vale of Glamorgan Council Area	18.5%	422.3	432.1	496.9	577.0

Notes:
a. Market Share percentage figures are derived from Table 17a. This is then applied to the total comparison goods expenditure available (excluding SFT) as taken from Table 8b

Table 18b: Comparison goods market share derived turnover, and assumed inflow from outside of the Study Area (£m)

	Estimated 'Inflow' from Outside Study Area		2026 Turnover with Inflow (£m)	2031 Turnover	
Expenditure directed to Vale of Glamorgan Council Area	2.0%	430.7	440.8	506.9	588.6

Table 18c: Extant comparison goods commitments

Site Address	Application Reference	Summary of the Proposal	Net* Comparison Floorspace (sqm)	Estimated Sales Density (£ per sq m) at 2022	Estimated Comparison Turnover (£ m) - 2023	Estimated Comparison Turnover (£ m) - 2026	Estimated Comparison Turnover (£ m) 2031	Estimated Comparison Turnover (£ m) 2036
Unit C and Unit D, Valegate Retail Park, Culverhouse Cross	2022/00902/FUL	Amalgamation of vacant Dreams and Mothercare units to form Poundland. 2532 sqm total area of which up to 1,772 sqm is dedicated to comparison goods.	1772	£4,800	8.5	8.8	9.9	11.3
Cardiff Council Area			1772		8.5	8.8	9.9	11.3

Notes:
a. The inflow percentages have been estimated by Nexus. The inflow figures are then applied to the survey turnover as presented in Table 18a

Notes:
a. The list of commitments and the associated net sales areas have been provided by the Council.

b. Sales density is assumed to be £ 4,800 based on Nexus Planning judgement.

c. The turnover for respective years is "grown" using Figure 4b (density growth rate) of Experian Retail Planner Briefing Note 20.

Vale of Glamorgan - Retail and Leisure Needs Assessment

Nexus Planning

2020 Prices

Table 19a: Comparison Goods Capacity AssessmentAssume Equilibrium at Base Year and Constant Market Shares

Assume Equilib	rium at Base Year and Constant Market Shares				
		2023	2026	2031	2036
STEP 1:	Survey Derived (with Inflow) Turnover of all Floorspace (£m):	£430.7	£440.8	£506.9	£588.6
STEP 2:	Total Forcast "Benchmark" Turnover of all Floorspace (£m)	£430.7	£445.9	£500.0	£574.1
STEP 3:	Available Expenditure before commitments (£m)		-£5.1	£6.8	£14.5
STEP 4:	Turnover of all committed floorspace (£m)		£8.8	£9.9	£11.3
STEP 5:	Surplus Expenditure (£m)		-£13.9	-£3.0	£3.2
STEP 6:	MAXIMUM FORECAST CAPACITY FOR NEW COMPARISON FLOORSPACE:				
	(i) Estimated Average Sales Density of New Floorspace (£ per sq m):	£3,500.0	£3,623.2	£4,063.3	£4,664.9
	(ii) MAXIMUM "Net" Floorspace Capacity (sq m):		-3,840	-745	679
	(iii) Assumed Net / Gross Floorspace Ratio:		70%	70%	70%
	(iv) Gross Floorspace Capacity (sq m):		-5,485	-1,064	970
STEP 7:	MINIMUM FORECAST CAPACITY FOR NEW COMPARISON FLOORSPACE:				
	(i) Estimated Average Sales Density of New Floorspace (£ per sq m):	£5,500.0	£5,693.6	£6,385.2	£7,330.6
	(ii) MINIMUM "Net" Floorspace Capacity (sq m):		-2,443	-474	432
	(iii) Assumed Net / Gross Floorspace Ratio:		70%	70%	70%
	(iv) Gross Floorspace Capacity (sq m):		-3,491	-677	617

Notes
STEP 1: Survey Derived (with Inflow) turnovers assume constant market shares over the forecast period, derived from Table 18b.

STEP 2: Assumption is made that comparison retail market is in 'equilibrium' at the base year (i.e. 2023, 'benchmark' turnovers are equivalent to the survey-derived turnover levels, with inflow). Average productivity growth rates from Figure 4b (density growth rate) of Experian Retail Planner Briefing Note 20, are then used to project the available benchmark expenditure.

STEP 3: The forecast residual expenditure capacity (pre commitments) has been derived from Steps 1 and 2.

STEP 4: The turnover of all known commitments has been derived from Table 18c. It is assumed that all commitments would be operational and with mature trading conditions by 2026.

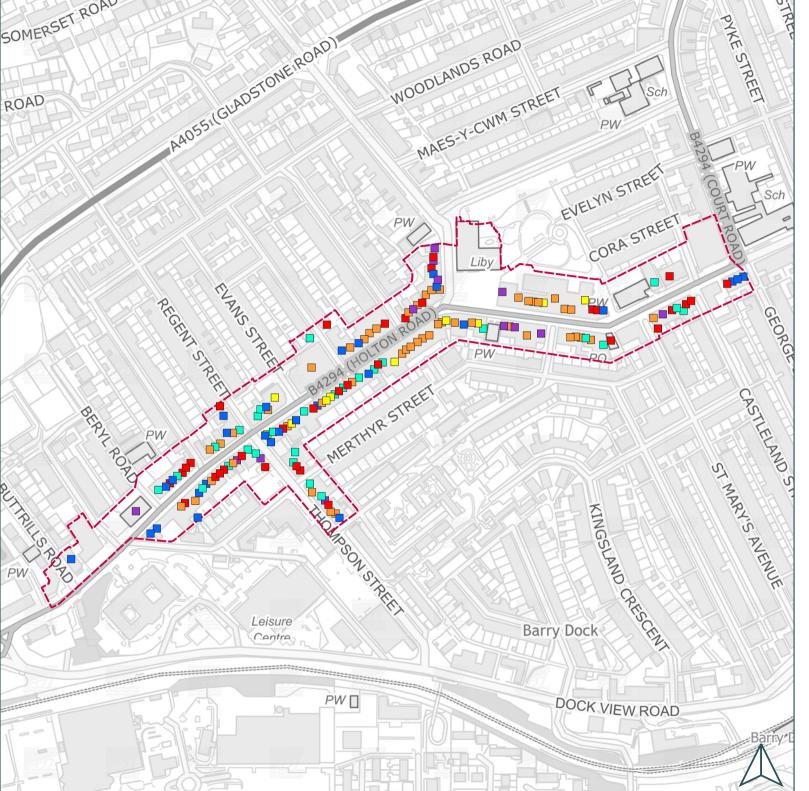
STEP 5: The Surplus Expenditure capacity incorporates the forecast turnover of all commitments (Step 4).

STEP 6: The Surplus Expenditure is converted into a net/gross floorspace capacity, based on Nexus judgement. Average sales density is assumed to be £3,500 per sq.m which Nexus Planning considers to be towards the lower end of what could be achieved. The sales density for respective years is "grown" using Figure 4b (density growth rate) of Experian Retail Planner Briefing Note 20

STEP 7: The Surplus Expenditure is converted into a net/gross floorspace capacity, based on Nexus judgement. Average sales density is assumed to be £5,500 per sq.m which Nexus Planning considers to be towards the higher end of what could be achieved. The sales density for respective years is "grown" using Figure 4b (density growth rate) of Experian Retail Planner Briefing Note 20.

APPENDIX D – CENTRE COMPOSITION

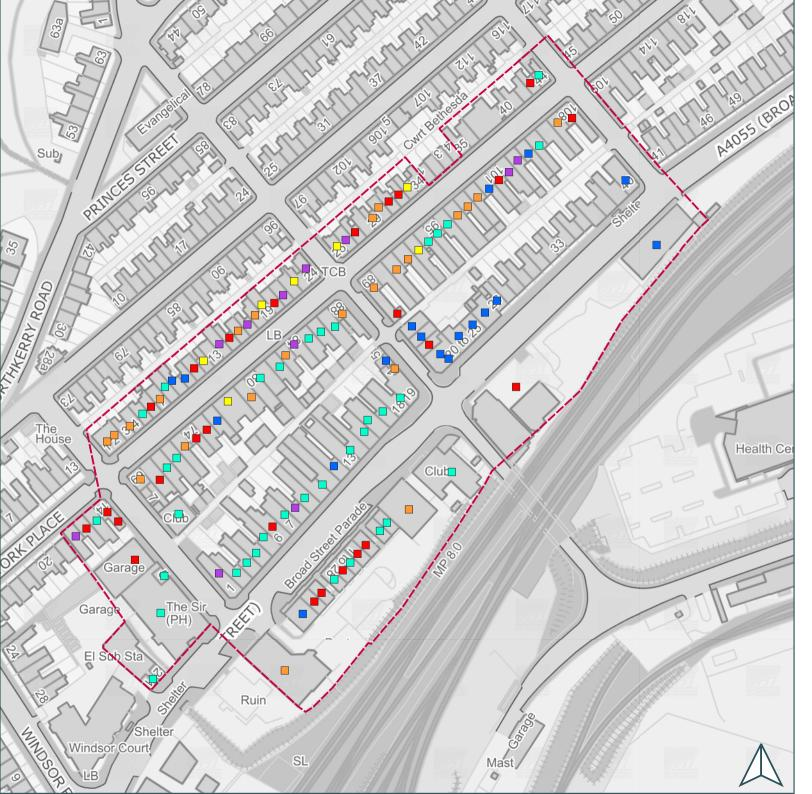
WWW.NEXUSPLANNING.CO.UK





Barry Holton Road Town Centre Composition

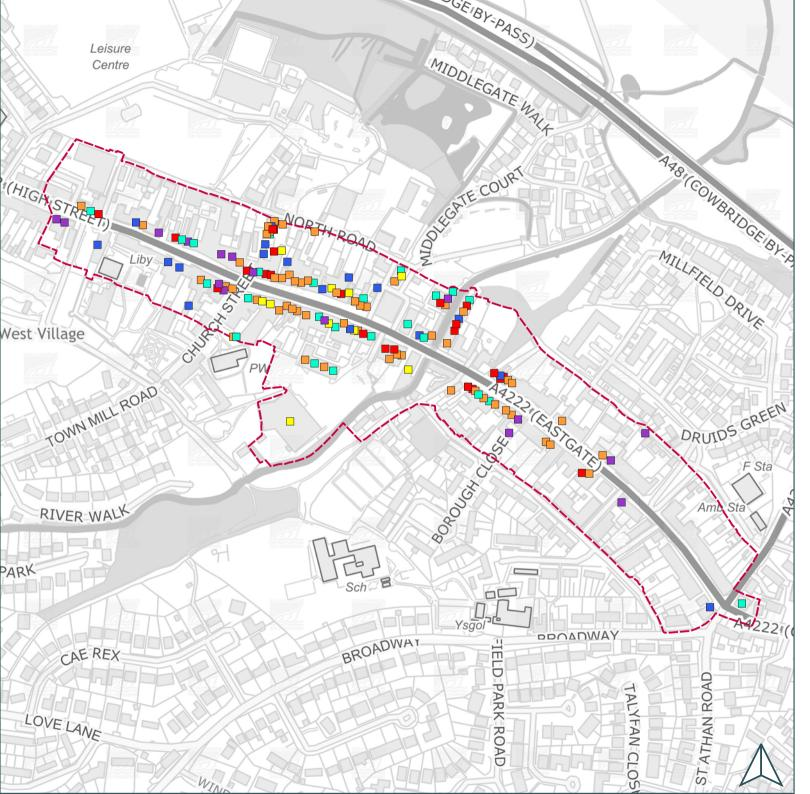
- Comparison
- Convenience
- Retail Service
- Leisure Service
- Financial & BusinessService
- Vacant
- Town Centre
 Boundary





Barry High Street District Centre Composition

- Comparison
- Convenience
- Retail Service
- Leisure Service
- Financial & Business Service
- Vacant
- District Centre
 Boundary





Cowbridge District Centre Composition

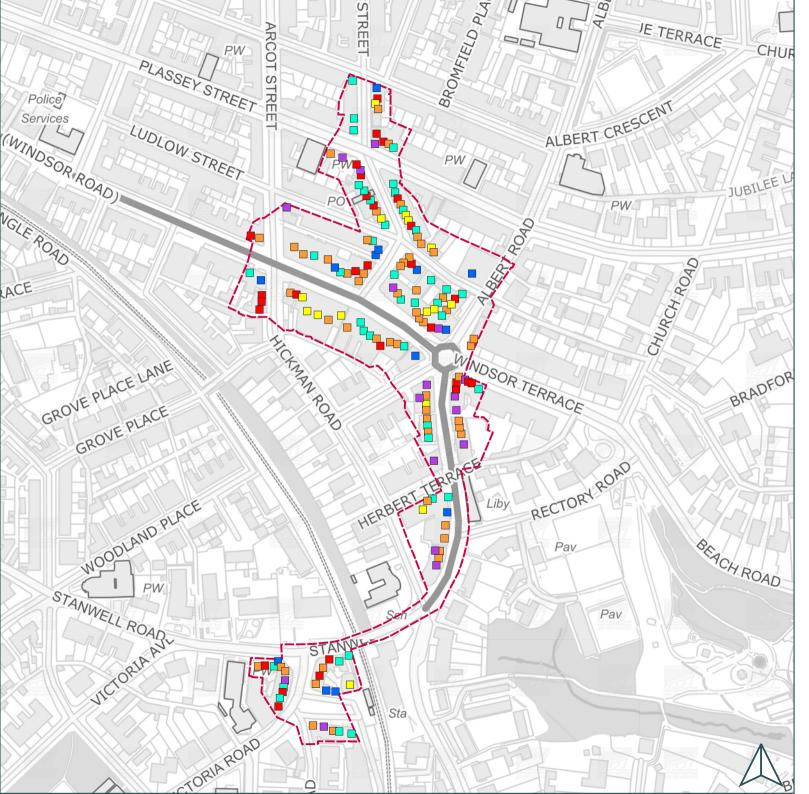
- Comparison
- Convenience
- Retail Service
- Leisure Service
- Financial & Business Service
- Vacant
- District Centre
 Boundary





Llantwit Major District Centre Composition

- Comparison
- Convenience
- Retail Service
- Leisure Service
- Financial & BusinessService
- Vacant
- District Centre
 Boundary



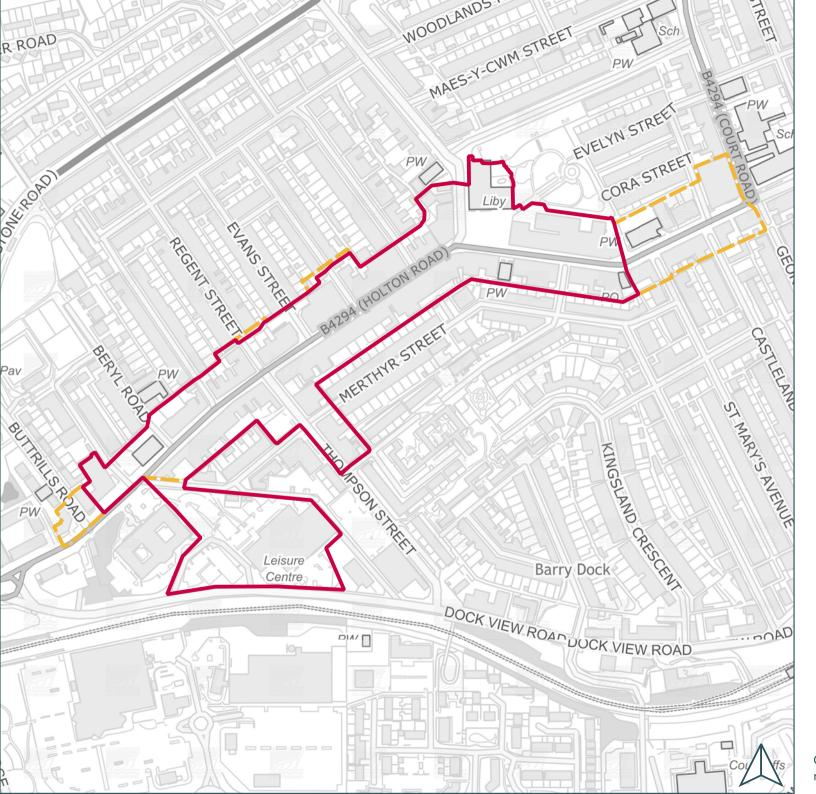


Penarth District Centre Composition

- Comparison
- Convenience
- Retail Service
- Leisure Service
- Financial & BusinessService
- Vacant
- District Centre
 Boundary

APPENDIX E – PROPOSED CENTRE BOUNDARIES

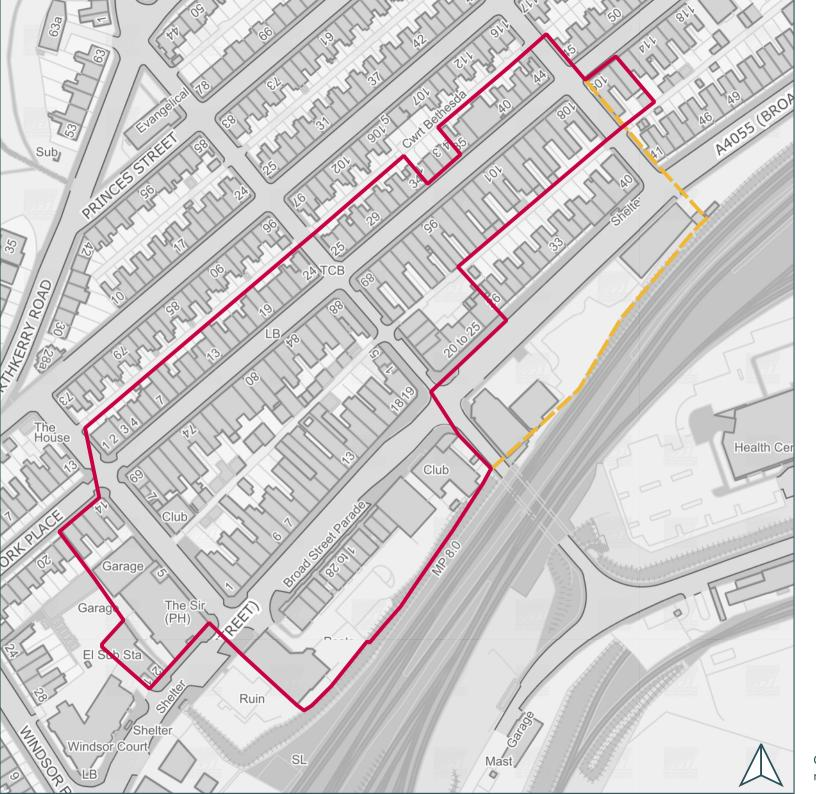
WWW.NEXUSPLANNING.CO.UK 95





Barry Holton Road Town Centre Proposed Centre Boundary

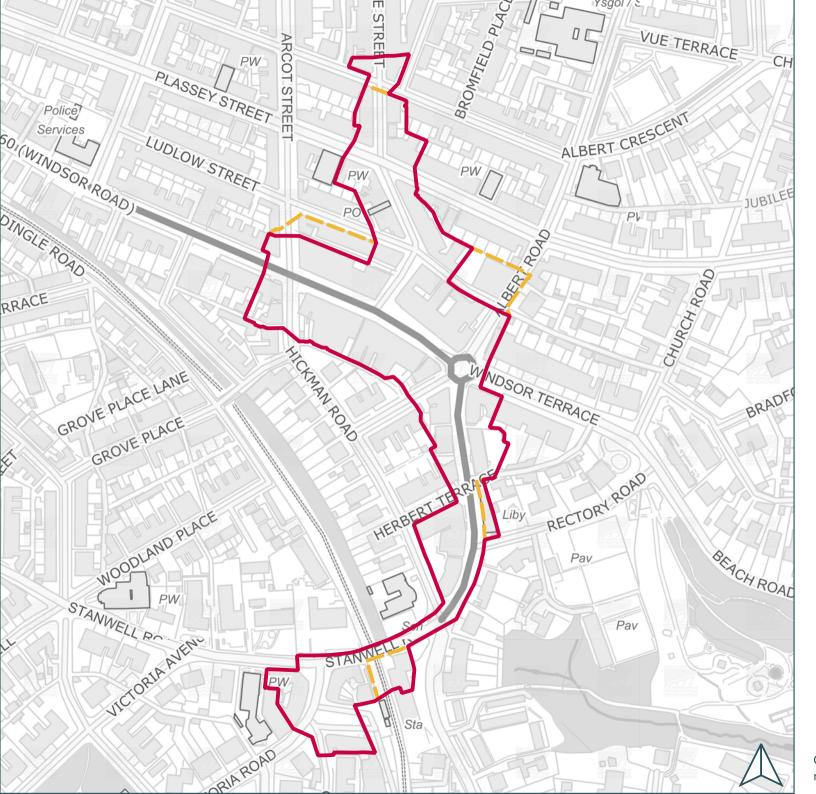
Proposed CentreBoundaryAdopted CentreBoundary





Barry High Street District Centre Proposed Centre Boundary

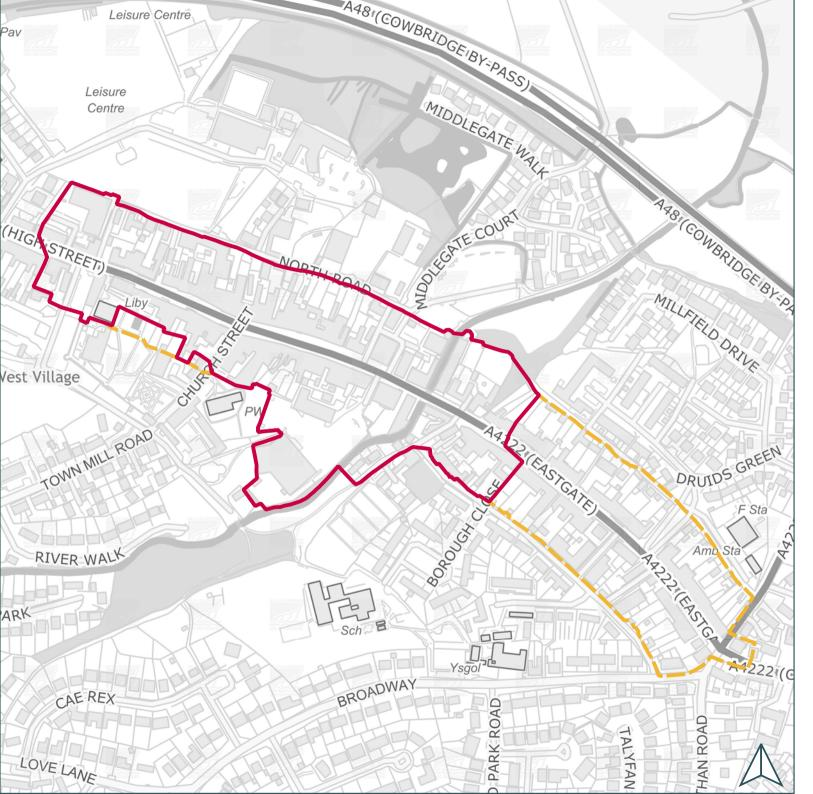
Proposed CentreBoundaryAdopted CentreBoundary





Penarth District Centre Proposed Centre Boundary

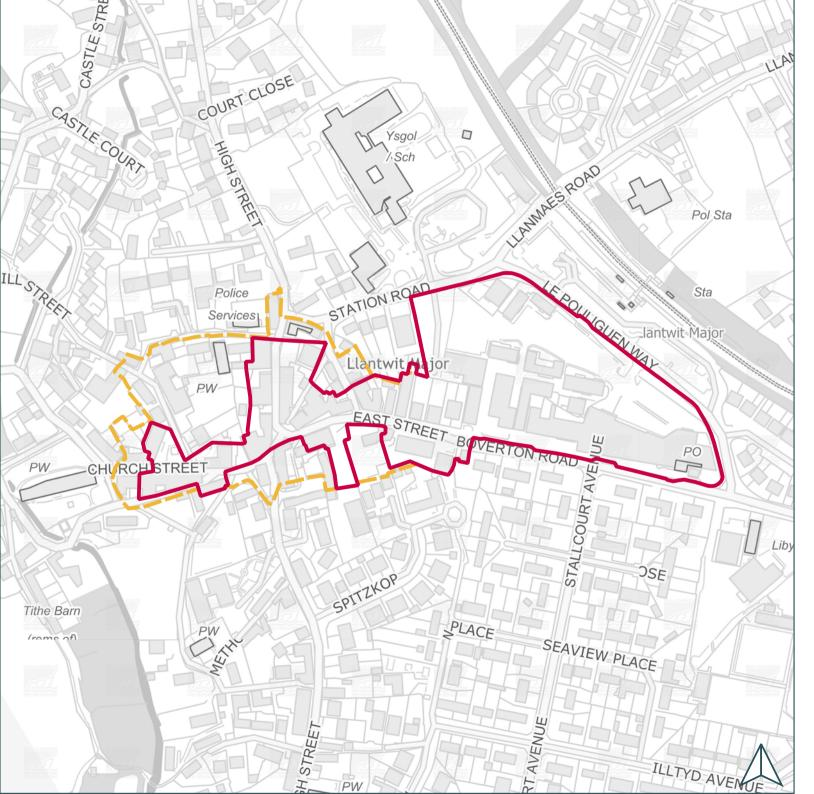
Proposed CentreBoundaryAdopted CentreBoundary





Cowbridge District Centre Proposed Centre Boundary

Proposed CentreBoundaryAdopted CentreBoundary





Llantwit Major District Centre Proposed Centre Boundary

Proposed CentreBoundaryAdopted CentreBoundary



London Holmes House 4 Pear Place SE1 8BT